New USGS Topo GA

Brady Ave NW Atlanta, GA 30318

Inquiry Number: 4357877.34s

July 20, 2015

The EDR Radius Map™ Report with GeoCheck®

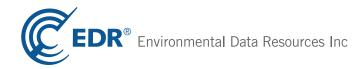


TABLE OF CONTENTS

SECTION	PAGE
Executive Summary.	ES1
Overview Map.	2
Detail Map.	 3
Map Findings Summary	4
Map Findings.	8
Orphan Summary.	
Government Records Searched/Data Currency Tracking	GR-1
GEOCHECK ADDENDUM	
Physical Setting Source Addendum	A-1
Physical Setting Source Summary	A-2
Physical Setting Source Map	A-7
Physical Setting Source Map Findings.	A-8
Physical Setting Source Records Searched	PSGR-1

Thank you for your business. Please contact EDR at 1-800-352-0050 with any questions or comments.

Disclaimer - Copyright and Trademark Notice

This Report contains certain information obtained from a variety of public and other sources reasonably available to Environmental Data Resources, Inc. It cannot be concluded from this Report that coverage information for the target and surrounding properties does not exist from other sources. NO WARRANTY EXPRESSED OR IMPLIED, IS MADE WHATSOEVER IN CONNECTION WITH THIS REPORT. ENVIRONMENTAL DATA RESOURCES, INC. SPECIFICALLY DISCLAIMS THE MAKING OF ANY SUCH WARRANTIES, INCLUDING WITHOUT LIMITATION, MERCHANTABILITY OR FITNESS FOR A PARTICULAR USE OR PURPOSE. ALL RISK IS ASSUMED BY THE USER. IN NO EVENT SHALL ENVIRONMENTAL DATA RESOURCES, INC. BE LIABLE TO ANYONE, WHETHER ARISING OUT OF ERRORS OR OMISSIONS, NEGLIGENCE, ACCIDENT OR ANY OTHER CAUSE, FOR ANY LOSS OF DAMAGE, INCLUDING, WITHOUT LIMITATION, SPECIAL, INCIDENTAL, CONSEQUENTIAL, OR EXEMPLARY DAMAGES. ANY LIABILITY ON THE PART OF ENVIRONMENTAL DATA RESOURCES, INC. IS STRICTLY LIMITED TO A REFUND OF THE AMOUNT PAID FOR THIS REPORT. Purchaser accepts this Report "AS IS". Any analyses, estimates, ratings, environmental risk levels or risk codes provided in this Report are provided for illustrative purposes only, and are not intended to provide, nor should they be interpreted as providing any facts regarding, or prediction or forecast of, any environmental risk for any property. Only a Phase I Environmental Site Assessment performed by an environmental professional can provide information regarding the environmental risk for any property. Additionally, the information provided in this Report is not to be construed as legal advice.

Copyright 2015 by Environmental Data Resources, Inc. All rights reserved. Reproduction in any media or format, in whole or in part, of any report or map of Environmental Data Resources, Inc., or its affiliates, is prohibited without prior written permission.

EDR and its logos (including Sanborn and Sanborn Map) are trademarks of Environmental Data Resources, Inc. or its affiliates. All other trademarks used herein are the property of their respective owners.

A search of available environmental records was conducted by Environmental Data Resources, Inc (EDR). The report was designed to assist parties seeking to meet the search requirements of EPA's Standards and Practices for All Appropriate Inquiries (40 CFR Part 312), the ASTM Standard Practice for Environmental Site Assessments (E 1527-13) or custom requirements developed for the evaluation of environmental risk associated with a parcel of real estate.

TARGET PROPERTY INFORMATION

ADDRESS

BRADY AVE NW ATLANTA, GA 30318

COORDINATES

Latitude (North): 33.7819000 - 33° 46' 54.84" Longitude (West): 84.4134000 - 84° 24' 48.24"

Universal Tranverse Mercator: Zone 16 UTM X (Meters): 739512.3 UTM Y (Meters): 3740787.5

Elevation: 979 ft. above sea level

USGS TOPOGRAPHIC MAP ASSOCIATED WITH TARGET PROPERTY

Target Property Map: 6046932 NORTHWEST ATLANTA, GA

Version Date: 2014

AERIAL PHOTOGRAPHY IN THIS REPORT

Portions of Photo from: 20100811 Source: USDA

MAPPED SITES SUMMARY

Target Property Address: BRADY AVE NW ATLANTA, GA 30318

Click on Map ID to see full detail.

MAP ID	SITE NAME	ADDRESS		ELATIVE LEVATION	DIST (ft. & mi.) DIRECTION
1	U S SERVICE INC	757 10TH NW	EDR US Hist Auto Stat	Lower	118, 0.022, South
2	UNKNOWN	1016 HOWELL MILL RD	GA NON-HSI, LUST, UST, Financial Assurance	Higher	342, 0.065, ENE
3	ADVANCED METAL & WEL	748 TENTH ST NW	UST, Financial Assurance	Higher	498, 0.094, ESE
A4	MARTA BRADY AVENUE G	1040 BRADY AVENUE	RCRA-CESQG, FINDS	Higher	505, 0.096, North
A5	MARTA BRADY FACILITY	1040 BRADY AVE NW	NPDES, LUST, UST, TIER 2, Financial Assurance	Higher	505, 0.096, North
A6	MACTA GARAGE	1040 BRADY AVE NW	EDR US Hist Auto Stat	Higher	505, 0.096, North
A7	DIXIE SERVICE CENTER	1047 BRADY AVE NW	EDR US Hist Auto Stat	Higher	532, 0.101, North
A8		1055 BRADY AVE NW	EDR US Hist Auto Stat	Lower	580, 0.110, NNE
A9	BAVARIAN BODY WORKS	1465B HOWELL MILL RD	RCRA NonGen / NLR	Lower	580, 0.110, NNE
10		1015 HOWELL MILL RD	EDR US Hist Auto Stat	Higher	609, 0.115, ENE
11	STAR IRON & METAL CO	1041 HOWELL MILL RD.	SWRCY	Higher	667, 0.126, NE
B12		1075 BRADY AVE NW	EDR US Hist Auto Stat	Lower	712, 0.135, NNE
C13	PEOPLES SERVICE STAT	980 HOWELL MILL RD	EDR US Hist Auto Stat	Higher	713, 0.135, ESE
C14	GREEN S SERVICE STAT	980 HOWELL MILL RD N	EDR US Hist Auto Stat	Higher	714, 0.135, ESE
B15	ATLANTA SAFETY BRAKE	1077 BRADY AVE NW	EDR US Hist Auto Stat	Lower	727, 0.138, NNE
D16	ATLANTA AUTO REPAIR	887 MARIETTA ST NW	EDR US Hist Auto Stat	Lower	751, 0.142, SW
D17	SAMPLES ED AUTOMATIC	887 MARIETTA NW	EDR US Hist Auto Stat	Lower	751, 0.142, SW
E18	SPEEDWAY AUTO SERVIC	1054 HOWELL MILL RD	EDR US Hist Auto Stat	Lower	753, 0.143, NE
E19	GREATER ATLANTA SIGN	1061 HOWELL MILL RD	RCRA NonGen / NLR, FINDS	Lower	778, 0.147, NE
E20	SMITH S SERVICE STAT	1060 HOWELL MILL RD	EDR US Hist Auto Stat	Lower	787, 0.149, NE
21	RIDDICK BODY SHOP	1050 MARIETTA ST	RCRA NonGen / NLR, FINDS	Lower	925, 0.175, SSE
F22	DUNN LABORATORIES	717 EDGEHILL AVE NW	RCRA NonGen / NLR, FINDS	Higher	992, 0.188, East
23	ALTERMAN FOODS INC	914 HOWELL MILL RD	RCRA NonGen / NLR, FINDS	Higher	1050, 0.199, SE
F24	AUTOMOTIVE SERVICE	695 EDGEHILL AVE NW	EDR US Hist Auto Stat	Higher	1088, 0.206, East
25		1050 MARIETTA ST NW	EDR US Hist Auto Stat	Higher	1172, 0.222, SE
26	MEAD CORP	966 ASHBY ST NW	UST, Financial Assurance	Lower	1188, 0.225, West
27	AL S NORTHSIDE MOTOR	800 MARIETTA ST NW	EDR US Hist Auto Stat	Lower	1256, 0.238, South
G28	SIGNAL DELIVERY SERV	925 ASHBY ST NW	RCRA NonGen / NLR, FINDS	Lower	1263, 0.239, WSW
G29	925 JOSEPH LOWERY BL	925 JOSEPH LOWERY BL	LUST, UST, Financial Assurance	Lower	1263, 0.239, WSW
G30	PURITAN-CHURCHILL CH	916 ASHBY ST NW	RCRA NonGen / NLR, US AIRS	Lower	1282, 0.243, WSW
H31	WEST SIDE IRONWORKS	1085 HOWELL MILL RD.	INST CONTROL, AUL, BROWNFIELDS	Lower	1287, 0.244, NNE
132	MCBRIDE S SERVICE GA	891 HOWELL MILL RD N	EDR US Hist Auto Stat	Higher	1296, 0.245, SE
J33	REISMAN PROPERTIES	10TH STREET AND WATK	GA NON-HSI	Lower	1301, 0.246, East
l34	DANCKAERT WOODWORKIN	887-891 HOWELL MILL	LUST, UST, Financial Assurance	Higher	1305, 0.247, SE
H35	WELCOME YEARS INC.	1115 HOWELL MILL ROA	SHWS	Lower	1346, 0.255, NNE
H36	UPS TRUCK LEASING	1115 HOWELL MILL RD	RCRA NonGen / NLR, FINDS, LUST, UST, VCP,	Lower	1346, 0.255, NNE
J37	SWEEPING CORPORATION	663 10TH STREET N.W.	SWF/LF	Lower	1400, 0.265, East
38	SEITZINGER LLC-FKA S	900 JOSEPH E LOWERY	RCRA-TSDF, CERC-NFRAP, CORRACTS, RCRA NonGen	Lower	1442, 0.273, SW
K39	ANCHOR WAREHOUSE CO	1170 HOWELL MILL RD	CERC-NFRAP, RCRA NonGen / NLR, FINDS	Lower	1480, 0.280, NNE

MAPPED SITES SUMMARY

Target Property Address: BRADY AVE NW ATLANTA, GA 30318

Click on Map ID to see full detail.

MAP ID	SITE NAME	ADDRESS		RELATIVE ELEVATION	DIST (ft. & mi.) DIRECTION
K40	A-ACTION INC/ENTERPR	1170 HOWELL MILL RD	GA NON-HSI, UST, Financial Assurance	Lower	1480, 0.280, NNE
41	643 10TH STREET	643 10TH STREET	LUST	Lower	1523, 0.288, East
42	630 10TH STREET NW A	630 10TH STREET NW A	GA NON-HSI	Lower	1582, 0.300, East
43	973 MARIETTA STREET	973 MARIETTA STREET	GA NON-HSI	Higher	1634, 0.309, SE
L44	CRAFTTIME, INC.	650 ETHEL STREET	GA NON-HSI	Lower	1715, 0.325, NE
L45	VICK WHOLESALE, INC.	673 ETHEL ST	GA NON-HSI	Lower	1729, 0.327, ENE
46	ELALBA ASSOCIATES, L	691 14TH STREET	GA NON-HSI, BROWNFIELDS	Lower	1772, 0.336, NNE
47	637 8TH STREET NW	637 8TH STREET NW	GA NON-HSI	Lower	1777, 0.337, ESE
48	BEST FOR LESS	1001 NORTHSIDE DR	FINDS, LUST	Lower	1828, 0.346, East
49	660 670 14TH STREET	660 670 14TH ST.	BROWNFIELDS	Lower	1883, 0.357, NE
50	650 14TH STREET	650 14TH STREET	UST, BROWNFIELDS, Financial Assurance	Lower	2008, 0.380, NE
51	FORMER GAS STATION	1090 NORTHSIDE DR NW	LUST	Lower	2009, 0.380, ENE
M52	SPACEMAX STORAGE	680 14TH ST. NW	INST CONTROL, BROWNFIELDS	Lower	2032, 0.385, NE
N53	PROPOSED BROADSTONE	935 WEST MARIETTA ST	GA NON-HSI	Higher	2092, 0.396, SE
N54	M STREET CONDOMINIUM	913, 921, 935, 951 W	BROWNFIELDS	Higher	2092, 0.396, SE
N55	935, 945, 953 MARIET	935, 945, 953 MARIET	GA NON-HSI	Higher	2092, 0.396, SE
56	FOSTER STREET SITE	790 HUFF ROAD	GA NON-HSI, BROWNFIELDS	Higher	2134, 0.404, North
M57	SWIFT ADHESIVES & CO	667 14TH ST NW	CERC-NFRAP, RCRA NonGen / NLR	Lower	2145, 0.406, NE
N58	RECYCLING IND OF ATL	950 MARIETTA ST NW	LUST, SPILLS	Higher	2146, 0.406, SE
N59	CENTRAL METALS CO	950 MARIETTA ST NW	RCRA NonGen / NLR, FINDS, GA NON-HSI, UST, SPILLS,	Higher	2146, 0.406, SE
60	BETTER BRANDS OF ATL	755 JEFFERSON ST NW	GA NON-HSI, LUST, UST, BROWNFIELDS, Financial	Lower	2146, 0.406, SSE
61	1112 NORTHSIDE DRIVE	1112 NORTHSIDE DRIVE	GA NON-HSI	Lower	2149, 0.407, NE
62	GREYHOUND LINES INC	830 NW JEFFERSON ST	RCRA-SQG, FINDS, LUST, UST, TIER 2, Financial	Lower	2156, 0.408, SSW
63	CITY OF ATLANTA/WATE	651 14TH STREET NW	LUST, SPILLS	Lower	2247, 0.426, NE
64	LIGHT AND ENERGY MAN	770 ENGLISH AVE.	GA NON-HSI	Lower	2259, 0.428, South
O65	RECYCLING IND OF ATL	913 MARIETTA ST NW	FINDS, LUST	Higher	2275, 0.431, SE
66	GUARDIAN CHEMICAL CO	694 JEFFERSON STREET	CERC-NFRAP, RCRA NonGen / NLR, US AIRS	Lower	2296, 0.435, SSE
O67	DAN WANG PROPERTY	907 MARIETTA STREET,	GA NON-HSI	Higher	2366, 0.448, SE
P68	AUSTRIAN MOTORS LTD	627 FOURTEENTH STREE	LUST, UST, Financial Assurance	Lower	2369, 0.449, NE
P69	AMOCO	608 14TH ST NW	FINDS, LUST	Lower	2466, 0.467, NE
70	GEORGIA STEEL SUPPLY	903 HUFF ROAD, NW	GA NON-HSI	Lower	2857, 0.541, NNW
71	BAKER DELIVERY SERVI	690 PAINES AVE NW	GA NON-HSI, LUST, UST, Financial Assurance	Lower	2945, 0.558, South
72	698 ECHO STREET	698 ECHO STREET	GA NON-HSI	Lower	3009, 0.570, SSE
Q73	LAUBMANN - REED & AS	505 10TH ST., NW, SU	GA NON-HSI	Lower	3070, 0.581, East
Q74	HOWARD WILLIAMS SITE	497 10TH ST	GA NON-HSI	Lower	3142, 0.595, East
R75	SEARS ROEBUCK & CO#	1033 JEFFERSON ST NW	GA NON-HSI, UST, INST CONTROL, BROWNFIELDS, TIE	R Lower	3149, 0.596, SW
R76	METRO TECHNOLOGY CEN	ADJACENT TO 1033 JEF	GA NON-HSI	Lower	3149, 0.596, SW
77	A&D BARREL & DRUM CO	647 DONALD LEE HOLLO	SHWS, INST CONTROL, BROWNFIELDS	Higher	3348, 0.634, SSE
78	878 DONALD LEE HOLLO	878 DOLALD LEE HOLLO	GA NON-HSI	Lower	3385, 0.641, SSW

MAPPED SITES SUMMARY

Target Property Address: BRADY AVE NW ATLANTA, GA 30318

Click on Map ID to see full detail.

MAP		ADDDECC		ELATIVE	DIST (ft. & mi.)
<u>ID</u> 79	SITE NAME NOTTINGHAM CO	ADDRESS 1303 BOYD AVE.	DATABASE ACRONYMS E RCRA-CESQG, FINDS, GA NON-HSI, TIER 2, US AIRS	LEVATION Lower	DIRECTION 3507, 0.664, NNW
80	ATLANTA FISH WAREHOU	602 MEANS STREET	SHWS	Higher	3558, 0.674, SE
81	FORMER SIEMENS E&A S	1299 NORTHSIDE DR DO	FINDS, GA NON-HSI, LUST, UST, BROWNFIELDS,	Lower	3801, 0.720, NNE
S82	PPG INK PRODUCTS	1195 MENLO DRIVE NOR	RCRA NonGen / NLR, FINDS, GA NON-HSI, LUST, UST,	Lower	3857, 0.730, NW
S 83	STANDARD PRESS	1210 MENLO DR	RCRA NonGen / NLR, GA NON-HSI	Lower	3935, 0.745, NW
84	GRINNELL SUPPLY SALE	645 NORTHSIDE DR	GA NON-HSI, LUST, UST, Financial Assurance	Higher	4159, 0.788, SSE
85	MIDTOWN MISSION CHUR	380 14TH STREET	GA NON-HSI	Lower	4505, 0.853, ENE
86	HEMPHILL WATER TREAT	TRABERT ST. @ HOWELL	GA NON-HSI	Lower	4544, 0.861, NNE
87	ENGLISH STREET, BUIL	1385 ENGLISH STREET,	GA NON-HSI	Lower	4659, 0.882, NNW
88	NATIONAL SMELTING AN	451 BISHOP ST.	GA NON-HSI	Lower	4698, 0.890, NE
89	1465 HOWELL MILL ROA	1465 HOWELL MILL ROA	GA NON-HSI	Lower	4824, 0.914, North
T90	ATLANTIC STEEL INDUS	1300 MECASLIN ST.	GA NON-HSI	Lower	4825, 0.914, ENE
T91	ATLANTIC STEEL CO	1365 MECASLIN ST NW	RCRA-TSDF, CERC-NFRAP, CORRACTS, RCRA NonGen	Lower	4825, 0.914, ENE
92	TRI CHEM CORPORATION	1269 MECASLIN STREET	RCRA-TSDF, CERC-NFRAP, CORRACTS, RCRA NonGen	NLRower	4827, 0.914, ENE
93	3043 XIV FOURTEENTH	349 14TH STREET	GA NON-HSI, TIER 2	Lower	4828, 0.914, ENE
94	MCDONALD PROPERTY	590 NORTH AVE NW	GA NON-HSI, UST, Financial Assurance	Lower	4828, 0.914, SSE
95	LEASED VEHICLES CO I	576 NORTHSIDE DR NW	GA NON-HSI, LUST, UST, BROWNFIELDS, Financial	Lower	4841, 0.917, SSE
96	VINTAGE MILL WORKS	670 TRABERT AVE.	GA NON-HSI	Lower	4843, 0.917, North
97	CUSTER MAYO PROPERTY	1275 ELLSWORTH INDUS	GA NON-HSI	Lower	4863, 0.921, NW
U98	I. SCHNEID, INC.	1429 FAIRMOUNT AVE.	GA NON-HSI, BROWNFIELDS	Lower	5153, 0.976, NNW
U99	I. SCHNEID FACILITY	1429 FAIRMONT AVENUE	SHWS	Lower	5153, 0.976, NNW
100	OVERNIGHT TRANSPORTA	1339 ELLSWORTH INDUS	GA NON-HSI, SPILLS	Lower	5158, 0.977, NW

TARGET PROPERTY SEARCH RESULTS

The target property was not listed in any of the databases searched by EDR.

DATABASES WITH NO MAPPED SITES

No mapped sites were found in EDR's search of available ("reasonably ascertainable ") government records either on the target property or within the search radius around the target property for the following databases:

STANDARD ENVIRONMENTAL RECORDS

Federal NPL site list	
NPL	National Priority List
Proposed NPL NPL LIENS	Proposed National Priority List Sites
IVI E EIEIVO	Todarai ouperiana Elene
Federal Delisted NPL site li	ist
Delisted NPL	National Priority List Deletions
Federal CERCLIS list	
CERCLIS.	Comprehensive Environmental Response, Compensation, and Liability Information System
FEDERAL FACILITY	Federal Facility Site Information listing
Federal RCRA generators I	ist
<u> </u>	RCRA - Large Quantity Generators
	RCRA - Small Quantity Generators
Federal institutional contro	ls / engineering controls registries
LUCIS	Land Use Control Information System
Federal ERNS list	
	Foregon Decrease Notification Ocatom
ERNS	_ Emergency Response Notification System
State and tribal leaking sto	rage tank lists
INDIAN LUST	Leaking Underground Storage Tanks on Indian Land
State and tribal registered	storage tank lists
	_ Above Ground Storage Tanks
	Underground Storage Tanks on Indian Land
LEINIY 091	_ Underground Storage Tank Listing

State and tribal voluntary cleanup sites

INDIAN VCP..... Voluntary Cleanup Priority Listing

ADDITIONAL ENVIRONMENTAL RECORDS

Local Brownfield lists

US BROWNFIELDS..... A Listing of Brownfields Sites

Local Lists of Landfill / Solid Waste Disposal Sites

ODI_____ Open Dump Inventory

DEBRIS REGION 9..... Torres Martinez Reservation Illegal Dump Site Locations

HIST LF..... Historical Landfills

INDIAN ODI...... Report on the Status of Open Dumps on Indian Lands

Local Lists of Hazardous waste / Contaminated Sites

US CDL...... Clandestine Drug Labs

DEL SHWS..... Delisted Hazardous Site Inventory Listing

CDL...... Clandestine Drug Labs

US HIST CDL..... National Clandestine Laboratory Register

Local Land Records

LIENS 2..... CERCLA Lien Information

Records of Emergency Release Reports

HMIRS_____ Hazardous Materials Information Reporting System

SPILLS......Spills Information

SPILLS 90..... SPILLS 90 data from FirstSearch

Other Ascertainable Records

CONSENT..... Superfund (CERCLA) Consent Decrees

ROD...... Records Of Decision UMTRA..... Uranium Mill Tailings Sites US MINES..... Mines Master Index File

TRIS...... Toxic Chemical Release Inventory System

TSCA..... Toxic Substances Control Act

FTTS______FIFRA/ TSCA Tracking System - FIFRA (Federal Insecticide, Fungicide, & Rodenticide

Act)/TSCA (Toxic Substances Control Act)

HIST FTTS..... FIFRA/TSCA Tracking System Administrative Case Listing

SSTS..... Section 7 Tracking Systems

ICIS...... Integrated Compliance Information System

FINDS........ Facility Index System/Facility Registry System RAATS....... RCRA Administrative Action Tracking System

RMP...... Risk Management Plans
NPDES...... NPDES Wastewater Permit List

DRYCLEANERS..... Drycleaner Database

AIRS..... Permitted Facility and Emissions Listing

TIER 2...... Tier 2 Data Listing INDIAN RESERV..... Indian Reservations

SCRD DRYCLEANERS...... State Coalition for Remediation of Drycleaners Listing

COAL ASH..... Coal Ash Disposal Site Listing

Financial Assurance Information Listing

LEAD SMELTERS..... Lead Smelter Sites

US AIRS..... Aerometric Information Retrieval System Facility Subsystem

EPA WATCH LIST..... EPA WATCH LIST

US FIN ASSUR..... Financial Assurance Information

COAL ASH EPA..... Coal Combustion Residues Surface Impoundments List

EDR HIGH RISK HISTORICAL RECORDS

EDR Exclusive Records

EDR MGP..... EDR Proprietary Manufactured Gas Plants EDR US Hist Cleaners..... EDR Exclusive Historic Dry Cleaners

EDR RECOVERED GOVERNMENT ARCHIVES

Exclusive Recovered Govt. Archives

SURROUNDING SITES: SEARCH RESULTS

Surrounding sites were identified in the following databases.

Elevations have been determined from the USGS Digital Elevation Model and should be evaluated on a relative (not an absolute) basis. Relative elevation information between sites of close proximity should be field verified. Sites with an elevation equal to or higher than the target property have been differentiated below from sites with an elevation lower than the target property.

Page numbers and map identification numbers refer to the EDR Radius Map report where detailed data on individual sites can be reviewed.

Sites listed in bold italics are in multiple databases.

Unmappable (orphan) sites are not considered in the foregoing analysis.

STANDARD ENVIRONMENTAL RECORDS

Federal CERCLIS NFRAP site List

CERC-NFRAP: Archived sites are sites that have been removed and archived from the inventory of CERCLIS sites. Archived status indicates that, to the best of EPA's knowledge, assessment at a site has been completed and that EPA has determined no further steps will be taken to list this site on the National Priorities List (NPL), unless information indicates this decision was not appropriate or other considerations require a recommendation for listing at a later time. This decision does not necessarily mean that there is no hazard associated with a given site; it only means that, based upon available information, the location is not judged to be a potential NPL site.

A review of the CERC-NFRAP list, as provided by EDR, and dated 10/25/2013 has revealed that there are 4 CERC-NFRAP sites within approximately 0.5 miles of the target property.

Lower Elevation	Address	Direction / Distance	Map ID	Page
SEITZINGER LLC-FKA S	900 JOSEPH E LOWERY	SW 1/4 - 1/2 (0.273 mi.)	38	83
ANCHOR WAREHOUSE CO	1170 HOWELL MILL RD	NNE 1/4 - 1/2 (0.280 mi.)	K39	138
SWIFT ADHESIVES & CO	667 14TH ST NW	NE 1/4 - 1/2 (0.406 mi.)	M57	147
GUARDIAN CHEMICAL CO	694 JEFFERSON STREET	SSE 1/4 - 1/2 (0.435 mi.)	66	187

Federal RCRA CORRACTS facilities list

CORRACTS: CORRACTS is a list of handlers with RCRA Corrective Action Activity. This report shows which nationally-defined corrective action core events have occurred for every handler that has had corrective action activity.

A review of the CORRACTS list, as provided by EDR, and dated 03/10/2015 has revealed that there are 3 CORRACTS sites within approximately 1 mile of the target property.

Lower Elevation	Address	Direction / Distance	Map ID	Page
SEITZINGER LLC-FKA S	900 JOSEPH E LOWERY	SW 1/4 - 1/2 (0.273 mi.)	38	83
ATLANTIC STEEL CO	1365 MECASLIN ST NW	ENE 1/2 - 1 (0.914 mi.)	T91	219
TRI CHEM CORPORATION	1269 MECASLIN STREET	ENE 1/2 - 1 (0.914 mi.)	92	253

Federal RCRA non-CORRACTS TSD facilities list

RCRA-TSDF: RCRAInfo is EPA's comprehensive information system, providing access to data supporting the Resource Conservation and Recovery Act (RCRA) of 1976 and the Hazardous and Solid Waste Amendments (HSWA) of 1984. The database includes selective information on sites which generate, transport, store, treat and/or dispose of hazardous waste as defined by the Resource Conservation and Recovery Act (RCRA). Transporters are individuals or entities that move hazardous waste from the generator offsite to a facility that can recycle, treat, store, or dispose of the waste.

A review of the RCRA-TSDF list, as provided by EDR, and dated 03/10/2015 has revealed that there is 1 RCRA-TSDF site within approximately 0.5 miles of the target property.

Lower Elevation	Address	Direction / Distance	Map ID	Page
SEITZINGER LLC-FKA S	900 JOSEPH E LOWERY	SW 1/4 - 1/2 (0.273 mi.)	38	83

Federal RCRA generators list

RCRA-CESQG: RCRAInfo is EPA's comprehensive information system, providing access to data supporting the Resource Conservation and Recovery Act (RCRA) of 1976 and the Hazardous and Solid Waste Amendments (HSWA) of 1984. The database includes selective information on sites which generate, transport, store, treat and/or dispose of hazardous waste as defined by the Resource Conservation and Recovery Act (RCRA). Conditionally exempt small quantity generators (CESQGs) generate less than 100 kg of hazardous waste, or less than 1 kg of acutely hazardous waste per month.

A review of the RCRA-CESQG list, as provided by EDR, and dated 03/10/2015 has revealed that there is 1 RCRA-CESQG site within approximately 0.25 miles of the target property.

Equal/Higher Elevation	Address	Direction / Distance	Map ID	Page
MARTA BRADY AVENUE G	1040 BRADY AVENUE	N 0 - 1/8 (0.096 mi.)	A4	11

Federal institutional controls / engineering controls registries

US ENG CONTROLS: A listing of sites with engineering controls in place.

A review of the US ENG CONTROLS list, as provided by EDR, and dated 03/16/2015 has revealed that there is 1 US ENG CONTROLS site within approximately 0.5 miles of the target property.

Lower Elevation	Address	Direction / Distance	Map ID	Page
SEITZINGER LLC-FKA S	900 JOSEPH E LOWERY	SW 1/4 - 1/2 (0.273 mi.)	38	83

US INST CONTROL: A listing of sites with institutional controls in place. Institutional controls include administrative measures, such as groundwater use restrictions, construction restrictions, property use restrictions, and post remediation care requirements intended to prevent exposure to contaminants remaining on site. Deed restrictions are generally required as part of the institutional controls.

A review of the US INST CONTROL list, as provided by EDR, and dated 03/16/2015 has revealed that there is 1 US INST CONTROL site within approximately 0.5 miles of the target property.

Lower Elevation	Address	Direction / Distance	Map ID	Page
SEITZINGER LLC-FKA S	900 JOSEPH E LOWERY	SW 1/4 - 1/2 (0.273 mi.)	38	83

State- and tribal - equivalent CERCLIS

SHWS: The State Hazardous Waste Sites records are the states' equivalent to CERCLIS. These sites may or may not already be listed on the federal CERCLIS list. Priority sites planned for cleanup using state funds (state equivalent of Superfund) are identified along with sites where cleanup will be paid for by potentially responsible parties. The data come from the Department of Natural Resources' Hazardous Site Inventory.

A review of the SHWS list, as provided by EDR, and dated 07/01/2014 has revealed that there are 5 SHWS sites within approximately 1 mile of the target property.

Equal/Higher Elevation	Address	Direction / Distance	Map ID	Page
A&D BARREL & DRUM CO	647 DONALD LEE HOLLO	SSE 1/2 - 1 (0.634 mi.)	77	200
Facility Id: 10170				

Equal/Higher Elevation	Address	Direction / Distance	Map ID	Page
ATLANTA FISH WAREHOU Facility Id: 10284	602 MEANS STREET	SE 1/2 - 1 (0.674 mi.)	80	207
Lower Elevation	Address	Direction / Distance	Map ID	Page
WELCOME YEARS INC. Facility Id: 10637	1115 HOWELL MILL ROA	NNE 1/4 - 1/2 (0.255 mi.)	H35	77
SEITZINGER LLC-FKA S Facility Id: 10138	900 JOSEPH E LOWERY	SW 1/4 - 1/2 (0.273 mi.)	38	83
I. SCHNEID FACILITY Facility Id: 10753	1429 FAIRMONT AVENUE	NNW 1/2 - 1 (0.976 mi.)	U99	320

GA NON-HSI: Georgia Non Hazardous Site Inventory Sites.

A review of the GA NON-HSI list, as provided by EDR, and dated 03/31/2015 has revealed that there are 43 GA NON-HSI sites within approximately 1 mile of the target property.

Equal/Higher Elevation	Address	Direction / Distance	Map ID	Page
UNKNOWN	1016 HOWELL MILL RD	ENE 0 - 1/8 (0.065 mi.)	2	8
973 MARIETTA STREET	973 MARIETTA STREET	SE 1/4 - 1/2 (0.309 mi.)	43	142
PROPOSED BROADSTONE	935 WEST MARIETTA ST	SE 1/4 - 1/2 (0.396 mi.)	N53	146
935, 945, 953 MARIET	935, 945, 953 MARIET	SE 1/4 - 1/2 (0.396 mi.)	N55	147
FOSTER STREET SITE	790 HUFF ROAD	N 1/4 - 1/2 (0.404 mi.)	56	147
CENTRAL METALS CO	950 MARIETTA ST NW	SE 1/4 - 1/2 (0.406 mi.)	N59	151
DAN WANG PROPERTY	907 MARIETTA STREET,	SE 1/4 - 1/2 (0.448 mi.)	O67	191
GRINNELL SUPPLY SALE	645 NORTHSIDE DR	SSE 1/2 - 1 (0.788 mi.)	84	216
Lower Elevation	Address	Direction / Distance	Map ID	Page
REISMAN PROPERTIES	10TH STREET AND WATK	E 1/8 - 1/4 (0.246 mi.)	J33	76
A-ACTION INC/ENTERPR	1170 HOWELL MILL RD	NNE 1/4 - 1/2 (0.280 mi.)	K40	140
630 10TH STREET NW A	630 10TH STREET NW A	E 1/4 - 1/2 (0.300 mi.)	42	142
CRAFTTIME, INC.	650 ETHEL STREET	NE 1/4 - 1/2 (0.325 mi.)	L44	142
VICK WHOLESALE, INC.	673 ETHEL ST	ENE 1/4 - 1/2 (0.327 mi.)	L45	143
ELALBA ASSOCIATES, L	691 14TH STREET	NNE 1/4 - 1/2 (0.336 mi.)	46	143
637 8TH STREET NW	637 8TH STREET NW	ESE 1/4 - 1/2 (0.337 mi.)	47	143
BETTER BRANDS OF ATL	755 JEFFERSON ST NW	SSE 1/4 - 1/2 (0.406 mi.)	60	162
1112 NORTHSIDE DRIVE	1112 NORTHSIDE DRIVE	NE 1/4 - 1/2 (0.407 mi.)	61	166
LIGHT AND ENERGY MAN	770 ENGLISH AVE.	S 1/4 - 1/2 (0.428 mi.)	64	186
GEORGIA STEEL SUPPLY	903 HUFF ROAD, NW	NNW 1/2 - 1 (0.541 mi.)	70	193
BAKER DELIVERY SERVI	690 PAINES AVE NW	S 1/2 - 1 (0.558 mi.)	71	193
698 ECHO STREET	698 ECHO STREET	SSE 1/2 - 1 (0.570 mi.)	72	195
LAUBMANN - REED & AS	505 10TH ST., NW, SU	E 1/2 - 1 (0.581 mi.)	Q73	195
HOWARD WILLIAMS SITE	497 10TH ST	E 1/2 - 1 (0.595 mi.)	Q74	195
SEARS ROEBUCK & CO #	1033 JEFFERSON ST NW	SW 1/2 - 1 (0.596 mi.)	R75	195
METRO TECHNOLOGY CEN	ADJACENT TO 1033 JEF	SW 1/2 - 1 (0.596 mi.)	R76	199
878 DONALD LEE HOLLO	878 DOLALD LEE HOLLO	SSW 1/2 - 1 (0.641 mi.)	78	201
NOTTINGHAM CO	1303 BOYD AVE.	NNW 1/2 - 1 (0.664 mi.)	79	201
FORMER SIEMENS E&A S	1299 NORTHSIDE DR DO	NNE 1/2 - 1 (0.720 mi.)	81	208
PPG INK PRODUCTS	1195 MENLO DRIVE NOR	NW 1/2 - 1 (0.730 mi.)	S82	209
STANDARD PRESS	1210 MENLO DR	NW 1/2 - 1 (0.745 mi.)	S83	214
MIDTOWN MISSION CHUR	380 14TH STREET	ENE 1/2 - 1 (0.853 mi.)	85	217
HEMPHILL WATER TREAT	TRABERT ST. @ HOWELL	NNE 1/2 - 1 (0.861 mi.)	86	217

Lower Elevation	Address	Direction / Distance	Map ID	Page
ENGLISH STREET, BUIL	1385 ENGLISH STREET,	NNW 1/2 - 1 (0.882 mi.)	87	218
NATIONAL SMELTING AN	451 BISHOP ST.	NE 1/2 - 1 (0.890 mi.)	88	218
1465 HOWELL MILL ROA	1465 HOWELL MILL ROA	N 1/2 - 1 (0.914 mi.)	89	218
ATLANTIC STEEL INDUS	1300 MECASLIN ST.	ENE 1/2 - 1 (0.914 mi.)	T90	219
3043 XIV FOURTEENTH	349 14TH STREET	ENE 1/2 - 1 (0.914 mi.)	93	266
MCDONALD PROPERTY	590 NORTH AVE NW	SSE 1/2 - 1 (0.914 mi.)	94	315
LEASED VEHICLES CO I	576 NORTHSIDE DR NW	SSE 1/2 - 1 (0.917 mi.)	95	316
VINTAGE MILL WORKS	670 TRABERT AVE.	N 1/2 - 1 (0.917 mi.)	96	319
CUSTER MAYO PROPERTY	1275 ELLSWORTH INDUS	NW 1/2 - 1 (0.921 mi.)	97	319
I. SCHNEID, INC.	1429 FAIRMOUNT AVE.	NNW 1/2 - 1 (0.976 mi.)	U98	319
OVERNIGHT TRANSPORTA	1339 ELLSWORTH INDUS	NW 1/2 - 1 (0.977 mi.)	100	321

State and tribal landfill and/or solid waste disposal site lists

SWF/LF: The Solid Waste Facilities/Landfill Sites records typically contain an inventory of solid waste disposal facilities or landfills in a particular state. The data come from the Department of Natural Resources' Operating Solid Waste Facilities' list.

A review of the SWF/LF list, as provided by EDR, and dated 06/04/2014 has revealed that there is 1 SWF/LF site within approximately 0.5 miles of the target property.

Lower Elevation	Address	Direction / Distance	Map ID	Page
SWEEPING CORPORATION	663 10TH STREET N.W.	E 1/4 - 1/2 (0.265 mi.)	J37	82
Permit Number: PBR-060-025COL				

State and tribal leaking storage tank lists

LUST: The Leaking Underground Storage Tank Incident Reports contain an inventory of reported leaking underground storage tank incidents. The data come from the Department of Natural Resources' Confirmed Release List.

A review of the LUST list, as provided by EDR, and dated 07/02/2014 has revealed that there are 15 LUST sites within approximately 0.5 miles of the target property.

Equal/Higher Elevation	Address	Direction / Distance	Map ID	Page
UNKNOWN Cleanup Status: NFA - No Further Action Facility Id: 09060807	1016 HOWELL MILL RD	ENE 0 - 1/8 (0.065 mi.)	2	8
MARTA BRADY FACILITY Cleanup Status: NFA - Combined Release Cleanup Status: In Remediation - Active S Cleanup Status: NFA - No Further Action Facility Id: 09000481		N 0 - 1/8 (0.096 mi.)	A5	15
DANCKAERT WOODWORKIN Cleanup Status: NFA - No Further Action Facility Id: 10001404	887-891 HOWELL MILL	SE 1/8 - 1/4 (0.247 mi.)	<i>1</i> 34	76
RECYCLING IND OF ATL Cleanup Status: NFA - No Further Action Cleanup Status: NFA - Remediation Facility Id: 00600262	950 MARIETTA ST NW	SE 1/4 - 1/2 (0.406 mi.)	N58	150

Equal/Higher Elevation	Address	Direction / Distance	Map ID	Page
RECYCLING IND OF ATL Cleanup Status: NFA - No Further Action Facility Id: 00601344	913 MARIETTA ST NW	SE 1/4 - 1/2 (0.431 mi.)	O65	186
Lower Elevation	Address	Direction / Distance	Map ID	Page
925 JOSEPH LOWERY BL Cleanup Status: NFA - No Further Action Facility Id: 00600319	925 JOSEPH LOWERY BL	WSW 1/8 - 1/4 (0.239 mi.)	G29	68
UPS TRUCK LEASING Cleanup Status: NFA - No Further Action Facility Id: 00600346	1115 HOWELL MILL RD	NNE 1/4 - 1/2 (0.255 mi.)	Н36	78
643 10TH STREET Cleanup Status: NFA - Clean Closure Facility Id: 10001886	643 10TH STREET	E 1/4 - 1/2 (0.288 mi.)	41	142
BEST FOR LESS Cleanup Status: NFA - Remediation Facility Id: 00601139	1001 NORTHSIDE DR	E 1/4 - 1/2 (0.346 mi.)	48	144
FORMER GAS STATION Cleanup Status: NFA - No Further Action Facility Id: 10002126	1090 NORTHSIDE DR NW	ENE 1/4 - 1/2 (0.380 mi.)	51	145
BETTER BRANDS OF ATL Cleanup Status: NFA - No Further Action Cleanup Status: NFA - Suspected Release Facility Id: 09000631	755 JEFFERSON ST NW	SSE 1/4 - 1/2 (0.406 mi.)	60	162
GREYHOUND LINES INC Cleanup Status: NFA - No Further Action Facility Id: 09000127	830 NW JEFFERSON ST	SSW 1/4 - 1/2 (0.408 mi.)	62	166
CITY OF ATLANTA/WATE Cleanup Status: NFA -Monitoring Only (MN Facility Id: 09000633	651 14TH STREET NW NA)	NE 1/4 - 1/2 (0.426 mi.)	63	185
AUSTRIAN MOTORS LTD Cleanup Status: NFA - No Further Action Facility Id: 09060759	627 FOURTEENTH STREE	NE 1/4 - 1/2 (0.449 mi.)	P68	191
AMOCO Cleanup Status: NFA -Monitoring Only (MN Facility Id: 00601179	608 14TH ST NW NA)	NE 1/4 - 1/2 (0.467 mi.)	P69	192

State and tribal registered storage tank lists

UST: The Underground Storage Tank database contains registered USTs. USTs are regulated under Subtitle I of the Resource Conservation and Recovery Act (RCRA). The data come from the Department of Natural Resources' Underground Storage Tank Database.

A review of the UST list, as provided by EDR, and dated 07/01/2013 has revealed that there are 6 UST sites within approximately 0.25 miles of the target property.

Equal/Higher Elevation	Address	Direction / Distance	Map ID	Page
UNKNOWN Facility Id: 9060807 Status: Removed From Ground Status: Installed Status: Upgrade Repair Not Marked Facility Status: Closed	1016 HOWELL MILL RD	ENE 0 - 1/8 (0.065 mi.)	2	8
ADVANCED METAL & WEL Facility Id: 600657 Status: Installed Status: Removed From Ground Status: Upgrade Repair Not Marked Facility Status: Closed	748 TENTH ST NW	ESE 0 - 1/8 (0.094 mi.)	3	9
MARTA BRADY FACILITY Facility Id: 9000481 Status: Installed Status: Temporarily Out Of Use Status: Removed From Ground Status: Permanently Out Of Use Status: Upgrade Repair Not Marked *Additional key fields are available in the Facility Status: Active	1040 BRADY AVE NW Map Findings section	N 0 - 1/8 (0.096 mi.)	A5	15
DANCKAERT WOODWORKIN Facility Id: 10001404 Status: Installed Date Unknown Status: Removed From Ground Facility Status: Closed	887-891 HOWELL MILL	SE 1/8 - 1/4 (0.247 mi.)	<i>134</i>	76
Lower Elevation	Address	Direction / Distance	Map ID	Page
MEAD CORP Facility Id: 9060046 Status: Removed From Ground Status: Installed Status: Upgrade Repair Not Marked Facility Status: Closed	966 ASHBY ST NW	W 1/8 - 1/4 (0.225 mi.)	26	64
925 JOSEPH LOWERY BL Facility Id: 600319 Status: Installed Status: Removed From Ground Status: Temporarily Out Of Use Facility Status: Closed	925 JOSEPH LOWERY BL	WSW 1/8 - 1/4 (0.239 mi.)	G29	68

State and tribal institutional control / engineering control registries

INST CONTROL: Sites on the Public Record Listing that have institutional controls or limitations on use are sites with Risk Reduction Standards of 3, 4, and 5.

A review of the INST CONTROL list, as provided by EDR, and dated 04/20/2015 has revealed that there

are 2 INST CONTROL sites within approximately 0.5 miles of the target property.

Lower Elevation	Address	Direction / Distance	Map ID	Page
WEST SIDE IRONWORKS	1085 HOWELL MILL RD.	NNE 1/8 - 1/4 (0.244 mi.)	H31	<i>7</i> 5
SPACEMAX STORAGE	680 14TH ST. NW	NE 1/4 - 1/2 (0.385 mi.)	M52	146

AUL: A list of environmental covenants

A review of the AUL list, as provided by EDR, and dated 04/08/2015 has revealed that there is 1 AUL site within approximately 0.5 miles of the target property.

Lower Elevation	Address	Direction / Distance	Map ID	Page
WEST SIDE IRONWORKS	1085 HOWELL MILL RD.	NNE 1/8 - 1/4 (0.244 mi.)	H31	<i>7</i> 5

State and tribal voluntary cleanup sites

VCP: Georgia's Voluntary Remediation Program Act was created to encourage voluntary investigation and remediation of contaminated properties.

A review of the VCP list, as provided by EDR, and dated 04/07/2015 has revealed that there is 1 VCP site within approximately 0.5 miles of the target property.

Lower Elevation	Address	Direction / Distance	Map ID	Page
UPS TRUCK LEASING	1115 HOWELL MILL RD	NNE 1/4 - 1/2 (0.255 mi.)	H36	78

State and tribal Brownfields sites

BROWNFIELDS: The Brownfields Public Record lists properties where response actions under the Georgia Hazardous Site Reuse and Redevelopment Act are planned, ongoing or completed.

A review of the BROWNFIELDS list, as provided by EDR, and dated 04/20/2015 has revealed that there are 9 BROWNFIELDS sites within approximately 0.5 miles of the target property.

Equal/Higher Elevation	Address	Direction / Distance	Map ID	Page
M STREET CONDOMINIUM	913, 921, 935, 951 W	SE 1/4 - 1/2 (0.396 mi.)	N54	146
FOSTER STREET SITE	790 HUFF ROAD	N 1/4 - 1/2 (0.404 mi.)	56	147
CENTRAL METALS CO	950 MARIETTA ST NW	SE 1/4 - 1/2 (0.406 mi.)	N59	151
Lower Elevation	Address	Direction / Distance	Map ID	Page
WEST SIDE IRONWORKS	1085 HOWELL MILL RD.	NNE 1/8 - 1/4 (0.244 mi.)	H31	<i>7</i> 5
ELALBA ASSOCIATES, L	691 14TH STREET	NNE 1/4 - 1/2 (0.336 mi.)	46	143
660 670 14TH STREET	660 670 14TH ST.	NE 1/4 - 1/2 (0.357 mi.)	49	144
650 14TH STREET	650 14TH STREET	NE 1/4 - 1/2 (0.380 mi.)	50	144
SPACEMAX STORAGE	680 14TH ST. NW	NE 1/4 - 1/2 (0.385 mi.)	M52	146
BETTER BRANDS OF ATL	755 JEFFERSON ST NW	SSE 1/4 - 1/2 (0.406 mi.)	60	162

ADDITIONAL ENVIRONMENTAL RECORDS

Local Lists of Landfill / Solid Waste Disposal Sites

SWRCY: A listing of recycling facility locations.

A review of the SWRCY list, as provided by EDR, and dated 04/13/2015 has revealed that there is 1 SWRCY site within approximately 0.5 miles of the target property.

Equal/Higher Elevation	Address	Direction / Distance	Map ID	Page
STAR IRON & METAL CO	1041 HOWELL MILL RD.	NE 1/8 - 1/4 (0.126 mi.)	11	54

Other Ascertainable Records

RCRA NonGen / NLR: RCRAInfo is EPA's comprehensive information system, providing access to data supporting the Resource Conservation and Recovery Act (RCRA) of 1976 and the Hazardous and Solid Waste Amendments (HSWA) of 1984. The database includes selective information on sites which generate, transport, store, treat and/or dispose of hazardous waste as defined by the Resource Conservation and Recovery Act (RCRA). Non-Generators do not presently generate hazardous waste.

A review of the RCRA NonGen / NLR list, as provided by EDR, and dated 03/10/2015 has revealed that there are 7 RCRA NonGen / NLR sites within approximately 0.25 miles of the target property.

Equal/Higher Elevation	Address	Direction / Distance	Map ID	Page	
DUNN LABORATORIES	717 EDGEHILL AVE NW	E 1/8 - 1/4 (0.188 mi.)	F22	60	
ALTERMAN FOODS INC	914 HOWELL MILL RD	SE 1/8 - 1/4 (0.199 mi.)	23	62	
Lower Elevation	Address	Direction / Distance	Map ID	Page	
BAVARIAN BODY WORKS	1465B HOWELL MILL RD	NNE 0 - 1/8 (0.110 mi.)	A9	51	
GREATER ATLANTA SIGN	1061 HOWELL MILL RD	NE 1/8 - 1/4 (0.147 mi.)	E19	56	
RIDDICK BODY SHOP	1050 MARIETTA ST	SSE 1/8 - 1/4 (0.175 mi.)	21	59	
SIGNAL DELIVERY SERV	925 ASHBY ST NW	WSW 1/8 - 1/4 (0.239 mi.)	G28	67	
PURITAN-CHURCHILL CH	916 ASHBY ST NW	WSW 1/8 - 1/4 (0.243 mi.)	G30	72	

EDR HIGH RISK HISTORICAL RECORDS

EDR Exclusive Records

EDR US Hist Auto Stat: EDR has searched selected national collections of business directories and has collected listings of potential gas station/filling station/service station sites that were available to EDR researchers. EDR's review was limited to those categories of sources that might, in EDR's opinion, include gas station/filling station/service station establishments. The categories reviewed included, but were not limited to gas, gas station, gasoline station, filling station, auto, automobile repair, auto service station, service station, etc. This database falls within a category of information EDR classifies as "High Risk Historical Records", or HRHR. EDR's HRHR effort presents unique and sometimes proprietary data about past sites and operations that typically create environmental concerns, but may not show up in current government records searches.

A review of the EDR US Hist Auto Stat list, as provided by EDR, has revealed that there are 17 EDR US

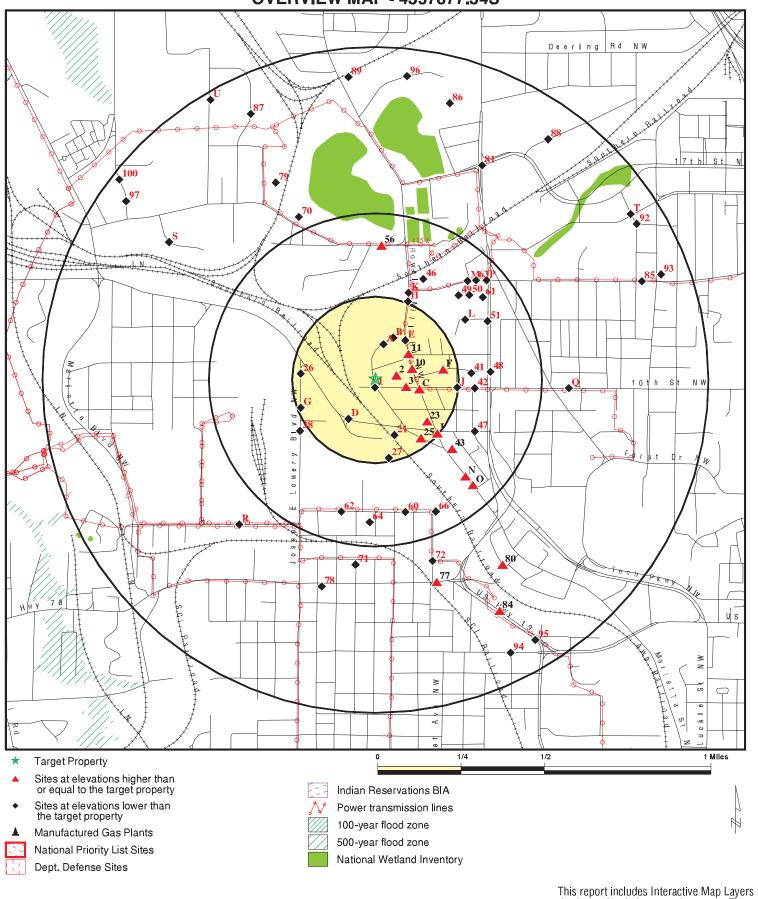
Hist Auto Stat sites within approximately 0.25 miles of the target property.

Equal/Higher Elevation	Address	Direction / Distance	Map ID	Page
MACTA GARAGE	1040 BRADY AVE NW	N 0 - 1/8 (0.096 mi.)	A6	49
DIXIE SERVICE CENTER	1047 BRADY AVE NW	N 0 - 1/8 (0.101 mi.)	A7	50
Not reported	1015 HOWELL MILL RD	ENE 0 - 1/8 (0.115 mi.)	10	53
PEOPLES SERVICE STAT	980 HOWELL MILL RD	ESE 1/8 - 1/4 (0.135 mi.)	C13	54
GREEN S SERVICE STAT	980 HOWELL MILL RD N	ESE 1/8 - 1/4 (0.135 mi.)	C14	55
AUTOMOTIVE SERVICE	695 EDGEHILL AVE NW	E 1/8 - 1/4 (0.206 mi.)	F24	64
Not reported	1050 MARIETTA ST NW	SE 1/8 - 1/4 (0.222 mi.)	25	64
MCBRIDE S SERVICE GA	891 HOWELL MILL RD N	SE 1/8 - 1/4 (0.245 mi.)	132	75
Lower Elevation	Address	Direction / Distance	Map ID	Page
Lower Elevation U S SERVICE INC	Address 757 10TH NW	S 0 - 1/8 (0.022 mi.)	<u>Map I</u> D 1	Page 8
			Map ID 1 A8	
U S SERVICE INC	757 10TH NW	S 0 - 1/8 (0.022 mi.)	1	8
U S SERVICE INC Not reported	757 10TH NW 1055 BRADY AVE NW	S 0 - 1/8 (0.022 mi.) NNE 0 - 1/8 (0.110 mi.)	1 A8	8 50
U S SERVICE INC Not reported Not reported	757 10TH NW 1055 BRADY AVE NW 1075 BRADY AVE NW	S 0 - 1/8 (0.022 mi.) NNE 0 - 1/8 (0.110 mi.) NNE 1/8 - 1/4 (0.135 mi.)	1 A8 B12	8 50 54
U S SERVICE INC Not reported Not reported ATLANTA SAFETY BRAKE	757 10TH NW 1055 BRADY AVE NW 1075 BRADY AVE NW 1077 BRADY AVE NW	S 0 - 1/8 (0.022 mi.) NNE 0 - 1/8 (0.110 mi.) NNE 1/8 - 1/4 (0.135 mi.) NNE 1/8 - 1/4 (0.138 mi.)	1 A8 B12 B15	8 50 54 55
U S SERVICE INC Not reported Not reported ATLANTA SAFETY BRAKE ATLANTA AUTO REPAIR	757 10TH NW 1055 BRADY AVE NW 1075 BRADY AVE NW 1077 BRADY AVE NW 887 MARIETTA ST NW	S 0 - 1/8 (0.022 mi.) NNE 0 - 1/8 (0.110 mi.) NNE 1/8 - 1/4 (0.135 mi.) NNE 1/8 - 1/4 (0.138 mi.) SW 1/8 - 1/4 (0.142 mi.)	1 A8 B12 B15 D16	8 50 54 55 56
U S SERVICE INC Not reported Not reported ATLANTA SAFETY BRAKE ATLANTA AUTO REPAIR SAMPLES ED AUTOMATIC	757 10TH NW 1055 BRADY AVE NW 1075 BRADY AVE NW 1077 BRADY AVE NW 887 MARIETTA ST NW 887 MARIETTA NW	S 0 - 1/8 (0.022 mi.) NNE 0 - 1/8 (0.110 mi.) NNE 1/8 - 1/4 (0.135 mi.) NNE 1/8 - 1/4 (0.138 mi.) SW 1/8 - 1/4 (0.142 mi.) SW 1/8 - 1/4 (0.142 mi.)	1 A8 B12 B15 D16 D17	8 50 54 55 56 56

Due to poor or inadequate address information, the following sites were not mapped. Count: 13 records.

Site Name	Database(s)
1071 HOWELL MILL ROAD	VCP, BROWNFIELDS
	VCP
FORMER RACETRAC GAS STATION	LUST, UST, Financial Assurance
NATIONAL SMELTING AND REFINING	SHWS
WOODALL CREEK SITE	SHWS
BROCK CONSTRUCTION COMPANY INERT L	SWF/LF
	GA NON-HSI
ELLSWORTH INDUSTRIAL DRIVE TRACT	GA NON-HSI
MARIETTA/FOUNDRY STREET PROPERTIES	GA NON-HSI
WHITE PROVISION	GA NON-HSI
CARGILL INCORPORATED	GA NON-HSI
CSX TILFORD YARD	GA NON-HSI
COMMERCIAL PROPERTY	GA NON-HSI

OVERVIEW MAP - 4357877.34S

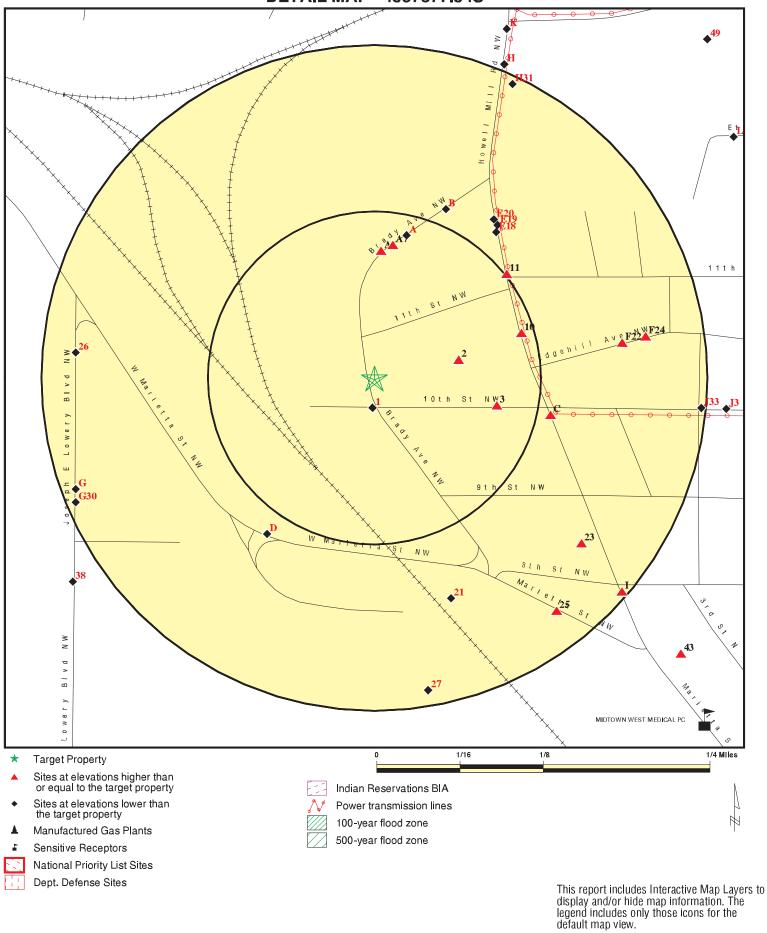


This report includes Interactive Map Layers to display and/or hide map information. The legend includes only those icons for the default map view.

SITE NAME: New USGS Topo GA
ADDRESS: Brady Ave NW
Atlanta GA 30318
LAT/LONG: 33.7819 / 84.4134

CLIENT: EDR Test
CONTACT: Thomas Valentine
INQUIRY #: 4357877.34s
DATE: July 20, 2015 9:00 am

DETAIL MAP - 4357877.34S



SITE NAME: New USGS Topo GA

Brady Ave NW

Atlanta GA 30318

33.7819 / 84.4134

ADDRESS:

LAT/LONG:

CLIENT: EDR Test CONTACT: Thomas Valentine INQUIRY #: 4357877.34s DATE: July 20, 2015 9:01 am

Database	Search Distance (Miles)	Target Property	< 1/8	1/8 - 1/4	1/4 - 1/2	1/2 - 1	> 1	Total Plotted
STANDARD ENVIRONMEN	TAL RECORDS							
Federal NPL site list								
NPL Proposed NPL NPL LIENS	1.000 1.000 TP		0 0 NR	0 0 NR	0 0 NR	0 0 NR	NR NR NR	0 0 0
Federal Delisted NPL sit	te list							
Delisted NPL	1.000		0	0	0	0	NR	0
Federal CERCLIS list								
CERCLIS FEDERAL FACILITY	0.500 0.500		0 0	0 0	0 0	NR NR	NR NR	0 0
Federal CERCLIS NFRA	P site List							
CERC-NFRAP	0.500		0	0	4	NR	NR	4
Federal RCRA CORRAC	TS facilities lis	rt .						
CORRACTS	1.000		0	0	1	2	NR	3
Federal RCRA non-COR	RACTS TSD fa	cilities list						
RCRA-TSDF	0.500		0	0	1	NR	NR	1
Federal RCRA generator	rs list							
RCRA-LQG RCRA-SQG RCRA-CESQG	0.250 0.250 0.250		0 0 1	0 0 0	NR NR NR	NR NR NR	NR NR NR	0 0 1
Federal institutional controls / engineering controls registries								
US ENG CONTROLS US INST CONTROL LUCIS	0.500 0.500 0.500		0 0 0	0 0 0	1 1 0	NR NR NR	NR NR NR	1 1 0
Federal ERNS list								
ERNS	TP		NR	NR	NR	NR	NR	0
State- and tribal - equivalent CERCLIS								
SHWS GA NON-HSI	1.000 1.000		0 1	0 1	2 15	3 26	NR NR	5 43
State and tribal landfill a solid waste disposal site								
SWF/LF	0.500		0	0	1	NR	NR	1
State and tribal leaking	storage tank lis	sts						
LUST INDIAN LUST	0.500 0.500		2 0	2 0	11 0	NR NR	NR NR	15 0
State and tribal registere	ed storage tanl	k lists						
UST	0.250		3	3	NR	NR	NR	6

Database	Search Distance (Miles)	Target Property	< 1/8	1/8 - 1/4	1/4 - 1/2	1/2 - 1	> 1	Total Plotted
AST INDIAN UST FEMA UST	0.250 0.250 0.250		0 0 0	0 0 0	NR NR NR	NR NR NR	NR NR NR	0 0 0
State and tribal institutio control / engineering con								
INST CONTROL AUL	0.500 0.500		0 0	1 1	1 0	NR NR	NR NR	2 1
State and tribal voluntary	/ cleanup sites	s						
VCP INDIAN VCP	0.500 0.500		0 0	0 0	1 0	NR NR	NR NR	1 0
State and tribal Brownfie	lds sites							
BROWNFIELDS	0.500		0	1	8	NR	NR	9
ADDITIONAL ENVIRONMEN	TAL RECORDS							
Local Brownfield lists								
US BROWNFIELDS	0.500		0	0	0	NR	NR	0
Local Lists of Landfill / S Waste Disposal Sites	olid							
ODI DEBRIS REGION 9 SWRCY HIST LF INDIAN ODI	0.500 0.500 0.500 0.500 0.500		0 0 0 0	0 0 1 0	0 0 0 0	NR NR NR NR NR	NR NR NR NR NR	0 0 1 0
Local Lists of Hazardous waste / Contaminated Sites								
US CDL DEL SHWS CDL US HIST CDL	TP 1.000 TP TP		NR 0 NR NR	NR 0 NR NR	NR 0 NR NR	NR 0 NR NR	NR NR NR NR	0 0 0
Local Land Records								
LIENS 2	TP		NR	NR	NR	NR	NR	0
Records of Emergency Release Reports								
HMIRS SPILLS SPILLS 90	TP TP TP		NR NR NR	NR NR NR	NR NR NR	NR NR NR	NR NR NR	0 0 0
Other Ascertainable Rec	Other Ascertainable Records							
RCRA NonGen / NLR DOT OPS DOD FUDS CONSENT	0.250 TP 1.000 1.000 1.000		1 NR 0 0	6 NR 0 0	NR NR 0 0	NR NR 0 0	NR NR NR NR NR	7 0 0 0 0

Database	Search Distance (Miles)	Target Property	< 1/8	1/8 - 1/4	1/4 - 1/2	1/2 - 1	> 1	Total Plotted
ROD UMTRA US MINES TRIS TSCA FTTS HIST FTTS SSTS ICIS PADS MLTS RADINFO FINDS RAATS RMP NPDES DRYCLEANERS AIRS TIER 2 INDIAN RESERV SCRD DRYCLEANERS COAL ASH Financial Assurance LEAD SMELTERS US AIRS EPA WATCH LIST US FIN ASSUR COAL ASH EPA PCB TRANSFORMER	1.000 0.500 0.250 TP TP TP TP TP TP TP TP TP TP TP TP TP	Property	0 0 0 NR	1/8 - 1/4 0 0 0 NR	1/4 - 1/2 0	1/2 - 1 O NR	>	Plotted 0 0 0 0 0 0 0 0 0 0 0 0 0 0 0 0 0 0
COAL ASH DOE 2020 COR ACTION PRP	TP 0.250 TP		NR 0 NR	NR 0 NR	NR NR NR	NR NR NR	NR NR NR	0 0 0
EDR HIGH RISK HISTORICAL RECORDS								
EDR Exclusive Records EDR MGP EDR US Hist Auto Stat	1.000 0.250		0 5 0	0 12	0 NR NR	0 NR NR	NR NR NR	0 17 0
EDR US Hist Cleaners EDR RECOVERED GOVERN	0.250 MENT ARCHIV	'ES	U	0	INK	INK	INK	U
Exclusive Recovered Govt. Archives								
RGA HWS RGA LF RGA LUST	TP TP TP		NR NR NR	NR NR NR	NR NR NR	NR NR NR	NR NR NR	0 0 0
- Totals		0	13	28	47	31	0	119

Search

Distance (Miles)

Target Property

< 1/8 1/8 - 1/4

1/4 - 1/2

1/2 - 1

> 1

Total Plotted

NOTES:

Database

TP = Target Property

NR = Not Requested at this Search Distance

Sites may be listed in more than one database

Direction Distance

Distance EDR ID Number

Elevation Site EDA ID Number

1 U S SERVICE INC EDR US Hist Auto Stat 1009382303
South 757 10TH NW N/A

757 10TH NW ATLANTA, GA

< 1/8 0.022 mi. 118 ft.

Relative: EDR Historical Auto Stations:

Lower Name: U S SERVICE INC

Year: 1965

Actual: Type: AUTOMOBILE REPAIRING

976 ft.

2 UNKNOWN GA NON-HSI U003763356

ENE 1016 HOWELL MILL RD LUST N/A

< 1/8 ATLANTA, GA 30318 UST 0.065 mi. Financial Assurance

342 ft.

Relative: NON HSI:

Higher Latitude: Not reported Longitude: Not reported Actual: Ground Water Pathway Score: 2.44

Actual: Ground Water Pathway Score: 2.44

998 ft. On-Site Pathway Score: 0.00

Report Date: 04/01/2000
Additional Info: Not reported
Contamination: Not reported

LUST:

Facility ID: 09060807

Leak ID: 1

Description: Confirmed Release
Cleanup Status: NFA - No Further Action

Date Received: 12/21/1999
Project Officer: Logan, William E.

Facility:

Facility Id: 9060807
Facility Status: Closed
Facility Type: Industrial
District: PIRT 5
Contact Id: 642

Owner Name: KATERANA CHAN
Owner Address: PO BOX 723966
Owner City: ATLANTA
Owner State: GA

Owner City,St,Zip: ATLANTA, GA 31139 Owner Telephone: 404-255-7400

Tanks:

Owner Zip:

Tank ID:

Status: Upgrade Repair Not Marked

31139

Status Date: Not reported

Tank ID:

Status: Installed
Status Date: Not reported

Tank ID: 1

Status: Removed From Ground

MAP FINDINGS Map ID

Direction Distance

EDR ID Number Elevation Site Database(s) **EPA ID Number**

UNKNOWN (Continued) U003763356

Status Date: 11/01/1998

Tank ID: 1 Product1: Gas Material: Bare Steel 6000 Capacity: Pipe Material: Bare Steel Pipe Type: Not Marked Overfill Protection: Not reported Overfill Installed: Not reported Tank Exempt From Spill: Not reported Date Spill Device Installed: Not reported

Tank ID:

Upgrade Repair Not Marked Status:

Status Date: Not reported

Tank ID: 2

Installed Status: Status Date: Not reported

Tank ID:

Status: Removed From Ground

Status Date: 11/01/1998

Tank ID: 2 Product1: Gas Material: Bare Steel 1000 Capacity: Pipe Material: Bare Steel Pipe Type: Not Marked Overfill Protection: Not reported Overfill Installed: Not reported Tank Exempt From Spill: Not reported Not reported Date Spill Device Installed:

GA Financial Assurance 1:

Region: Facility ID: 9060807 Financial Responsibility: Not Marked

ADVANCED METAL & WELDING CORP U001478407 3 UST

ESE 748 TENTH ST NW **Financial Assurance** N/A

< 1/8 ATLANTA, GA 30318

0.094 mi. 498 ft.

Facility: Relative:

600657 Higher Facility Id: Facility Status: Closed Actual: Facility Type: Commercial 1004 ft. District: PIRT 5 Contact Id: 6987

> ADVANCED METAL & WELDING CORPORATION Owner Name:

748 TENTH ST NW Owner Address:

Owner City: **ATLANTA**

MAP FINDINGS Map ID

Direction Distance

EDR ID Number Elevation Site Database(s) **EPA ID Number**

ADVANCED METAL & WELDING CORP (Continued)

U001478407

Owner State: GΑ 30318 Owner Zip:

Owner City,St,Zip: ATLANTA, GA 30318 Owner Telephone: 404-876-1522

Tanks:

Tank ID:

Status: **Upgrade Repair Not Marked**

Status Date: Not reported

Tank ID:

Status: **Removed From Ground**

08/17/1990 Status Date:

Tank ID:

Status: Installed 03/04/1961 Status Date:

Tank ID: Product1: **Empty** Bare Steel Material: 5000 Capacity: Pipe Material: Unknown Pipe Type: Not Marked Overfill Protection: Not reported Not reported Overfill Installed: Tank Exempt From Spill: Not reported Date Spill Device Installed: Not reported

Tank ID:

Upgrade Repair Not Marked Status:

Status Date: Not reported

Tank ID:

Removed From Ground Status:

Status Date: 08/17/1990

Tank ID:

Status: Installed 03/04/1961 Status Date:

Tank ID: Product1: **Empty** Bare Steel Material: Capacity: 5000 Pipe Material: Unknown Pipe Type: Not Marked Overfill Protection: Not reported Overfill Installed: Not reported Tank Exempt From Spill: Not reported Date Spill Device Installed: Not reported

GA Financial Assurance 1:

Region: Facility ID: 600657 Financial Responsiblity: Not Marked

Direction Distance

Elevation Site Database(s) EPA ID Number

A4 MARTA BRADY AVENUE GARAGE RCRA-CESQG 1000394878
North 1040 BRADY AVENUE FINDS GAD991302399

North 1040 BRADY AVENUE < 1/8 ATLANTA, GA 30318

0.096 mi.

505 ft. Site 1 of 6 in cluster A

Relative: RCRA-CESQG:

Higher Date form received by agency: 11/07/2007

Facility name: MARTA BRADY AVENUE GARAGE

Actual: Facility address: 1040 BRADY AVENUE 982 ft. 1040 BRADY AVENUE ATLANTA, GA 30318

EPA ID: GAD991302399

Mailing address: PIEDMONT RD

ATLANTA, GA 303243330
Contact: TIMOTHY CARVANA

Contact: TIMOTHY CARVANA
Contact address: PIEDMONT RD

ATLANTA, GA 303243330

Contact country: US

Contact telephone: (404) 848-6511 Contact email: Not reported

EPA Region: 04

Land type: Other land type

Classification: Conditionally Exempt Small Quantity Generator

Description: Handler: generates 100 kg or less of hazardous waste per calendar

month, and accumulates 1000 kg or less of hazardous waste at any time; or generates 1 kg or less of acutely hazardous waste per calendar month, and accumulates at any time: 1 kg or less of acutely hazardous waste; or 100 kg or less of any residue or contaminated soil, waste or other debris resulting from the cleanup of a spill, into or on any land or water, of acutely hazardous waste; or generates 100 kg or less of any residue or contaminated soil, waste or other debris resulting from the cleanup of a spill, into or on any land or water, of acutely hazardous waste during any calendar month, and accumulates at any time: 1 kg or less of acutely hazardous waste; or 100 kg or less of any residue or contaminated soil, waste or other debris resulting from

the cleanup of a spill, into or on any land or water, of acutely

hazardous waste

Owner/Operator Summary:

Owner/operator name: MARTA

Owner/operator address: 2424 PIEDMONT RD

ATLANTA, GA 30324

Owner/operator country: US

Owner/operator telephone: (404) 848-5160

Legal status: Other
Owner/Operator Type: Owner
Owner/Op start date: 01/01/1974
Owner/Op end date: Not reported

Owner/operator name: OPERNAME
Owner/operator address: OPERSTREET

OPERCITY, WY 99999

Owner/operator country: Not reported
Owner/operator telephone: (404) 555-1212

Legal status: Private
Owner/Operator Type: Operator
Owner/Op start date: Not reported
Owner/Op end date: Not reported

EDR ID Number

Distance EDR ID Number
Elevation Site EDR ID Number
Database(s) EPA ID Number

MARTA BRADY AVENUE GARAGE (Continued)

1000394878

Owner/operator name: MARTA
Owner/operator address: Not reported
Not reported

Owner/operator country:

Owner/operator telephone:

Legal status:

Owner/Operator Type:

Owner/Op start date:

Owner/Op end date:

US

Not reported

Other

Operator

Oj/01/1974

Not reported

Handler Activities Summary:

U.S. importer of hazardous waste: Nο Mixed waste (haz. and radioactive): No Recycler of hazardous waste: No Transporter of hazardous waste: No Treater, storer or disposer of HW: No Underground injection activity: No On-site burner exemption: No Furnace exemption: No Used oil fuel burner: No Used oil processor: Nο User oil refiner: No Used oil fuel marketer to burner: No Used oil Specification marketer: No Used oil transfer facility: No Used oil transporter: No

Waste code: D001

Waste name: IGNITABLE WASTE

Waste code: D006
Waste name: CADMIUM

Waste code: D008
Waste name: LEAD
Waste code: D018
Waste name: BENZENE

. Waste code: D035

. Waste name: METHYL ETHYL KETONE

. Waste code: D039

. Waste name: TETRACHLOROETHYLENE

Waste code: D040

Waste name: TRICHLORETHYLENE

. Waste code: F003

. Waste name: THE FOLLOWING SPENT NONHALOGENATED SOLVENTS: XYLENE, ACETONE, ETHYL

ACETATE, ETHYL BENZENE, ETHYL ETHER, METHYL ISOBUTYL KETONE, N-BUTYL

ALCOHOL, CYCLOHEXANONE, AND METHANOL; ALL SPENT SOLVENT MIXTURES/BLENDS CONTAINING, BEFORE USE, ONLY THE ABOVE SPENT NONHALOGENATED SOLVENTS; AND ALL SPENT SOLVENT MIXTURES/BLENDS CONTAINING, BEFORE USE, ONE OR MORE OF THE ABOVE NONHALOGENATED SOLVENTS, AND A TOTAL OF TEN PERCENT OR MORE (BY VOLUME) OF ONE OR MORE OF THOSE SOLVENTS LISTED IN F001, F002, F004, AND F005; AND STILL

Direction Distance

Elevation Site Database(s) EPA ID Number

MARTA BRADY AVENUE GARAGE (Continued)

1000394878

EDR ID Number

BOTTOMS FROM THE RECOVERY OF THESE SPENT SOLVENTS AND SPENT SOLVENT MIXTURES.

. Waste code: F005

Waste name: THE FOLLOWING SPENT NONHALOGENATED SOLVENTS: TOLUENE, METHYL ETHYL

KETONE, CARBON DISULFIDE, ISOBUTANOL, PYRIDINE, BENZENE,

2-ETHOXYETHANOL, AND 2-NITROPROPANE; ALL SPENT SOLVENT MIXTURES/BLENDS CONTAINING, BEFORE USE, A TOTAL OF TEN PERCENT OR MORE (BY VOLUME) OF ONE OR MORE OF THE ABOVE NONHALOGENATED SOLVENTS OR THOSE SOLVENTS LISTED IN F001, F002, OR F004; AND STILL BOTTOMS FROM THE RECOVERY OF

THESE SPENT SOLVENTS AND SPENT SOLVENT MIXTURES.

Historical Generators:

Date form received by agency: 07/08/2004

Site name: MARTA BRADY AVENUE GARAGE

Classification: Conditionally Exempt Small Quantity Generator

. Waste code: D039

. Waste name: TETRACHLOROETHYLENE

Date form received by agency: 05/20/1997

Site name: MARTA BRADY AVENUE GARAGE

Classification: Small Quantity Generator

. Waste code: D000
. Waste name: Not Defined

. Waste code: D001

Waste name: IGNITABLE WASTE

Waste code: D008 Waste name: LEAD

. Waste code: D018 . Waste name: BENZENE

Waste code: D039

. Waste name: TETRACHLOROETHYLENE

Waste code: D040

Waste name: TRICHLORETHYLENE

. Waste code: F003

Waste name: THE FOLLOWING SPENT NONHALOGENATED SOLVENTS: XYLENE, ACETONE, ETHYL

ACETATE, ETHYL BENZENE, ETHYL ETHER, METHYL ISOBUTYL KETONE, N-BUTYL

ALCOHOL, CYCLOHEXANONE, AND METHANOL; ALL SPENT SOLVENT
MIXTURES/BLENDS CONTAINING, BEFORE USE, ONLY THE ABOVE SPENT
NONHALOGENATED SOLVENTS; AND ALL SPENT SOLVENT MIXTURES/BLENDS
CONTAINING, BEFORE USE, ONE OR MORE OF THE ABOVE NONHALOGENATED
SOLVENTS, AND A TOTAL OF TEN PERCENT OR MORE (BY VOLUME) OF ONE OR
MORE OF THOSE SOLVENTS LISTED IN F001, F002, F004, AND F005; AND STILL

BOTTOMS FROM THE RECOVERY OF THESE SPENT SOLVENTS AND SPENT SOLVENT MIXTURES.

Waste code: F005

Waste name: THE FOLLOWING SPENT NONHALOGENATED SOLVENTS: TOLUENE, METHYL ETHYL

KETONE, CARBON DISULFIDE, ISOBUTANOL, PYRIDINE, BENZENE,

Direction Distance

Elevation Site Database(s) EPA ID Number

MARTA BRADY AVENUE GARAGE (Continued)

1000394878

EDR ID Number

2-ETHOXYETHANOL, AND 2-NITROPROPANE; ALL SPENT SOLVENT MIXTURES/BLENDS CONTAINING, BEFORE USE, A TOTAL OF TEN PERCENT OR MORE (BY VOLUME) OF ONE OR MORE OF THE ABOVE NONHALOGENATED SOLVENTS OR THOSE SOLVENTS LISTED IN F001, F002, OR F004; AND STILL BOTTOMS FROM THE RECOVERY OF THESE SPENT SOLVENTS AND SPENT SOLVENT MIXTURES.

Facility Has Received Notices of Violations: Regulation violated: Not reported

Area of cital titles

Area of violation: Generators - Records/Reporting

Date violation determined: 02/27/2008
Date achieved compliance: 04/30/2008
Violation lead agency: State

Enforcement action: WRITTEN INFORMAL

Enforcement action date: 03/17/2008
Enf. disposition status: Not reported
Enf. disp. status date: Not reported
Enforcement lead agency: State
Proposed penalty amount: Not reported
Paid penalty amount: Not reported
Paid penalty amount: Not reported

Regulation violated: Not reported

Area of violation: Used Oil - Generators

Date violation determined: 02/27/2008
Date achieved compliance: 04/30/2008
Violation lead agency: State

Enforcement action: WRITTEN INFORMAL

Enforcement action date: 03/17/2008
Enf. disposition status: Not reported
Enf. disp. status date: Not reported
Enforcement lead agency: State
Proposed penalty amount: Not reported

Proposed penalty amount: Not reported Final penalty amount: Not reported Paid penalty amount: Not reported Not reported

Evaluation Action Summary:

Evaluation date: 02/27/2008

Evaluation: COMPLIANCE EVALUATION INSPECTION ON-SITE

Area of violation: Generators - Records/Reporting

Date achieved compliance: 04/30/2008 Evaluation lead agency: State

Evaluation date: 02/27/2008

Evaluation: COMPLIANCE EVALUATION INSPECTION ON-SITE

Area of violation: Used Oil - Generators

Date achieved compliance: 04/30/2008 Evaluation lead agency: State

Evaluation date: 10/02/1985

Evaluation: NON-FINANCIAL RECORD REVIEW

Area of violation: Not reported
Date achieved compliance: Not reported
Evaluation lead agency: State

Evaluation date: 08/27/1985

Evaluation: COMPLIANCE EVALUATION INSPECTION ON-SITE

Direction Distance

Elevation Site Database(s) EPA ID Number

MARTA BRADY AVENUE GARAGE (Continued)

1000394878

EDR ID Number

Area of violation:

Date achieved compliance:

Evaluation lead agency:

Not reported

Not reported

State

FINDS:

Registry ID: 110005707100

Environmental Interest/Information System

GEIMS (Geographic Environmental Information Management System) provides the EPA and Public a single point of access to core data for all facilities and sites regulated or monitored by the EPA and a single system for the reporting of all environmental data.

RCRAInfo is a national information system that supports the Resource Conservation and Recovery Act (RCRA) program through the tracking of events and activities related to facilities that generate, transport, and treat, store, or dispose of hazardous waste. RCRAInfo allows RCRA program staff to track the notification, permit, compliance, and corrective action activities required under RCRA.

A5 MARTA BRADY FACILITY NPDES U003004170
North 1040 BRADY AVE NW LUST N/A
< 1/8 ATLANTA, GA 30318 UST

0.096 mi. TIER 2 505 ft. Site 2 of 6 in cluster A Financial Assurance

Relative: Higher

Actual:

982 ft.

NPDES:

NPDES Id: Not reported
Notice of Intent Num: 03233
Facility Type Desc: Not reported
NOI Type: Notice of Intent

River Basin: Not reported Permit Sub Type: Not reported

LUST:

Facility ID: 09000481

Leak ID:

Description: Confirmed Release
Cleanup Status: NFA - Combined Release

Date Received: 02/06/1990 Project Officer: Adams,Kelly B

Facility ID: 09000481

Leak ID: 1

Description: Suspected Release
Cleanup Status: NFA - Combined Release

Date Received: 01/10/1990
Project Officer: Adams,Kelly B

Facility ID: 09000481

Leak ID: 2

Description: Confirmed Release
Cleanup Status: NFA - Combined Release

Date Received: 08/01/1990 Project Officer: Adams,Kelly B

Direction Distance

Elevation Site Database(s) EPA ID Number

MARTA BRADY FACILITY (Continued)

U003004170

EDR ID Number

Facility ID: 09000481

Leak ID: 2

Description: Suspected Release
Cleanup Status: NFA - Combined Release

Date Received: 07/12/1990 Project Officer: Adams,Kelly B

Facility ID: 09000481

Leak ID: 3

Description: Confirmed Release

Cleanup Status: In Remediation - Active System

Date Received: 11/20/1995
Project Officer: Logan, William E.

Facility ID: 09000481

Leak ID: 4

Description: Confirmed Release
Cleanup Status: NFA - Combined Release

Date Received: 09/05/2000 Project Officer: Adams,Kelly B

Facility ID: 09000481

Leak ID:

Description: Confirmed Release
Cleanup Status: NFA - No Further Action

Date Received: 08/10/2000
Project Officer: Wallace,Ronald J

Facility:

Facility Id: 9000481
Facility Status: Active
Facility Type: City
District: PIRT 5
Contact Id: 668

Owner Name: MARTA SAFETY OFFICE Owner Address: 2424 PIEDMONT RD NE

Owner City: ATLANTA
Owner State: GA
Owner Zip: 30324

Owner City,St,Zip: ATLANTA, GA 30324 Owner Telephone: 404-848-6513

Tanks:

Tank ID:

Status: Temporarily Out Of Use

Status Date: 07/01/1997

Tank ID:

Status: Installed
Status Date: 07/21/1988

Tank ID: 1
Product1: Empty
Material: Fiberglass
Capacity: 20000

Pipe Material: Fiberglass Reinforced Plastic

Pipe Type: Pressure

MAP FINDINGS Map ID

Direction Distance

EDR ID Number Elevation Site Database(s) **EPA ID Number**

MARTA BRADY FACILITY (Continued)

U003004170

Overfill Protection: Not reported 12/01/1998 Overfill Installed: Tank Exempt From Spill: Not reported Date Spill Device Installed: 01/01/1994

Tank ID: 10 Status: Installed Status Date: Not reported

Tank ID: 10

Removed From Ground Status:

05/25/2000 Status Date:

Tank ID: Used Oil Product1:

Material: Marked Unknown

Capacity: 300 Pipe Material: Unknown Pipe Type: Not Marked Overfill Protection: Yes

Overfill Installed: Not reported Tank Exempt From Spill: Yes

Date Spill Device Installed: Not reported

Tank ID:

Status: Removed From Ground

Status Date: 01/16/1993

Tank ID: 11 Installed Status: Status Date: 07/25/1974

Tank ID: Used Oil Product1: Bare Steel Material: 400 Capacity:

Pipe Material: Galvanized Steel Pipe Type: **Gravity Fed** Overfill Protection: Yes Overfill Installed: Not reported Tank Exempt From Spill: Yes Date Spill Device Installed: Not reported

Tank ID:

Status: **Removed From Ground**

Status Date: 01/12/1993

Tank ID: 12 Installed Status: Status Date: 07/25/1974

Tank ID: Used Oil Product1: Material: Bare Steel Capacity: 300

Pipe Material: Galvanized Steel Pipe Type: Gravity Fed

Direction Distance

Elevation Site Database(s) EPA ID Number

MARTA BRADY FACILITY (Continued)

Overfill Protection: Yes

Overfill Installed: Not reported

Tank Exempt From Spill: Yes

Date Spill Device Installed: Not reported

Tank ID:

Status: Temporarily Out Of Use

Status Date: 07/01/1997

 Tank ID:
 13

 Status:
 Installed

 Status Date:
 01/19/1993

Tank ID: 13
Product1: Empty
Material: Double Walled

Capacity: 1000

Pipe Material: Fiberglass Reinforced Plastic

Pipe Type: Gravity Fed
Overfill Protection: Yes
Overfill Installed: 01/19/1993
Tank Exempt From Spill: Yes
Date Spill Device Installed: 01/13/1993

Tank ID: 14

Status: Temporarily Out Of Use

Status Date: 07/01/1997

 Tank ID:
 14

 Status:
 Installed

 Status Date:
 01/19/1993

Tank ID: 14
Product1: Empty
Material: Double Walled

Capacity: 2500

Pipe Material: Fiberglass Reinforced Plastic

Pipe Type: Gravity Fed
Overfill Protection: Yes
Overfill Installed: 01/19/1993
Tank Exempt From Spill: Yes
Date Spill Device Installed: 01/19/1993

Tank ID: 15

Status: Temporarily Out Of Use

Status Date: 07/01/1997

 Tank ID:
 15

 Status:
 Installed

 Status Date:
 01/12/1993

Tank ID: 15
Product1: Empty
Material: Double Walled

Capacity: 1000

Pipe Material: Fiberglass Reinforced Plastic

Pipe Type: Gravity Fed

EDR ID Number

U003004170

Direction Distance

Elevation Site Database(s) EPA ID Number

MARTA BRADY FACILITY (Continued)

Overfill Protection: Yes
Overfill Installed: 01/12/1993
Tank Exempt From Spill: Yes
Date Spill Device Installed: 01/19/1993

Tank ID: 2

Status: Temporarily Out Of Use

Status Date: 07/01/1997

Tank ID: 2

Status: Installed Status Date: 07/21/1988

Tank ID: 2
Product1: Empty
Material: Fiberglass
Capacity: 20000

Pipe Material: Fiberglass Reinforced Plastic Pipe Type: Suction: Valve At The Tank

Overfill Protection: Not reported
Overfill Installed: 12/01/1998
Tank Exempt From Spill: Not reported
Date Spill Device Installed: 12/01/1994

Tank ID:

Status: Temporarily Out Of Use

Status Date: 07/01/1997

Tank ID: 3

Status: Installed
Status Date: 07/21/1988

Tank ID: 3
Product1: Empty
Material: Fiberglass
Capacity: 20000

Pipe Material: Fiberglass Reinforced Plastic

Pipe Type: Pressure
Overfill Protection: Not reported
Overfill Installed: 12/01/1998
Tank Exempt From Spill: Not reported
Date Spill Device Installed: 01/01/1994

Tank ID:

Status: Temporarily Out Of Use

Status Date: 07/01/1997

Tank ID:

Status: Installed
Status Date: 07/21/1988

Tank ID: 4
Product1: Empty
Material: Fiberglass
Capacity: 20000

Pipe Material: Fiberglass Reinforced Plastic

Pipe Type: Pressure

EDR ID Number

U003004170

Direction Distance

EDR ID Number Elevation Site Database(s) **EPA ID Number**

MARTA BRADY FACILITY (Continued)

U003004170

Overfill Protection: Not reported Overfill Installed: 12/01/1998 Tank Exempt From Spill: Not reported Date Spill Device Installed: 01/01/1994

Tank ID:

Temporarily Out Of Use Status:

07/01/1997 Status Date:

Tank ID: 5 Installed Status: 07/21/1988 Status Date:

Tank ID: Product1: Other Material: Fiberglass Capacity: 6000

Fiberglass Reinforced Plastic Pipe Material:

Pipe Type: Pressure Overfill Protection: Not reported Overfill Installed: 12/01/1998 Tank Exempt From Spill: Not reported Date Spill Device Installed: 01/01/1994

Tank ID:

Status: **Temporarily Out Of Use**

Status Date: 07/01/1997

Tank ID: 6 Installed Status: Status Date: 07/21/1988

Tank ID: Product1: Other Fiberglass Material: 2000 Capacity:

Pipe Material: Fiberglass Reinforced Plastic

Pipe Type: Pressure Overfill Protection: Not reported 12/01/1998 Overfill Installed: Tank Exempt From Spill: Not reported Date Spill Device Installed: 01/01/1994

Tank ID:

Status: **Permanently Out Of Use**

Status Date: 01/27/2000

Tank ID:

Installed Status: Status Date: 07/21/1988

Tank ID: Other Product1: Material: Fiberglass Capacity: 4000

Pipe Material: Fiberglass Reinforced Plastic Pipe Type: Suction: No Valve At The Tank

Direction Distance

EDR ID Number Elevation Site Database(s) **EPA ID Number**

MARTA BRADY FACILITY (Continued)

U003004170

Overfill Protection: Not reported 12/01/1998 Overfill Installed: Tank Exempt From Spill: Not reported Date Spill Device Installed: 01/01/1994

Tank ID: Status: Installed Status Date: Not reported

Tank ID:

Upgrade Repair Not Marked Status:

Status Date: Not reported

Tank ID:

Removed From Ground Status:

06/01/2000 Status Date:

Tank ID: 8

Used Oil Product1:

Marked Unknown Material:

Capacity: 550 Pipe Material: Unknown Pipe Type: Not Marked Overfill Protection: Yes Overfill Installed: Not reported Tank Exempt From Spill: Yes

Date Spill Device Installed: Not reported

Tank ID:

Currently In Use Status: Status Date: 07/22/1987

Tank ID: Status: Installed 07/22/1987 Status Date:

Tank ID: Product1: Diesel Fiberglass Material: 15000 Capacity:

Fiberglass Reinforced Plastic Pipe Material:

Pipe Type: Pressure Overfill Protection: Not reported Overfill Installed: 12/01/1998 Tank Exempt From Spill: Not reported Date Spill Device Installed: 01/01/1984

GA TIER 2:

2012 Reporting Year: Facility ID: 4039576 Facility Country: Not reported

Company Name: Metropolitan Atlanta Rapid Transit Authority

Date Submitted: Not reported Not reported Filing Type: SIC Code: Not reported NAICS Code: Not reported

Direction Distance Elevation

Site Database(s) EPA ID Number

MARTA BRADY FACILITY (Continued)

U003004170

EDR ID Number

Dun&Bradstreet Code: Not reported Not reported Chemicals Same as Last Year: Data Tier 2 Signed: 02/28/2013 Dikes/Saveguard Measures: Not reported Facility Department: Not reported Facility Date Modified: 02/28/2013 State Fees Total: Not reported Mailing Address: Not reported Mailing City, St, Zip: Not reported Mailing Country: Not reported Latitude: 33.78421 Longitude: -84.41379 Lat/Long Location Desc: Not reported Lat/Long Method: Not reported Number Employees on Site: Not reported Site Coordinate Abbrvtns Sbmttd: Not reported Fire District: Not reported Notes: Not reported Validity: Not reported Contact 1: Jeffrey Kowalski Contact Type 1: **Emergency Contact** Contact Email 1: jkowalski@itsmarta.com

Contact 1 Telephone1: 404/848-3400
Contact 1 Telephone2: 404/848-6513
Contact 1 Phone3: Not reported
Contact Name 2: Jeffrey Kowalski
Contact Type 2: Owner / Operator
Contact Email 2: jkowalski@itsmarta.com

Contact 2 Telephone1: 404/848-3400 Contact 2 Telephone2: 404/848-6513 Contact Name 3: Not reported Contact Type 3: Not reported Contact Email 3: Not reported Contact 3 Telephone1: Not reported Contact 3 Telephone2: Not reported Not reported Contact 3 Telephone3: Not reported Contact Name 4: Contact Type 4: Not reported Contact Email 4: Not reported Contact 4 Telephone1: Not reported Contact 4 Telephone2: Not reported Not reported Contact 3 Telephone3: Contact Name 5: Not reported Contact Type 5: Not reported Contact Email 5: Not reported Contact 5 Telephone1: Not reported Contact 5 Telephone2: Not reported Contact 5 Telephone3: Not reported

Inventory:

Facility Id: 4039576 Year: 2012 Chemical Inventory ID: Not reported Acute Health Risks: True 11632.0 Average Daily Amount: Average Daily Amount Code: Not reported CB Record ID: Not reported Chemical Same as Last Year: Not reported

Direction Distance

EDR ID Number Elevation Site Database(s) **EPA ID Number**

MARTA BRADY FACILITY (Continued)

U003004170

Chronic Health Risk: True 64742547 CAS Number: EHS Substance: Not reported Last Modified: Not reported Days on Site: Not reported

Chemical Name: Automatic Transmission Fluid

Fire Hazard: True Gas: False Liquid: True Max Daily Amount: 13357.0 Max Daily Amount Code: Not reported Max Amount in Largest Container: Not reported Mixture Form: True Sudden Release of Pressure Hazard: False Pure Form: False Reactive Hazard: False Solid: False

Facility Name: MARTA Brady Mobility Bus Maintenance

Contact Info: Jeffrey Kowalski **Emergency Contact** Contact Type: jkowalski@itsmarta.com EMail: Phone1: 404/848-3400

Phone2: 404/848-6513 Phone3: Not reported Phone4: Not reported Phone5: Not reported Hazardous 1 least hazardous/4 most hazardous: 0 Flammable 1 least flammable/4 most flammable: 1 0 Reactive 1 least reactive/4 very reactive: Any characteristic over/above HF and R category:

Inventory:

Facility Id: 4039576 Year: 2012 Chemical Inventory ID: Not reported Acute Health Risks: True 11632.0 Average Daily Amount: Average Daily Amount Code: Not reported CB Record ID: Not reported Not reported Chemical Same as Last Year: Chronic Health Risk: True 64742547 CAS Number: EHS Substance: Not reported Last Modified: Not reported Days on Site: Not reported

Chemical Name: Automatic Transmission Fluid

Fire Hazard: True Gas: False Liquid: True Max Daily Amount: 13357.0 Max Daily Amount Code: Not reported Max Amount in Largest Container: Not reported Mixture Form: True Sudden Release of Pressure Hazard: False Pure Form: False

Reactive Hazard: False Solid:

Facility Name: MARTA Brady Mobility Bus Maintenance

Direction Distance

Elevation Site Database(s) EPA ID Number

Jeffrey Kowalski

MARTA BRADY FACILITY (Continued)

Contact Info:

U003004170

EDR ID Number

Emergency Contact Contact Type: jkowalski@itsmarta.com EMail: Phone1: 404/848-3400 Phone2: 404/848-6513 Phone3: Not reported Phone4: Not reported Phone5: Not reported Hazardous 1 least hazardous/4 most hazardous: 0 Flammable 1 least flammable/4 most flammable: 1 0 Reactive 1 least reactive/4 very reactive:

Inventory:

Facility Id: 4039576 Year: 2012 Chemical Inventory ID: Not reported Acute Health Risks: True Average Daily Amount: 11632.0 Average Daily Amount Code: Not reported CB Record ID: Not reported Chemical Same as Last Year: Not reported Chronic Health Risk: True CAS Number: 64742547 EHS Substance: Not reported Last Modified: Not reported Days on Site: Not reported

Any characteristic over/above HF and R category:

Chemical Name: Automatic Transmission Fluid

Fire Hazard: True Gas: False True Liquid: Max Daily Amount: 13357.0 Max Daily Amount Code: Not reported Max Amount in Largest Container: Not reported Mixture Form: True Sudden Release of Pressure Hazard: False Pure Form: False

Pure Form: False
Reactive Hazard: False
Solid: False

Facility Name: MARTA Brady Mobility Bus Maintenance

Contact Info: Jeffrey Kowalski
Contact Type: Emergency Contact
EMail: jkowalski@itsmarta.com

Phone1: 404/848-3400 Phone2: 404/848-6513 Phone3: Not reported Phone4: Not reported Phone5: Not reported Hazardous 1 least hazardous/4 most hazardous: 0 Flammable 1 least flammable/4 most flammable: 1 Reactive 1 least reactive/4 very reactive: 0 Any characteristic over/above HF and R category:

Inventory:

Facility Id: 4039576
Year: 2012
Chemical Inventory ID: Not reported
Acute Health Risks: True

Direction Distance Elevation

Site Database(s) **EPA ID Number**

MARTA BRADY FACILITY (Continued)

U003004170

EDR ID Number

Average Daily Amount: 11632.0 Average Daily Amount Code: Not reported CB Record ID: Not reported Chemical Same as Last Year: Not reported Chronic Health Risk: True 64742547 CAS Number: EHS Substance: Not reported Last Modified: Not reported Days on Site: Not reported

Chemical Name: Automatic Transmission Fluid

Fire Hazard: True False Gas: Liquid: True Max Daily Amount: 13357.0 Max Daily Amount Code: Not reported Max Amount in Largest Container: Not reported Mixture Form: True Sudden Release of Pressure Hazard: False Pure Form: False Reactive Hazard: False Solid: False

Facility Name: MARTA Brady Mobility Bus Maintenance

404/848-3400

Contact Info: Jeffrev Kowalski Contact Type: **Emergency Contact** jkowalski@itsmarta.com EMail: Phone1:

Phone2: 404/848-6513 Phone3: Not reported Phone4: Not reported Not reported Phone5: Hazardous 1 least hazardous/4 most hazardous: 0 Flammable 1 least flammable/4 most flammable: 1 Reactive 1 least reactive/4 very reactive: 0 Any characteristic over/above HF and R category:

Inventory:

Days on Site:

4039576 Facility Id: Year: 2012 Chemical Inventory ID: Not reported Acute Health Risks: True Average Daily Amount: 11632.0 Average Daily Amount Code: Not reported CB Record ID: Not reported Chemical Same as Last Year: Not reported Chronic Health Risk: True CAS Number: 64742547 EHS Substance: Not reported Last Modified: Not reported

Chemical Name: Automatic Transmission Fluid

Not reported

Fire Hazard: True Gas: False Liquid: True Max Daily Amount: 13357.0 Max Daily Amount Code: Not reported Max Amount in Largest Container: Not reported Mixture Form: True Sudden Release of Pressure Hazard: False

Distance Elevation

tion Site Database(s) EPA ID Number

MARTA BRADY FACILITY (Continued)

U003004170

EDR ID Number

Pure Form: False
Reactive Hazard: False
Solid: False

Facility Name: MARTA Brady Mobility Bus Maintenance

Contact Info: Jeffrey Kowalski
Contact Type: Emergency Contact
EMail: jkowalski@itsmarta.com

Phone1: 404/848-3400 Phone2: 404/848-6513 Phone3: Not reported Phone4: Not reported Not reported Phone5: Hazardous 1 least hazardous/4 most hazardous: 0 Flammable 1 least flammable/4 most flammable: 1 Reactive 1 least reactive/4 very reactive: 0 Any characteristic over/above HF and R category:

Reporting Year: 2011 Facility ID: 2919564 Facility Country: Not reported Company Name: Not reported Date Submitted: Not reported Filing Type: Not reported SIC Code: Not reported NAICS Code: Not reported Dun&Bradstreet Code: Not reported Chemicals Same as Last Year: Not reported Data Tier 2 Signed: 02/14/2012 Dikes/Saveguard Measures: Not reported Not reported Facility Department: Facility Date Modified: 02/14/2012 State Fees Total: Not reported Mailing Address: Not reported Mailing City, St, Zip: Not reported Mailing Country: Not reported Latitude: 33.78421 -84.41379 Longitude: Lat/Long Location Desc: Not reported Lat/Long Method: Not reported Number Employees on Site: Not reported Site Coordinate Abbrvtns Sbmttd: Not reported Fire District: Not reported Notes: Not reported Validity: Not reported Contact 1: Not reported Contact Type 1: Not reported Contact Email 1: Not reported Contact 1 Telephone1: Not reported Contact 1 Telephone2: Not reported Contact 1 Phone3: Not reported Contact Name 2: Not reported Contact Type 2: Not reported Contact Email 2: Not reported Contact 2 Telephone1: Not reported Contact 2 Telephone2: Not reported Not reported Contact Name 3: Contact Type 3: Not reported

Direction Distance Elevation

Site Database(s) EPA ID Number

MARTA BRADY FACILITY (Continued)

U003004170

EDR ID Number

Contact Email 3: Not reported Contact 3 Telephone1: Not reported Contact 3 Telephone2: Not reported Contact 3 Telephone3: Not reported Contact Name 4: Not reported Contact Type 4: Not reported Contact Email 4: Not reported Contact 4 Telephone1: Not reported Contact 4 Telephone2: Not reported Contact 3 Telephone3: Not reported Not reported Contact Name 5: Contact Type 5: Not reported Contact Email 5: Not reported Contact 5 Telephone1: Not reported Contact 5 Telephone2: Not reported Contact 5 Telephone3: Not reported

Inventory:

Facility Id: 2919564 Year: 2011 Chemical Inventory ID: Not reported Acute Health Risks: False Average Daily Amount: 157063.0 Average Daily Amount Code: Not reported CB Record ID: Not reported Chemical Same as Last Year: Not reported Chronic Health Risk: True 68476346 CAS Number: EHS Substance: Not reported Last Modified: Not reported Not reported Days on Site: Chemical Name: Diesel Fuel Fire Hazard: True Gas: False Liquid: True 209417.0 Max Daily Amount: Max Daily Amount Code: Not reported Max Amount in Largest Container: Not reported Mixture Form: False Sudden Release of Pressure Hazard: False Pure Form: True Reactive Hazard: False Solid: False Facility Name: Not reported Contact Info: Not reported Contact Type: Not reported EMail: Not reported Phone1: Not reported Not reported Phone2: Not reported Phone3:

Hazardous 1 least hazardous/4 most hazardous:

Flammable 1 least flammable/4 most flammable:

Reactive 1 least reactive/4 very reactive:

Any characteristic over/above H F and R category:

Not reported

Not reported

Not reported

Not reported

Not reported

Inventory:

Phone4:

Phone5:

Direction Distance Elevation

Site Database(s) EPA ID Number

MARTA BRADY FACILITY (Continued)

U003004170

EDR ID Number

Facility Id: 2919564 Year: 2011 Not reported Chemical Inventory ID: Acute Health Risks: False Average Daily Amount: 157063.0 Average Daily Amount Code: Not reported CB Record ID: Not reported Chemical Same as Last Year: Not reported Chronic Health Risk: True CAS Number: 68476346 Not reported EHS Substance: Not reported Last Modified: Days on Site: Not reported Chemical Name: Diesel Fuel Fire Hazard: True Gas: False Liauid: True Max Daily Amount: 209417.0 Max Daily Amount Code: Not reported Max Amount in Largest Container: Not reported Mixture Form: False Sudden Release of Pressure Hazard: False Pure Form: True Reactive Hazard: False Solid: False Facility Name: Not reported Contact Info: Not reported Contact Type: Not reported Not reported EMail: Phone1: Not reported Phone2: Not reported Phone3: Not reported Phone4: Not reported

Hazardous 1 least hazardous/4 most hazardous:

Flammable 1 least flammable/4 most flammable:

Reactive 1 least reactive/4 very reactive:

Any characteristic over/above H F and R category:

Not reported

Not reported

Not reported

Not reported

Inventory:

Phone5:

2919564 Facility Id: Year: 2011 Chemical Inventory ID: Not reported Acute Health Risks: False Average Daily Amount: 157063.0 Average Daily Amount Code: Not reported CB Record ID: Not reported Chemical Same as Last Year: Not reported Chronic Health Risk: True 68476346 CAS Number: EHS Substance: Not reported Last Modified: Not reported Days on Site: Not reported Chemical Name: Diesel Fuel Fire Hazard: True Gas: False Liquid: True 209417.0 Max Daily Amount:

MAP FINDINGS Map ID Direction

Distance Elevation

Site Database(s) **EPA ID Number**

MARTA BRADY FACILITY (Continued)

U003004170

EDR ID Number

Max Daily Amount Code: Not reported Max Amount in Largest Container: Not reported Mixture Form: False Sudden Release of Pressure Hazard: False Pure Form: True Reactive Hazard: False Solid: False Facility Name: Not reported Contact Info: Not reported Contact Type: Not reported EMail: Not reported Not reported Phone1: Phone2: Not reported Phone3: Not reported Phone4: Not reported Phone5: Not reported Hazardous 1 least hazardous/4 most hazardous:

Not reported Flammable 1 least flammable/4 most flammable: Not reported Reactive 1 least reactive/4 very reactive: Not reported Any characteristic over/above HF and R category: Not reported

2919564

Inventory:

Facility Id: Year: 2011 Chemical Inventory ID: Not reported Acute Health Risks: False Average Daily Amount: 157063.0 Average Daily Amount Code: Not reported CB Record ID: Not reported Not reported Chemical Same as Last Year: Chronic Health Risk: True CAS Number: 68476346 EHS Substance: Not reported Last Modified: Not reported Days on Site: Not reported Chemical Name: Diesel Fuel Fire Hazard: True Gas: False Liquid: True 209417.0 Max Daily Amount: Not reported Max Daily Amount Code: Not reported Max Amount in Largest Container: Mixture Form: False Sudden Release of Pressure Hazard: False Pure Form: True Reactive Hazard: False Solid: False Facility Name: Not reported Not reported Contact Info: Not reported Contact Type: EMail: Not reported Phone1: Not reported Phone2: Not reported Phone3: Not reported Phone4: Not reported Phone5: Not reported

Hazardous 1 least hazardous/4 most hazardous: Not reported Flammable 1 least flammable/4 most flammable: Not reported

Distance Elevation Site

Site Database(s) EPA ID Number

MARTA BRADY FACILITY (Continued)

U003004170

EDR ID Number

Reactive 1 least reactive/4 very reactive:

Any characteristic over/above H F and R category:

Not reported

Not reported

Inventory:

Facility Id: 2919564 Year: 2011 Chemical Inventory ID: Not reported Acute Health Risks: False 157063.0 Average Daily Amount: Average Daily Amount Code: Not reported CB Record ID: Not reported Chemical Same as Last Year: Not reported Chronic Health Risk: True 68476346 CAS Number: EHS Substance: Not reported Not reported Last Modified: Not reported Days on Site: Diesel Fuel Chemical Name: Fire Hazard: True Gas: False Liquid: True 209417.0 Max Daily Amount: Max Daily Amount Code: Not reported Max Amount in Largest Container: Not reported Mixture Form: False Sudden Release of Pressure Hazard: False Pure Form: True Reactive Hazard: False Solid: False Facility Name: Not reported Not reported Contact Info: Contact Type: Not reported EMail: Not reported Phone1: Not reported Phone2: Not reported Not reported Phone3: Phone4: Not reported Phone5: Not reported

Hazardous 1 least hazardous/4 most hazardous:

Flammable 1 least flammable/4 most flammable:

Not reported

Reporting Year: 2011 Facility ID: 2921826 Facility Country: Not reported Company Name: Not reported Date Submitted: Not reported Filing Type: Not reported Not reported SIC Code: NAICS Code: Not reported Dun&Bradstreet Code: Not reported Chemicals Same as Last Year: Not reported 02/14/2012 Data Tier 2 Signed: Dikes/Saveguard Measures: Not reported Facility Department: Not reported Facility Date Modified: 02/14/2012 State Fees Total: Not reported

Distance Elevation S

Site Database(s) EPA ID Number

MARTA BRADY FACILITY (Continued)

U003004170

EDR ID Number

Mailing Address: Not reported Mailing City, St, Zip: Not reported Not reported Mailing Country: Latitude: 33.78421 Longitude: -84.41379 Lat/Long Location Desc: Not reported Lat/Long Method: Not reported Number Employees on Site: Not reported Site Coordinate Abbrvtns Sbmttd: Not reported Fire District: Not reported Not reported Notes: Validity: Not reported Contact 1: Not reported Contact Type 1: Not reported Contact Email 1: Not reported Contact 1 Telephone1: Not reported Contact 1 Telephone2: Not reported Contact 1 Phone3: Not reported Contact Name 2: Not reported Contact Type 2: Not reported Contact Email 2: Not reported Contact 2 Telephone1: Not reported Contact 2 Telephone2: Not reported Contact Name 3: Not reported Contact Type 3: Not reported Contact Email 3: Not reported Contact 3 Telephone1: Not reported Contact 3 Telephone2: Not reported Contact 3 Telephone3: Not reported Not reported Contact Name 4: Contact Type 4: Not reported Contact Email 4: Not reported Contact 4 Telephone1: Not reported Contact 4 Telephone2: Not reported Contact 3 Telephone3: Not reported Not reported Contact Name 5: Not reported Contact Type 5: Contact Email 5: Not reported Contact 5 Telephone1: Not reported Contact 5 Telephone2: Not reported Contact 5 Telephone3: Not reported

Inventory:

Facility Id: 2921826 Year: 2011 Chemical Inventory ID: Not reported Acute Health Risks: False Average Daily Amount: 157063.0 Average Daily Amount Code: Not reported CB Record ID: Not reported Chemical Same as Last Year: Not reported Chronic Health Risk: True CAS Number: 68476346 EHS Substance: Not reported Not reported Last Modified: Days on Site: Not reported Chemical Name: Diesel Fuel Fire Hazard: True

Direction Distance Elevation

Site Database(s) EPA ID Number

False

MARTA BRADY FACILITY (Continued)

U003004170

EDR ID Number

Liquid: True Max Daily Amount: 209417.0 Max Daily Amount Code: Not reported Max Amount in Largest Container: Not reported Mixture Form: False Sudden Release of Pressure Hazard: False Pure Form: True Reactive Hazard: False Solid: False Facility Name: Not reported Not reported Contact Info: Contact Type: Not reported EMail: Not reported Phone1: Not reported Phone2: Not reported Phone3: Not reported Phone4: Not reported Phone5: Not reported Hazardous 1 least hazardous/4 most hazardous:

Hazardous 1 least hazardous/4 most hazardous:

Flammable 1 least flammable/4 most flammable:

Reactive 1 least reactive/4 very reactive:

Any characteristic over/above H F and R category:

Not reported

Not reported

Not reported

Inventory:

Gas:

Facility Id: 2921826 Year: 2011 Chemical Inventory ID: Not reported Acute Health Risks: False Average Daily Amount: 157063.0 Average Daily Amount Code: Not reported CB Record ID: Not reported Chemical Same as Last Year: Not reported Chronic Health Risk: True CAS Number: 68476346 EHS Substance: Not reported Last Modified: Not reported Not reported Days on Site: Chemical Name: Diesel Fuel Fire Hazard: True False Gas: Liquid: True Max Daily Amount: 209417.0 Max Daily Amount Code: Not reported Max Amount in Largest Container: Not reported Mixture Form: False Sudden Release of Pressure Hazard: False Pure Form: True Reactive Hazard: False False Solid: Facility Name: Not reported Contact Info: Not reported Contact Type: Not reported EMail: Not reported Phone1: Not reported Phone2: Not reported Phone3: Not reported Not reported Phone4:

Direction
Distance
Elevation

Site Database(s) EPA ID Number

MARTA BRADY FACILITY (Continued)

U003004170

EDR ID Number

Phone5: Not reported

Hazardous 1 least hazardous/4 most hazardous:

Flammable 1 least flammable/4 most flammable:

Reactive 1 least reactive/4 very reactive:

Any characteristic over/above H F and R category:

Not reported

Not reported

Not reported

Inventory:

Facility Id: 2921826 Year: 2011

Chemical Inventory ID: Not reported Acute Health Risks: False Average Daily Amount: 157063.0 Average Daily Amount Code: Not reported CB Record ID: Not reported Chemical Same as Last Year: Not reported Chronic Health Risk: True 68476346 CAS Number: EHS Substance: Not reported Last Modified: Not reported Days on Site: Not reported Diesel Fuel Chemical Name: Fire Hazard: True Gas: False Liquid: True Max Daily Amount: 209417.0 Max Daily Amount Code: Not reported Max Amount in Largest Container: Not reported Mixture Form: False Sudden Release of Pressure Hazard: False Pure Form: True Reactive Hazard: False False Solid: Facility Name: Not reported Contact Info: Not reported Contact Type: Not reported Not reported EMail: Phone1: Not reported

Phone4: Not reported
Phone5: Not reported
Hazardous 1 least hazardous/4 most hazardous: Not reported
Flammable 1 least flammable/4 most flammable: Not reported
Reactive 1 least reactive/4 very reactive: Not reported
Any characteristic over/above H F and R category: Not reported

Not reported

Not reported

Inventory:

Phone2:

Phone3:

Facility Id: 2921826 Year: 2011 Chemical Inventory ID: Not reported Acute Health Risks: False 157063.0 Average Daily Amount: Average Daily Amount Code: Not reported CB Record ID: Not reported Chemical Same as Last Year: Not reported Chronic Health Risk: True CAS Number: 68476346 EHS Substance: Not reported

Direction
Distance
Elevation

Site Database(s) EPA ID Number

MARTA BRADY FACILITY (Continued)

U003004170

EDR ID Number

Last Modified: Not reported Days on Site: Not reported Chemical Name: Diesel Fuel Fire Hazard: True Gas: False Liquid: True 209417.0 Max Daily Amount: Max Daily Amount Code: Not reported Max Amount in Largest Container: Not reported Mixture Form: False Sudden Release of Pressure Hazard: False Pure Form: True Reactive Hazard: False Solid: False Facility Name: Not reported Contact Info: Not reported Contact Type: Not reported EMail: Not reported Phone1: Not reported Not reported Phone2: Phone3: Not reported Phone4: Not reported Not reported Phone5:

Hazardous 1 least hazardous/4 most hazardous:

Flammable 1 least flammable/4 most flammable:

Reactive 1 least reactive/4 very reactive:

Any characteristic over/above H F and R category:

Not reported

Not reported

Not reported

Inventory:

Facility Id: 2921826 Year: 2011 Chemical Inventory ID: Not reported Acute Health Risks: False 157063.0 Average Daily Amount: Average Daily Amount Code: Not reported CB Record ID: Not reported Not reported Chemical Same as Last Year: Chronic Health Risk: True CAS Number: 68476346 Not reported EHS Substance: Not reported Last Modified: Not reported Days on Site: Chemical Name: Diesel Fuel Fire Hazard: True Gas: False Liquid: True 209417.0 Max Daily Amount: Max Daily Amount Code: Not reported Max Amount in Largest Container: Not reported Mixture Form: False Sudden Release of Pressure Hazard: False Pure Form: True Reactive Hazard: False Solid: False Facility Name: Not reported Contact Info: Not reported Contact Type: Not reported EMail: Not reported

Direction Distance

EDR ID Number Elevation Site Database(s) **EPA ID Number**

MARTA BRADY FACILITY (Continued)

U003004170

Phone1: Not reported Phone2: Not reported Phone3: Not reported Phone4: Not reported Phone5: Not reported

Not reported Hazardous 1 least hazardous/4 most hazardous: Flammable 1 least flammable/4 most flammable: Not reported Reactive 1 least reactive/4 very reactive: Not reported Any characteristic over/above HF and R category: Not reported

Reporting Year: 2010

FATR2010JD9QGW2375BS Facility ID:

Facility Country: USA Company Name: Not reported Date Submitted: Not reported Filing Type: Not reported SIC Code: Not reported NAICS Code: Not reported Dun&Bradstreet Code: Not reported Not reported Chemicals Same as Last Year: Data Tier 2 Signed: 02/23/2011 Dikes/Saveguard Measures: Not reported Facility Department: Not reported Facility Date Modified: 02/23/2011 State Fees Total: Not reported

Mailing Address: Timothy Carvana, Environmental Safety Engineer - 2424 Piedmont Road NE

Mailing City, St, Zip: Atlanta, GA 30324

Mailing Country: USA Latitude: 33.78421 Longitude: -84.41379 OT - Other Lat/Long Location Desc: G0 - GPS (Other) Lat/Long Method:

Number Employees on Site:

Site Coordinate Abbrvtns Sbmttd: Not reported Fire District: Not reported Not reported Notes: Validity: Not reported

Inventory:

FATR2010JD9QGW2375BS Facility Id:

Year: 2010

Chemical Inventory ID: CVTR2010JD9QGW002HV

Acute Health Risks: True Average Daily Amount: 13899.0 Average Daily Amount Code: 04

CB Record ID: Not reported Not reported Chemical Same as Last Year: Chronic Health Risk: Not reported 7320345 CAS Number: Not reported EHS Substance: Last Modified: 02/11/2011 Days on Site: 365

Chemical Name: General Purpose Cleaner

Fire Hazard: True Gas: Not reported Liquid: True Max Daily Amount: 13899.0 Max Daily Amount Code: 04

Direction Distance

Elevation Site Database(s) EPA ID Number

MARTA BRADY FACILITY (Continued)

U003004170

EDR ID Number

Max Amount in Largest Container: 11580.0 Mixture Form: True Sudden Release of Pressure Hazard: Not reported Pure Form: Not reported Reactive Hazard: Not reported Not reported Solid: Not reported Facility Name: Not reported Contact Info: Contact Type: Not reported EMail: Not reported Not reported Phone1: Not reported Phone2: Phone3: Not reported Phone4: Not reported Phone5: Not reported

Hazardous 1 least hazardous/4 most hazardous:

Flammable 1 least flammable/4 most flammable:

Reactive 1 least reactive/4 very reactive:

Any characteristic over/above H F and R category:

Not reported

Not reported

Not reported

Year: 2010 Mixture Chemical: nitrogen Mixture Percent: 100.0 Mixture CAS: 7727-37-9 Mixture EHS: Not reported Mixuter Last Modified: 9/8/2011 Year: 2010 Substance Amount: 1375.0 Units: gallons Storage Type: 0 Storage Pressure Code: 1 Storage Temprature Code: 4

Substance Location: Wash Build
Substance Last Modified: 9/8/2011
Year: 2010
Substance Amount: 275.0
Units: Not reported

Storage Type: O
Storage Pressure Code: 1
Storage Temprature Code: 4

Substance Location: Dynamomete Substance Last Modified: 9/8/2011

Inventory:

Facility Id: FATR2010JD9QGW2375BS

Year: 2010

Chemical Inventory ID: CVTR2010JD9QGW002HV

Acute Health Risks: True
Average Daily Amount: 13899.0
Average Daily Amount Code: 04

CB Record ID:

Chemical Same as Last Year:

Chronic Health Risk:

CAS Number:

EHS Substance:

Last Modified:

Not reported

7320345

Not reported

02/11/2011

Days on Site: 365

Chemical Name: General Purpose Cleaner

Fire Hazard: True

Direction Distance Elevation

ion Site Database(s) EPA ID Number

MARTA BRADY FACILITY (Continued)

U003004170

EDR ID Number

Gas:
Liquid:
True
Max Daily Amount:
Max Daily Amount:
Max Daily Amount Code:
Max Amount in Largest Container:
Mixture Form:
Sudden Release of Pressure Hazard:
Not reported

Not reported Pure Form: Not reported Reactive Hazard: Not reported Solid: Not reported Not reported Facility Name: Not reported Contact Info: Contact Type: Not reported EMail: Not reported Phone1: Not reported Phone2: Not reported Phone3: Not reported Phone4: Not reported Phone5: Not reported

Hazardous 1 least hazardous/4 most hazardous:

Flammable 1 least flammable/4 most flammable:

Reactive 1 least reactive/4 very reactive:

Any characteristic over/above H F and R category:

Not reported

Not reported

Not reported

Year: 2010 Mixture Chemical: nitrogen Mixture Percent: 100.0 Mixture CAS: 7727-37-9 Mixture EHS: Not reported Mixuter Last Modified: 9/8/2011 2010 Year: Substance Amount: 1375.0

Units: gallons
Storage Type: O
Storage Pressure Code: 1
Storage Temprature Code: 4
Substance Location: Wash E

Substance Location: Wash Build
Substance Last Modified: 9/8/2011
Year: 2010
Substance Amount: 275.0
Units: Not reported

Storage Type: O
Storage Pressure Code: 1
Storage Temprature Code: 4

Substance Location: Dynamomete Substance Last Modified: 9/8/2011

Inventory:

Facility Id: FATR2010JD9QGW2375BS

Year: 2010

Chemical Inventory ID: CVTR2010JD9QGW002HV

Acute Health Risks: True
Average Daily Amount: 13899.0
Average Daily Amount Code: 04

CB Record ID:

Chemical Same as Last Year:

Chronic Health Risk:

CAS Number:

EHS Substance:

Not reported

Not reported

7320345

Not reported

Direction Distance

Elevation Site Database(s) EPA ID Number

MARTA BRADY FACILITY (Continued)

U003004170

EDR ID Number

Last Modified: 02/11/2011 Days on Site: 365

Chemical Name: General Purpose Cleaner

Fire Hazard: True

Gas: Not reported
Liquid: True

Max Daily Amount: 13899.0

Max Daily Amount Code: 04

Max Amount in Largest Container: 11580.0

Mixture Form: True

Sudden Release of Pressure Hazard: Not reported

Sudden Release of Pressure Hazard: Not reported Not reported Pure Form: Reactive Hazard: Not reported Solid: Not reported Facility Name: Not reported Contact Info: Not reported Contact Type: Not reported EMail: Not reported Phone1: Not reported Not reported Phone2: Phone3: Not reported Phone4: Not reported Not reported Phone5:

Hazardous 1 least hazardous/4 most hazardous:

Flammable 1 least flammable/4 most flammable:

Reactive 1 least reactive/4 very reactive:

Any characteristic over/above H F and R category:

Not reported

Not reported

Not reported

Year: 2010 Mixture Chemical: nitrogen Mixture Percent: 100.0 Mixture CAS: 7727-37-9 Mixture EHS: Not reported Mixuter Last Modified: 9/8/2011 Year: 2010 1375.0 Substance Amount: gallons Units: Storage Type: 0 Storage Pressure Code: 1 Storage Temprature Code: 4

Substance Location: Wash Build
Substance Last Modified: 9/8/2011
Year: 2010
Substance Amount: 275.0
Units: Not reported

Storage Type: O
Storage Pressure Code: 1
Storage Temprature Code: 4

Substance Location: Dynamomete Substance Last Modified: 9/8/2011

Inventory:

Facility Id: FATR2010JD9QGW2375BS

Year: 2010

Chemical Inventory ID: CVTR2010JD9QGW002HV

Acute Health Risks: True
Average Daily Amount: 13899.0
Average Daily Amount Code: 04

CB Record ID: Not reported

Direction Distance Elevation

ation Site Database(s) EPA ID Number

MARTA BRADY FACILITY (Continued)

U003004170

EDR ID Number

Chemical Same as Last Year:

Chronic Health Risk:

CAS Number:

EHS Substance:

Last Modified:

Days on Site:

Not reported

7320345

Not reported

02/11/2011

365

Chemical Name: General Purpose Cleaner

Fire Hazard: True Not reported Gas: Liquid: True 13899.0 Max Daily Amount: Max Daily Amount Code: 04 Max Amount in Largest Container: 11580.0 Mixture Form: True Sudden Release of Pressure Hazard: Not reported Pure Form: Not reported Reactive Hazard: Not reported Solid: Not reported Facility Name: Not reported Not reported Contact Info: Contact Type: Not reported EMail: Not reported Phone1: Not reported Phone2: Not reported Phone3: Not reported

Hazardous 1 least hazardous/4 most hazardous:

Flammable 1 least flammable/4 most flammable:

Reactive 1 least reactive/4 very reactive:

Any characteristic over/above H F and R category:

Not reported

Not reported

Not reported

Not reported

Not reported

Year: 2010 Mixture Chemical: nitrogen Mixture Percent: 100.0 Mixture CAS: 7727-37-9 Not reported Mixture EHS: Mixuter Last Modified: 9/8/2011 Year: 2010 Substance Amount: 1375.0 Units: gallons Storage Type: 0 Storage Pressure Code: 1 Storage Temprature Code: 4

Substance Location: Wash Build
Substance Last Modified: 9/8/2011
Year: 2010
Substance Amount: 275.0
Units: Not reported

Storage Type: O
Storage Pressure Code: 1
Storage Temprature Code: 4

Substance Location: Dynamomete Substance Last Modified: 9/8/2011

Inventory:

Phone4:

Phone5:

Facility Id: FATR2010JD9QGW2375BS

Year: 2010

Chemical Inventory ID: CVTR2010JD9QGW002HV

Distance Elevation Si

Site Database(s) EPA ID Number

MARTA BRADY FACILITY (Continued)

U003004170

EDR ID Number

Acute Health Risks: True
Average Daily Amount: 13899.0
Average Daily Amount Code: 04

CB Record ID:

Chemical Same as Last Year:

Chronic Health Risk:

CAS Number:

EHS Substance:

Last Modified:

Days on Site:

Not reported

7320345

Not reported

02/11/2011

365

Chemical Name: General Purpose Cleaner

Fire Hazard: True Gas: Not reported Liquid: True 13899.0 Max Daily Amount: Max Daily Amount Code: 04 Max Amount in Largest Container: 11580.0 Mixture Form: True Sudden Release of Pressure Hazard: Not reported Pure Form: Not reported Reactive Hazard: Not reported

Solid: Not reported Facility Name: Not reported Contact Info: Not reported Contact Type: Not reported EMail: Not reported Phone1: Not reported Phone2: Not reported Not reported Phone3: Phone4: Not reported Phone5: Not reported

Hazardous 1 least hazardous/4 most hazardous:

Flammable 1 least flammable/4 most flammable:

Reactive 1 least reactive/4 very reactive:

Any characteristic over/above H F and R category:

Not reported

Not reported

Not reported

Year: 2010 Mixture Chemical: nitrogen Mixture Percent: 100.0 Mixture CAS: 7727-37-9 Mixture EHS: Not reported Mixuter Last Modified: 9/8/2011 2010 Year: Substance Amount: 1375.0 gallons Units: Storage Type: 0 Storage Pressure Code: 1 Storage Temprature Code:

Substance Location: Wash Build
Substance Last Modified: 9/8/2011
Year: 2010
Substance Amount: 275.0
Units: Not reported

Storage Type: O
Storage Pressure Code: 1
Storage Temprature Code: 4

Substance Location: Dynamomete Substance Last Modified: 9/8/2011

Direction
Distance

Elevation Site Database(s) EPA ID Number

MARTA BRADY FACILITY (Continued)

U003004170

EDR ID Number

Reporting Year: 2009

Facility ID: FATR2009HQL6NW2233Q5

Facility Country: USA Company Name: Not reported Date Submitted: Not reported Not reported Filing Type: SIC Code: Not reported NAICS Code: Not reported Dun&Bradstreet Code: Not reported Chemicals Same as Last Year: Not reported 01/19/2010 Data Tier 2 Signed: Not reported Dikes/Saveguard Measures: Facility Department: Not reported Facility Date Modified: Not reported State Fees Total: Not reported

Mailing Address: Timothy Carvana, Environmental Safety Engineer - 2424 Piedmont Road NE

Mailing City,St,Zip: Atlanta, GA 30324

Mailing Country: USA Latitude: 33.78271 -84.41325 Longitude: Lat/Long Location Desc: Not reported Lat/Long Method: Not reported Number Employees on Site: Site Coordinate Abbrvtns Sbmttd: Not reported Fire District: Atlanta Notes: Not reported Validity: Not reported

Facility Info:

Year: 2009

Facility ID Description: LOCAL AND SUBURBAN TRANSIT

Facility ID Type: SIC

Facility ID Last Modified: Not reported ID: 4111

Year: 2009

Facility ID Description: Mixed Mode Transit Systems

Facility ID Type: NAICS
Facility ID Last Modified: Not reported
ID: 485111

Inventory:

Facility Id: FATR2009HQL6NW2233Q5

Year: 2009

Chemical Inventory ID: CVTR2009HQL6NW001TD

Acute Health Risks: Not reported
Average Daily Amount: 157063.0
Average Daily Amount Code: 05
CB Record ID: Not reported

Not reported Chemical Same as Last Year: Not reported Chronic Health Risk: True CAS Number: 68476346 Not reported **EHS Substance:** Last Modified: 9/7/2010 Days on Site: 365 Chemical Name: Diesel Fuel Fire Hazard: True

Direction Distance Elevation

ance EDR ID Number vation Site Database(s) EPA ID Number

Not reported

Not reported

MARTA BRADY FACILITY (Continued)

Gas:

Phone5:

U003004170

Liquid: True Max Daily Amount: 209417.0 Max Daily Amount Code: 05 Max Amount in Largest Container: 116643.0 Mixture Form: Not reported Sudden Release of Pressure Hazard: Not reported Pure Form: True Reactive Hazard: Not reported Solid: Not reported Facility Name: Not reported Contact Info: Not reported Contact Type: Not reported EMail: Not reported Phone1: Not reported Phone2: Not reported Phone3: Not reported Phone4: Not reported

Hazardous 1 least hazardous/4 most hazardous:

Flammable 1 least flammable/4 most flammable:

Reactive 1 least reactive/4 very reactive:

Any characteristic over/above H F and R category:

Not reported

Not reported

Not reported

Year: 2009 Substance Amount: 12000.0 Units: gallons Storage Type: Α Storage Pressure Code: 1 Storage Temprature Code: 4 Substance Location: AST10 Substance Last Modified: 9/7/2010 Year: 2009 Substance Amount: 15000.0 Units: gallons Storage Type: В Storage Pressure Code: 1 Storage Temprature Code: 4 Substance Location: UST9 Substance Last Modified: 9/7/2010

Contact:

Year: 2009

Contact ID: CTTR2009HQL6NW6743TB
Contact Title: Genl. Supt. of Maintenance

Contact First Name: Steve
Contact Last Name: Perry
Contact Email: Not reported
Contact Mail Address: 1040 Brady Avenue
Contact Mail City,St,Zip: Atlanta, GA 30318

Contact Mail Country: USA

Contact Type: Emergency Contact Contact Modification Date: Not reported

Contact:

Year: 2009

Contact ID: CTTR2009HQL6NW6744TC
Contact Title: Environmental Safety Officer

Contact First Name: Timothy

Direction Distance

EDR ID Number Elevation Site Database(s) **EPA ID Number**

MARTA BRADY FACILITY (Continued)

U003004170

Contact Last Name: Carvana

Contact Email: tcarvana@itsmarta.com 2424 Piedmont Dr. NE Contact Mail Address: Contact Mail City, St, Zip: Atlanta, GA 30324

Contact Mail Country: USA Mailing Contact Type: Contact Modification Date: Not reported

Facility Info:

Year: 2009

Facility ID Description: LOCAL AND SUBURBAN TRANSIT

Facility ID Type: SIC

Facility ID Last Modified: Not reported

ID: 4111

Year: 2009

Facility ID Description: Mixed Mode Transit Systems

Facility ID Type: **NAICS** Facility ID Last Modified: Not reported ID: 485111

Inventory:

Facility Id: FATR2009HQL6NW2233Q5

Year: 2009

CVTR2009HQL6NW001TD Chemical Inventory ID:

Acute Health Risks: Not reported 157063.0 Average Daily Amount: Average Daily Amount Code: 05

CB Record ID: Not reported Chemical Same as Last Year: Not reported Chronic Health Risk: True CAS Number: 68476346 EHS Substance: Not reported Last Modified: 9/7/2010 Days on Site: 365 Chemical Name: Diesel Fuel Fire Hazard: True Gas: Not reported Liquid: True Max Daily Amount: 209417.0 Max Daily Amount Code: 05 Max Amount in Largest Container: 116643.0

Mixture Form: Not reported Sudden Release of Pressure Hazard: Not reported Pure Form: True Reactive Hazard: Not reported

Solid: Not reported Facility Name: Not reported Contact Info: Not reported Not reported Contact Type: Not reported EMail: Phone1: Not reported Not reported Phone2: Phone3: Not reported Phone4: Not reported Phone5: Not reported

Hazardous 1 least hazardous/4 most hazardous: Not reported

Direction Distance

EDR ID Number Elevation Site Database(s) **EPA ID Number**

MARTA BRADY FACILITY (Continued)

U003004170

Flammable 1 least flammable/4 most flammable: Not reported Not reported Reactive 1 least reactive/4 very reactive: Any characteristic over/above HF and R category: Not reported

2009 Year: Substance Amount: 12000.0 Units: gallons Storage Type: Α Storage Pressure Code: 1 Storage Temprature Code: Substance Location: AST10 Substance Last Modified: 9/7/2010 Year: 2009 Substance Amount: 15000.0 Units: gallons Storage Type: В Storage Pressure Code: 1 Storage Temprature Code: 4 Substance Location: UST9

Contact:

2009 Year:

Substance Last Modified:

CTTR2009HQL6NW6743TB Contact ID: Contact Title: Genl. Supt. of Maintenance

9/7/2010

Contact First Name: Steve Contact Last Name: Perry Contact Email: Not reported Contact Mail Address: 1040 Brady Avenue Contact Mail City, St, Zip: Atlanta, GA 30318

Contact Mail Country: USA

Emergency Contact Contact Type: **Contact Modification Date:** Not reported

Contact:

Year: 2009

Contact ID: CTTR2009HQL6NW6744TC Contact Title: **Environmental Safety Officer**

Contact First Name: Timothy Contact Last Name: Carvana

tcarvana@itsmarta.com Contact Email: Contact Mail Address: 2424 Piedmont Dr. NE Contact Mail City, St, Zip: Atlanta, GA 30324

Contact Mail Country: USA Contact Type: Mailing **Contact Modification Date:** Not reported

Facility Info:

Year: 2009

Facility ID Description: LOCAL AND SUBURBAN TRANSIT

Facility ID Type: SIC Facility ID Last Modified: Not reported ID: 4111

Year: 2009 Facility ID Description: Mixed Mode Transit Systems

Facility ID Type: **NAICS** Facility ID Last Modified: Not reported ID: 485111

Direction Distance Elevation

ion Site Database(s) EPA ID Number

MARTA BRADY FACILITY (Continued)

U003004170

EDR ID Number

Inventory:

Facility Id: FATR2009HQL6NW2233Q5

Year: 2009

Chemical Inventory ID: CVTR2009HQL6NW001TD

Acute Health Risks: Not reported Average Daily Amount: 157063.0 Average Daily Amount Code: 05

CB Record ID: Not reported Chemical Same as Last Year: Not reported Chronic Health Risk: True CAS Number: 68476346 EHS Substance: Not reported 9/7/2010 Last Modified: Days on Site: 365 Chemical Name: Diesel Fuel Fire Hazard: True Gas: Not reported Liquid: True Max Daily Amount: 209417.0

Max Daily Amount Code: 05

Max Amount in Largest Container: 116643.0

Mixture Form: Not reported

Sudden Release of Pressure Hazard: Not reported

Pure Form: True

Reactive Hazard: Not reported Solid: Not reported Facility Name: Not reported Contact Info: Not reported Contact Type: Not reported Not reported EMail: Phone1: Not reported Phone2: Not reported Phone3: Not reported Phone4: Not reported Phone5: Not reported

Hazardous 1 least hazardous/4 most hazardous:

Flammable 1 least flammable/4 most flammable:

Reactive 1 least reactive/4 very reactive:

Any characteristic over/above H F and R category:

Not reported

Not reported

UST9

9/7/2010

Year: 2009 Substance Amount: 12000.0 Units: gallons Storage Type: Α Storage Pressure Code: 1 Storage Temprature Code: 4 Substance Location: AST10 Substance Last Modified: 9/7/2010 Year: 2009 Substance Amount: 15000.0 gallons Units: Storage Type: В Storage Pressure Code: 1 Storage Temprature Code: 4

Substance Last Modified: Contact:

Substance Location:

Direction Distance

Elevation Site Database(s) EPA ID Number

MARTA BRADY FACILITY (Continued)

Year: 2009

Contact ID: CTTR2009HQL6NW6743TB Contact Title: Genl. Supt. of Maintenance

Contact First Name: Steve
Contact Last Name: Perry
Contact Email: Not reported
Contact Mail Address: 1040 Brady Avenue
Contact Mail City,St,Zip: Atlanta, GA 30318

Contact Mail Country: USA

Contact Type: Emergency Contact
Contact Modification Date: Not reported

Contact:

Year: 2009

Contact ID: CTTR2009HQL6NW6744TC
Contact Title: Environmental Safety Officer

Contact First Name: Timothy
Contact Last Name: Carvana

Contact Email: tcarvana@itsmarta.com
Contact Mail Address: 2424 Piedmont Dr. NE
Contact Mail City,St,Zip: Atlanta, GA 30324

Contact Mail Country: USA
Contact Type: Mailing
Contact Modification Date: Not reported

Facility Info:

Year: 2009

Facility ID Description: LOCAL AND SUBURBAN TRANSIT

Facility ID Type: SIC
Facility ID Last Modified: Not reported
ID: 4111

Year: 2009

Facility ID Description: Mixed Mode Transit Systems

Facility ID Type: NAICS
Facility ID Last Modified: Not reported
ID: 485111

Inventory:

Max Daily Amount:

Max Daily Amount Code:

Facility Id: FATR2009HQL6NW2233Q5

Year: 2009

Chemical Inventory ID: CVTR2009HQL6NW001TD

209417.0

05

Acute Health Risks: Not reported Average Daily Amount: 157063.0 Average Daily Amount Code: 05

CB Record ID: Not reported Chemical Same as Last Year: Not reported Chronic Health Risk: True 68476346 CAS Number: Not reported EHS Substance: 9/7/2010 Last Modified: Days on Site: 365 Chemical Name: Diesel Fuel Fire Hazard: True Gas: Not reported Liquid: True

EDR ID Number

U003004170

Direction Distance

EDR ID Number Elevation Site Database(s) **EPA ID Number**

116643.0

MARTA BRADY FACILITY (Continued)

Max Amount in Largest Container:

U003004170

Mixture Form: Not reported Sudden Release of Pressure Hazard: Not reported Pure Form: True Reactive Hazard: Not reported Solid: Not reported Not reported Facility Name: Contact Info: Not reported Contact Type: Not reported EMail: Not reported Phone1: Not reported Phone2: Not reported Phone3: Not reported Phone4: Not reported Phone5: Not reported

Hazardous 1 least hazardous/4 most hazardous: Not reported Flammable 1 least flammable/4 most flammable: Not reported Reactive 1 least reactive/4 very reactive: Not reported Any characteristic over/above HF and R category: Not reported

Year: 2009 Substance Amount: 12000.0 Units: gallons Storage Type: Α Storage Pressure Code: 1 Storage Temprature Code: 4 Substance Location: AST10 Substance Last Modified: 9/7/2010 Year: 2009 Substance Amount: 15000.0 Units: gallons Storage Type: В Storage Pressure Code: 1 Storage Temprature Code: 4 Substance Location: UST9 Substance Last Modified: 9/7/2010

Contact:

Year: 2009

Contact ID: CTTR2009HQL6NW6743TB Contact Title: Genl. Supt. of Maintenance

Contact First Name: Steve Contact Last Name: Perry Contact Email: Not reported Contact Mail Address: 1040 Brady Avenue Atlanta, GA 30318 Contact Mail City, St, Zip:

Contact Mail Country: USA

Contact Type: **Emergency Contact Contact Modification Date:** Not reported

Contact:

2009 Year:

Contact ID: CTTR2009HQL6NW6744TC Contact Title: **Environmental Safety Officer**

Contact First Name: Timothy Contact Last Name: Carvana

tcarvana@itsmarta.com Contact Email: Contact Mail Address: 2424 Piedmont Dr. NE Contact Mail City, St, Zip: Atlanta, GA 30324

Direction Distance Elevation

n Site Database(s) EPA ID Number

MARTA BRADY FACILITY (Continued)

U003004170

EDR ID Number

Contact Mail Country: USA
Contact Type: Mailing
Contact Modification Date: Not reported

Facility Info:

Year: 2009

Facility ID Description: LOCAL AND SUBURBAN TRANSIT

Facility ID Type: SIC

Facility ID Last Modified: Not reported

ID: 4111

Year: 2009

Facility ID Description: Mixed Mode Transit Systems

Facility ID Type: NAICS
Facility ID Last Modified: Not reported
ID: 485111

Inventory:

Facility Id: FATR2009HQL6NW2233Q5

Year: 2009

Chemical Inventory ID: CVTR2009HQL6NW001TD

Acute Health Risks: Not reported Average Daily Amount: 157063.0 Average Daily Amount Code: 05

CB Record ID: Not reported Chemical Same as Last Year: Not reported Chronic Health Risk: True CAS Number: 68476346 EHS Substance: Not reported Last Modified: 9/7/2010 Days on Site: 365 Chemical Name: Diesel Fuel

Fire Hazard: True Gas: Not reported Liquid: True 209417.0 Max Daily Amount: Max Daily Amount Code: 05 Max Amount in Largest Container: 116643.0 Mixture Form: Not reported Sudden Release of Pressure Hazard: Not reported Pure Form: True

Reactive Hazard: Not reported Solid: Not reported Not reported Facility Name: Not reported Contact Info: Not reported Contact Type: EMail: Not reported Phone1: Not reported Phone2: Not reported Phone3: Not reported Phone4: Not reported Phone5: Not reported

Hazardous 1 least hazardous/4 most hazardous:

Flammable 1 least flammable/4 most flammable:

Reactive 1 least reactive/4 very reactive:

Any characteristic over/above H F and R category:

Not reported

Not reported

Year: 2009

Direction Distance

Elevation Site Database(s) EPA ID Number

MARTA BRADY FACILITY (Continued)

U003004170

EDR ID Number

Substance Amount: 12000.0 Units: gallons Storage Type: Α Storage Pressure Code: 1 Storage Temprature Code: 4 Substance Location: AST10 Substance Last Modified: 9/7/2010 Year: 2009 Substance Amount: 15000.0 Units: gallons Storage Type: В Storage Pressure Code: 1 Storage Temprature Code: 4 Substance Location: UST9 Substance Last Modified: 9/7/2010

Contact:

Year: 2009

Contact ID: CTTR2009HQL6NW6743TB Contact Title: Genl. Supt. of Maintenance

Contact First Name: Steve
Contact Last Name: Perry
Contact Email: Not reported
Contact Mail Address: 1040 Brady Avenue
Contact Mail City,St,Zip: Atlanta, GA 30318

Contact Mail Country: USA

Contact Type: Emergency Contact
Contact Modification Date: Not reported

Contact:

Year: 2009

Contact ID: CTTR2009HQL6NW6744TC
Contact Title: Environmental Safety Officer

Contact First Name: Timothy
Contact Last Name: Carvana

Contact Email: tcarvana@itsmarta.com
Contact Mail Address: 2424 Piedmont Dr. NE
Contact Mail City,St,Zip: Atlanta, GA 30324

Contact Mail Country: USA
Contact Type: Mailing
Contact Modification Date: Not reported

GA Financial Assurance 1:

Region:

Facility ID: 9000481
Financial Responsibility: Self Insured

A6 MACTA GARAGE EDR US Hist Auto Stat 1009352294
North 1040 BRADY AVE NW N/A

< 1/8 ATLANTA, GA

0.096 mi.

505 ft. Site 3 of 6 in cluster A

Relative: EDR Historical Auto Stations:

Higher Name: MARTA GARAGE

Year: 1976

Actual: Type: GASOLINE STATIONS

982 ft.

Direction Distance

EDR ID Number Elevation Site Database(s) **EPA ID Number**

MACTA GARAGE (Continued) 1009352294

Name: MACTA GARAGE

Year: 1981

Type: **GASOLINE STATIONS**

Name: MARTA GARAGE

Year: 1986

Type: **GASOLINE STATIONS**

1009352390 Α7 **DIXIE SERVICE CENTER EDR US Hist Auto Stat** N/A

North **1047 BRADY AVE NW** < 1/8 ATLANTA, GA

0.101 mi.

532 ft. Site 4 of 6 in cluster A

EDR Historical Auto Stations: Relative:

Higher Name: DIXIE SERVICE CENTER

Year: 1957

Actual: Type: **GASOLINE STATIONS** 980 ft.

A8 EDR US Hist Auto Stat 1015140838 N/A

NNE 1055 BRADY AVE NW < 1/8 ATLANTA, GA 30318

0.110 mi.

580 ft. Site 5 of 6 in cluster A

EDR Historical Auto Stations: Relative:

BAVARIAN BODY WORKS Lower Name: 2001 Year:

Actual: Address: 1055 BRADY AVE NW

978 ft.

Name: ATLANTA AUTO TRIM

Year: 2002

> Address: 1055 BRADY AVE NW

Name: **BAVARIAN BODY WORKS**

Year: 2003

Address: 1055 BRADY AVE NW

Name: **BAVARIAN BODY WORKS**

Year: 2004

Address: 1055 BRADY AVE NW

Name: ATLANTA AUTO TRIM AND SALES

Year: 2005

Address: 1055 BRADY AVE NW

ATLANTA TIRE & AUTO SERVICE Name:

Year: 2007

Address: 1055 BRADY AVE NW

Name: ATLANTA TIRE & AUTO SERVICE LLC

Year: 2009

Address: 1055 BRADY AVE NW

Name: **AUTO EXOTICA**

Year: 2010

Direction Distance

Elevation Site Database(s) EPA ID Number

(Continued) 1015140838

Address: 1055 BRADY AVE NW

Name: AUTO CONCIERGE THE

Year: 2012

Address: 1055 BRADY AVE NW

A9 BAVARIAN BODY WORKS RCRA NonGen / NLR 1000155402
NNE 1465B HOWELL MILL RD NW GAD981233323

NNE 1465B HOWELL MILL RD NW < 1/8 ATLANTA, GA 30318

0.110 mi.

580 ft. Site 6 of 6 in cluster A

Relative: RCRA NonGen / NLR:

Lower Date form received by agency: 02/15/1996

Facility name: BAVARIAN BODY WORKS

Actual: Facility address: 1465B HOWELL MILL RD NW

Actual: Facility address: 1465B HOWELL MILL RD N 978 ft. ATLANTA, GA 30318

EPA ID: GAD981233323
Mailing address: HOWELL MILL RD NW

ATLANTA, GA 30318

Contact: Not reported Contact address: Not reported

Not reported

Contact country: US

Contact telephone: Not reported Contact email: Not reported

EPA Region: 04

Land type: Facility is not located on Indian land. Additional information is not known.

Classification: Non-Generator

Description: Handler: Non-Generators do not presently generate hazardous waste

Owner/Operator Summary:

Owner/operator name: OPERNAME
Owner/operator address: OPERSTREET

OPERCITY, WY 99999

Owner/operator country: Not reported
Owner/operator telephone: (404) 555-1212
Legal status: Private
Owner/Operator Type: Operator

Owner/Operator Type: Operator
Owner/Op start date: Not reported
Owner/Op end date: Not reported

Owner/operator name: BAVARIAN BODY WORKS

Owner/operator address: OWNERSTREET

OWNERCITY, WY 99999

Owner/operator country: Not reported
Owner/operator telephone: (404) 555-1212
Legal status: Private
Owner/Operator Type: Owner
Owner/Operator data: Not reported

Owner/Operator Type: Owner
Owner/Op start date: Not reported
Owner/Op end date: Not reported

Handler Activities Summary:

U.S. importer of hazardous waste: No Mixed waste (haz. and radioactive): No Recycler of hazardous waste: No Transporter of hazardous waste: No

EDR ID Number

Direction Distance Elevation

vation Site Database(s) EPA ID Number

BAVARIAN BODY WORKS (Continued)

1000155402

EDR ID Number

Treater, storer or disposer of HW: No Underground injection activity: No On-site burner exemption: No Furnace exemption: No Used oil fuel burner: No Used oil processor: No No User oil refiner: Used oil fuel marketer to burner: Nο Used oil Specification marketer: No Used oil transfer facility: No Used oil transporter: Nο

Waste code: NONE
Waste name: None

Historical Generators:

Date form received by agency: 04/22/1987

Site name: BAVARIAN BODY WORKS
Classification: Small Quantity Generator

. Waste code: D001

Waste name: IGNITABLE WASTE

. Waste code: F003

. Waste name: THE FOLLOWING SPENT NONHALOGENATED SOLVENTS: XYLENE, ACETONE, ETHYL

ACETATE, ETHYL BENZENE, ETHYL ETHER, METHYL ISOBUTYL KETONE, N-BUTYL

ALCOHOL, CYCLOHEXANONE, AND METHANOL; ALL SPENT SOLVENT MIXTURES/BLENDS CONTAINING, BEFORE USE, ONLY THE ABOVE SPENT NONHALOGENATED SOLVENTS; AND ALL SPENT SOLVENT MIXTURES/BLENDS CONTAINING, BEFORE USE, ONE OR MORE OF THE ABOVE NONHALOGENATED SOLVENTS, AND A TOTAL OF TEN PERCENT OR MORE (BY VOLUME) OF ONE OR MORE OF THOSE SOLVENTS LISTED IN F001, F002, F004, AND F005; AND STILL

BOTTOMS FROM THE RECOVERY OF THESE SPENT SOLVENTS AND SPENT SOLVENT

MIXTURES.

Waste code: F005

. Waste name: THE FOLLOWING SPENT NONHALOGENATED SOLVENTS: TOLUENE, METHYL ETHYL

KETONE, CARBON DISULFIDE, ISOBUTANOL, PYRIDINE, BENZENE,

2-ETHOXYETHANOL, AND 2-NITROPROPANE; ALL SPENT SOLVENT MIXTURES/BLENDS CONTAINING, BEFORE USE, A TOTAL OF TEN PERCENT OR MORE (BY VOLUME) OF ONE OR MORE OF THE ABOVE NONHALOGENATED SOLVENTS OR THOSE SOLVENTS LISTED IN F001, F002, OR F004; AND STILL BOTTOMS FROM THE RECOVERY OF

THESE SPENT SOLVENTS AND SPENT SOLVENT MIXTURES.

Facility Has Received Notices of Violations:

Regulation violated: Not reported Area of violation: Not reported Date violation determined: Not reported Not reported Date achieved compliance: Violation lead agency: Not reported Enforcement action: Not reported Not reported Enforcement action date: Enf. disposition status: Not reported Enf. disp. status date: Not reported Enforcement lead agency: Not reported Proposed penalty amount: Not reported

Direction Distance

EDR ID Number Elevation Site Database(s) **EPA ID Number**

BAVARIAN BODY WORKS (Continued)

1000155402

Final penalty amount: Not reported Not reported Paid penalty amount:

Evaluation Action Summary:

Evaluation date: 05/13/1998

COMPLIANCE ASSISTANCE VISIT Evaluation:

Area of violation: Not reported Date achieved compliance: Not reported Evaluation lead agency: State

Evaluation date: 02/15/1996

Evaluation: FOCUSED COMPLIANCE INSPECTION

Area of violation: Not reported Date achieved compliance: Not reported Evaluation lead agency: State

10 EDR US Hist Auto Stat 1009351730 **ENE** 1015 HOWELL MILL RD NW N/A

< 1/8 ATLANTA, GA 30318

0.115 mi. 609 ft.

EDR Historical Auto Stations: Relative:

Higher Name: STINNETT DAVE AUTO REPAIRS

Year: 1976

Actual: Type: AUTOMOBILE REPAIRING 987 ft.

STINNETT DAVE AUTO REPAIRS Name:

> Year: 1981

AUTOMOBILE REPAIRING Type:

Name: STINNETT DAVE AUTO REPAIRS

Year: 1986

AUTOMOBILE REPAIRING Type:

Name: STINNETT DAVIE AUTO REPAIRS B D STINNETT

Year:

AUTOMOBILE REPAIRING & SERVICE Type:

Name: STINNETT DAVE AUTO REPAIR

Year:

Address: 1015 HOWELL MILL RD NW

STINNETT DAVE AUTO REPAIR Name:

Year: 2000

Address: 1015 HOWELL MILL RD NW

Name: DAVE STINNETTS AUTO RPR

Year: 2001

1015 HOWELL MILL RD NW Address:

DAVE STINNETT AUTO Name:

2003 Year:

Address: 1015 HOWELL MILL RD NW

Name: DAVE STINNETT AUTO REPAIR

Year: 2004

Address: 1015 HOWELL MILL RD NW

Direction Distance

EDR ID Number Elevation Site Database(s) **EPA ID Number**

(Continued) 1009351730

Name: DAVE STINNETT AUTO

Year: 2005

Address: 1015 HOWELL MILL RD NW

STAR IRON & METAL CO. SWRCY S110820963 11 1041 HOWELL MILL RD., NW ΝE N/A

1/8-1/4 ATLANTA, GA 30318

0.126 mi. 667 ft.

SWRCY: Relative:

City/State/Zip: ATLANTA Higher

Contact Name: Elliot or Scott Hammer Actual: Phone: 404 876-7410

979 ft. Fax: 404 872-6381 Email: Not provided Web Address: Not available

Pick Up: Yes Rail Access: No

Operation Hrs: 8-4:30; M-F, 9-12; Sat Type Recy: Collector, Processor

Notes: Accepts copper and brass. Pickup for industrial accounts only. Call

for details. Retail metal for home owners and students.

B12 **EDR US Hist Auto Stat** 1015145384

NNE 1075 BRADY AVE NW ATLANTA, GA 30318

1/8-1/4 0.135 mi.

712 ft. Site 1 of 2 in cluster B

EDR Historical Auto Stations: Relative:

WAYNES MUFFLER SHOP Name: Lower

2001 Year:

Actual: Address: 1075 BRADY AVE NW 975 ft.

MUFFLER SHOP INC Name:

Year: 2002 Address:

1075 BRADY AVE NW

Name: MUFFLER SHOP INC

Year: 2003

1075 BRADY AVE NW Address:

1009386180 C13 PEOPLES SERVICE STATIONS INC **EDR US Hist Auto Stat** N/A

ESE 980 HOWELL MILL RD

1/8-1/4 ATLANTA, GA

0.135 mi.

Site 1 of 2 in cluster C 713 ft.

EDR Historical Auto Stations: Relative:

Name: PEOPLES SERVICE STATIONS INC Higher

Year:

Actual: **GASOLINE STATIONS** Type: 1007 ft.

TC4357877.34s Page 54

N/A

Direction Distance

EDR ID Number Elevation Site Database(s) **EPA ID Number**

C14 **GREEN S SERVICE STATION EDR US Hist Auto Stat** 1009386181 N/A

ESE 980 HOWELL MILL RD NW 1/8-1/4 ATLANTA, GA

0.135 mi.

714 ft. Site 2 of 2 in cluster C

EDR Historical Auto Stations: Relative:

FOSTER JAS F Higher Name:

Year: 1952

Actual: Type: **GASOLINE STATIONS** 1007 ft.

> Name: **GREEN S SERVICE STATION**

Year: 1957

GASOLINE STATIONS Type:

Name: PEOPLES SERVICE STATIONS INC

Year:

GASOLINE STATIONS

B15 ATLANTA SAFETY BRAKE SERVICE INC **EDR US Hist Auto Stat** 1009352730 N/A

NNE 1077 BRADY AVE NW

Type:

1/8-1/4 ATLANTA, GA

0.138 mi.

727 ft. Site 2 of 2 in cluster B

EDR Historical Auto Stations: Relative:

Name: ATLANTA SAFETY BRAKE SERVICE INC Lower

Year:

Actual: Type: **AUTOMOBILE REPAIRING**

975 ft.

ATLANTA SAFETY BRAKE SERVICE INC Name:

Year:

Type: **AUTOMOBILE REPAIRING**

ATLANTA SAFETY BRAKE SERVICE INC Name:

1981 Year:

Type: **AUTOMOBILE REPAIRING**

Name: ATLANTA SAFETY BRAKE SERVICE INC

1986 Year:

AUTOMOBILE REPAIRING Type:

Name: ATLANTA SAFETY BRAKE SERVICE INC JOHNNY A GLORE PR

Year:

AUTOMOBILE REPAIRING & SERVICE Type:

Name: ATLANTA SAFETY BRAKE SERVICE INCORPORATED

Year: 1999

1077 BRADY AVE NW Address:

Name: ATLANTA SAFETY BRAKE SERVICE INCORPORATED

Year: 2000

Address: 1077 BRADY AVE NW

Name: ATLANTA SAFETY BRAKE SERVICE INC

Year: 2005

Address: 1077 BRADY AVE NW

ATLANTA SAFETY BRAKE SERVICE Name:

Year: 2009

Direction Distance

Distance Elevation Site EDR ID Number

EDR ID Number

EPA ID Number

ATLANTA SAFETY BRAKE SERVICE INC (Continued)

Address: 1077 BRADY AVE NW

D16 ATLANTA AUTO REPAIR EDR US Hist Auto Stat 1009384533

SW 887 MARIETTA ST NW N/A

1/8-1/4 ATLANTA, GA

0.142 mi.

751 ft. Site 1 of 2 in cluster D

Relative: EDR Historical Auto Stations:
Lower Name: ATLANTA AUTO REPAIR

Year: 1986

Actual: Type: AUTOMOBILE REPAIRING

971 ft.

D17 SAMPLES ED AUTOMATIC TRANSMISSION SERVICE EDR US Hist Auto Stat 1009384532

SW 887 MARIETTA NW N/A

1/8-1/4 ATLANTA, GA

0.142 mi.

751 ft. Site 2 of 2 in cluster D

Relative: EDR Historical Auto Stations:

Lower Name: AUTOMATIC TRANSMISSION SERVICE

Year: 1957

Actual: Type: AUTOMOBILE REPAIRING

971 ft.

Name: SAMPLES ED AUTOMATIC TRANSMISSION SERVICE

Year: 1965

Type: AUTOMOBILE REPAIRING

E18 SPEEDWAY AUTO SERVICE EDR US Hist Auto Stat 1009352494

NE 1054 HOWELL MILL RD NW N/A

1/8-1/4 ATLANTA, GA

0.143 mi.

753 ft. Site 1 of 3 in cluster E

Relative: EDR Historical Auto Stations:
Lower Name: SPEEDWAY AUTO SERVICE

Lower Name: SPEE Year: 1952

Actual: Type: AUTOMOBILE REPAIRING

975 ft.

Name: SPEEDWAY AUTO SERVICE

Year: 1957

Type: AUTOMOBILE REPAIRING

E19 GREATER ATLANTA SIGN CO RCRA NonGen / NLR 1004686023
NE 1061 HOWELL MILL RD FINDS GA0000038315

NE 1061 HOWELL MILL RD 1/8-1/4 ATLANTA, GA 30318

0.147 mi.

778 ft. Site 2 of 3 in cluster E

Relative: RCRA NonGen / NLR:

Lower Date form received by agency: 05/31/2005

Facility name: GREATER ATLANTA SIGN CO

Actual: Facility address: 1061 HOWELL MILL RD

974 ft.

TC4357877.34s Page 56

1009352730

Direction Distance

EDR ID Number Elevation Site Database(s) **EPA ID Number**

GREATER ATLANTA SIGN CO (Continued)

1004686023

ATLANTA, GA 30318

EPA ID: GA0000038315 HOWELL MILL RD Mailing address:

ATLANTA, GA 30318

Contact: LEWIS HOLLAND Contact address: 1061 HOWELL MILL RD

ATLANTA, GA 30318

Contact country: US

(404) 888-0646 Contact telephone: Contact email: Not reported

EPA Region: 04

Classification: Non-Generator

Description: Handler: Non-Generators do not presently generate hazardous waste

Owner/Operator Summary:

Owner/operator name: **LEWIS HOLLAND** Owner/operator address: 1061 HOWELL MILL RD

ATLANTA, GA 30318

Owner/operator country: Not reported Owner/operator telephone: (404) 888-0646

Legal status: Private Owner/Operator Type: Owner Owner/Op start date: Not reported Owner/Op end date: Not reported

Handler Activities Summary:

U.S. importer of hazardous waste: No Mixed waste (haz. and radioactive): No Recycler of hazardous waste: No Transporter of hazardous waste: No Treater, storer or disposer of HW: No Underground injection activity: No On-site burner exemption: No Furnace exemption: No Used oil fuel burner: No Used oil processor: No User oil refiner: No Used oil fuel marketer to burner: No Used oil Specification marketer: No Used oil transfer facility: No Used oil transporter: No

Waste code: F003

THE FOLLOWING SPENT NONHALOGENATED SOLVENTS: XYLENE, ACETONE, ETHYL Waste name: ACETATE, ETHYL BENZENE, ETHYL ETHER, METHYL ISOBUTYL KETONE, N-BUTYL

ALCOHOL, CYCLOHEXANONE, AND METHANOL; ALL SPENT SOLVENT MIXTURES/BLENDS CONTAINING, BEFORE USE, ONLY THE ABOVE SPENT NONHALOGENATED SOLVENTS; AND ALL SPENT SOLVENT MIXTURES/BLENDS CONTAINING, BEFORE USE, ONE OR MORE OF THE ABOVE NONHALOGENATED SOLVENTS, AND A TOTAL OF TEN PERCENT OR MORE (BY VOLUME) OF ONE OR MORE OF THOSE SOLVENTS LISTED IN F001, F002, F004, AND F005; AND STILL

BOTTOMS FROM THE RECOVERY OF THESE SPENT SOLVENTS AND SPENT SOLVENT

MIXTURES.

F005 Waste code:

THE FOLLOWING SPENT NONHALOGENATED SOLVENTS: TOLUENE, METHYL ETHYL Waste name:

Map ID MAP FINDINGS
Direction

Distance Elevation Site

ion Site Database(s) EPA ID Number

GREATER ATLANTA SIGN CO (Continued)

1004686023

EDR ID Number

KETONE, CARBON DISULFIDE, ISOBUTANOL, PYRIDINE, BENZENE, 2-ETHOXYETHANOL, AND 2-NITROPROPANE; ALL SPENT SOLVENT MIXTURES/BLENDS CONTAINING, BEFORE USE, A TOTAL OF TEN PERCENT OR MORE (BY VOLUME) OF ONE OR MORE OF THE ABOVE NONHALOGENATED SOLVENTS OR THOSE SOLVENTS LISTED IN F001, F002, OR F004; AND STILL BOTTOMS FROM THE RECOVERY OF THESE SPENT SOLVENTS AND SPENT SOLVENT MIXTURES.

Historical Generators:

Date form received by agency: 10/01/1993

Site name: GREATER ATLANTA SIGN CO

Classification: Conditionally Exempt Small Quantity Generator

Waste code: F003

. Waste name: THE FOLLOWING SPENT NONHALOGENATED SOLVENTS: XYLENE, ACETONE, ETHYL

ACETATE, ETHYL BENZENE, ETHYL ETHER, METHYL ISOBUTYL KETONE, N-BUTYL

ALCOHOL, CYCLOHEXANONE, AND METHANOL; ALL SPENT SOLVENT MIXTURES/BLENDS CONTAINING, BEFORE USE, ONLY THE ABOVE SPENT NONHALOGENATED SOLVENTS; AND ALL SPENT SOLVENT MIXTURES/BLENDS CONTAINING, BEFORE USE, ONE OR MORE OF THE ABOVE NONHALOGENATED SOLVENTS, AND A TOTAL OF TEN PERCENT OR MORE (BY VOLUME) OF ONE OR MORE OF THOSE SOLVENTS LISTED IN F001, F002, F004, AND F005; AND STILL BOTTOMS FROM THE RECOVERY OF THESE SPENT SOLVENTS AND SPENT SOLVENT

MIXTURES.

. Waste code: F005

. Waste name: THE FOLLOWING SPENT NONHALOGENATED SOLVENTS: TOLUENE, METHYL ETHYL

KETONE, CARBON DISULFIDE, ISOBUTANOL, PYRIDINE, BENZENE,

2-ETHOXYETHANOL, AND 2-NITROPROPANE; ALL SPENT SOLVENT MIXTURES/BLENDS CONTAINING, BEFORE USE, A TOTAL OF TEN PERCENT OR MORE (BY VOLUME) OF ONE OR MORE OF THE ABOVE NONHALOGENATED SOLVENTS OR THOSE SOLVENTS LISTED IN F001, F002, OR F004; AND STILL BOTTOMS FROM THE RECOVERY OF

THESE SPENT SOLVENTS AND SPENT SOLVENT MIXTURES.

Violation Status: No violations found

FINDS:

Registry ID: 110005278582

Environmental Interest/Information System

RCRAInfo is a national information system that supports the Resource Conservation and Recovery Act (RCRA) program through the tracking of events and activities related to facilities that generate, transport, and treat, store, or dispose of hazardous waste. RCRAInfo allows RCRA

program staff to track the notification, permit, compliance, and

corrective action activities required under RCRA.

Direction Distance

EDR ID Number Elevation Site Database(s) **EPA ID Number**

E20 **SMITH S SERVICE STATION EDR US Hist Auto Stat** 1009352576 NE

1060 HOWELL MILL RD NW N/A

1/8-1/4 ATLANTA, GA

0.149 mi.

787 ft. Site 3 of 3 in cluster E

EDR Historical Auto Stations: Relative:

SMITH S SERVICE STATION Lower Name:

Year: 1952

Actual: Type: **GASOLINE STATIONS** 974 ft.

Name: SMITH S SERVICE STATION

> Year: 1957

GASOLINE STATIONS Type:

RIDDICK BODY SHOP 21 RCRA NonGen / NLR 1004463169 SSE 1050 MARIETTA ST **FINDS** GAD984273292

1/8-1/4 0.175 mi. 925 ft.

RCRA NonGen / NLR: Relative:

ATLANTA, GA 30318

Date form received by agency: 08/02/2000 Lower

Facility name: RIDDICK BODY SHOP

Actual: Facility address: 1050 MARIETTA ST 971 ft.

ATLANTA, GA 30318 EPA ID: GAD984273292

Mailing address: MARIETTA ST

ATLANTA, GA 30318 Contact: SIMON MOORE Contact address: 1050 MARIETTA ST

ATLANTA, GA 30318

Contact country: US

Contact telephone: (404) 888-9502 Contact email: Not reported 04

EPA Region:

Classification: Non-Generator

Description: Handler: Non-Generators do not presently generate hazardous waste

Owner/Operator Summary:

RIDDICK TIRE COMPANY Owner/operator name: Owner/operator address: 1050 MARIETTA ST

ATLANTA, GA 30318

Owner/operator country: Not reported Owner/operator telephone: (404) 888-9502 Private Legal status:

Owner/Operator Type: Owner Owner/Op start date: Not reported Owner/Op end date: Not reported

Handler Activities Summary:

U.S. importer of hazardous waste: No Mixed waste (haz. and radioactive): No Recycler of hazardous waste: Nο Transporter of hazardous waste: No Treater, storer or disposer of HW: No Underground injection activity: No On-site burner exemption: No Furnace exemption: No

Direction Distance

Elevation **EPA ID Number** Site Database(s)

RIDDICK BODY SHOP (Continued)

1004463169

EDR ID Number

Used oil fuel burner: No Used oil processor: No User oil refiner: No Used oil fuel marketer to burner: No Used oil Specification marketer: No Used oil transfer facility: No Used oil transporter: No

Waste code: F003

Waste name: THE FOLLOWING SPENT NONHALOGENATED SOLVENTS: XYLENE, ACETONE, ETHYL ACETATE, ETHYL BENZENE, ETHYL ETHER, METHYL ISOBUTYL KETONE, N-BUTYL

> ALCOHOL, CYCLOHEXANONE, AND METHANOL; ALL SPENT SOLVENT MIXTURES/BLENDS CONTAINING, BEFORE USE, ONLY THE ABOVE SPENT NONHALOGENATED SOLVENTS; AND ALL SPENT SOLVENT MIXTURES/BLENDS CONTAINING, BEFORE USE, ONE OR MORE OF THE ABOVE NONHALOGENATED SOLVENTS, AND A TOTAL OF TEN PERCENT OR MORE (BY VOLUME) OF ONE OR MORE OF THOSE SOLVENTS LISTED IN F001, F002, F004, AND F005; AND STILL BOTTOMS FROM THE RECOVERY OF THESE SPENT SOLVENTS AND SPENT SOLVENT

MIXTURES.

Waste code: F005

Waste name: THE FOLLOWING SPENT NONHALOGENATED SOLVENTS: TOLUENE, METHYL ETHYL

KETONE, CARBON DISULFIDE, ISOBUTANOL, PYRIDINE, BENZENE,

2-ETHOXYETHANOL, AND 2-NITROPROPANE; ALL SPENT SOLVENT MIXTURES/BLENDS CONTAINING, BEFORE USE, A TOTAL OF TEN PERCENT OR MORE (BY VOLUME) OF ONE OR MORE OF THE ABOVE NONHALOGENATED SOLVENTS OR THOSE SOLVENTS LISTED IN F001, F002, OR F004; AND STILL BOTTOMS FROM THE RECOVERY OF

THESE SPENT SOLVENTS AND SPENT SOLVENT MIXTURES.

Violation Status: No violations found

FINDS:

Registry ID: 110005691750

Environmental Interest/Information System

RCRAInfo is a national information system that supports the Resource Conservation and Recovery Act (RCRA) program through the tracking of events and activities related to facilities that generate, transport, and treat, store, or dispose of hazardous waste. RCRAInfo allows RCRA

program staff to track the notification, permit, compliance, and corrective action activities required under RCRA.

F22 1000305393 **DUNN LABORATORIES RCRA NonGen / NLR East** 717 EDGEHILL AVE NW **FINDS** GAD981244536 1/8-1/4 ATLANTA, GA 30318

0.188 mi.

992 ft. Site 1 of 2 in cluster F

RCRA NonGen / NLR: Relative:

Date form received by agency: 06/16/1994 Higher

Facility name: **DUNN LABORATORIES** Actual: Facility address: 717 EDGEHILL AVE NW 1001 ft. ATLANTA, GA 30318

> EPA ID: GAD981244536 Mailing address: **EDGEHILL AVE NW**

ATLANTA, GA 30318

Direction Distance

EDR ID Number Elevation Site Database(s) **EPA ID Number**

DUNN LABORATORIES (Continued)

1000305393

Contact: TIM DUNN

717 EDGEHILL AVE NW Contact address:

ATLANTA, GA 30318

Contact country: US

Contact telephone: (404) 873-6159 Contact email: Not reported

EPA Region: 04

Classification: Non-Generator

Description: Handler: Non-Generators do not presently generate hazardous waste

Owner/Operator Summary:

Owner/operator name: **DUNN TIM G PRES** Owner/operator address: **OWNERSTREET**

OWNERCITY, WY 99999

Owner/operator country: Not reported Owner/operator telephone: (404) 555-1212 Legal status: Private Owner/Operator Type: Owner

Owner/Op start date: Not reported Owner/Op end date: Not reported

OPERNAME Owner/operator name: Owner/operator address: **OPERSTREET**

OPERCITY, WY 99999

Owner/operator country: Not reported Owner/operator telephone: (404) 555-1212 Legal status: Private Owner/Operator Type: Operator Owner/Op start date: Not reported Owner/Op end date: Not reported

Handler Activities Summary:

U.S. importer of hazardous waste: No Mixed waste (haz. and radioactive): No Recycler of hazardous waste: No Transporter of hazardous waste: No Treater, storer or disposer of HW: No Underground injection activity: No On-site burner exemption: No Furnace exemption: No Used oil fuel burner: No Used oil processor: No User oil refiner: No Used oil fuel marketer to burner: No Used oil Specification marketer: No Used oil transfer facility: No Used oil transporter: No

D000 Waste code: Waste name: Not Defined

D001 Waste code:

IGNITABLE WASTE Waste name:

Waste code: D002

Waste name: **CORROSIVE WASTE**

Direction Distance

EDR ID Number Elevation Site Database(s) **EPA ID Number**

DUNN LABORATORIES (Continued)

1000305393

Waste code: D003

REACTIVE WASTE Waste name:

Violation Status: No violations found

FINDS:

Registry ID: 110005682190

Environmental Interest/Information System

RCRAInfo is a national information system that supports the Resource Conservation and Recovery Act (RCRA) program through the tracking of events and activities related to facilities that generate, transport, and treat, store, or dispose of hazardous waste. RCRAInfo allows RCRA program staff to track the notification, permit, compliance, and

corrective action activities required under RCRA.

RCRA NonGen / NLR 1000216102 **ALTERMAN FOODS INC** 23 SE 914 HOWELL MILL RD FINDS GAD981266273 ATLANTA, GA 30318

1/8-1/4 0.199 mi. 1050 ft.

RCRA NonGen / NLR: Relative:

Date form received by agency: 01/13/1999 Higher

Facility name: ALTERMAN FOODS INC Actual: Facility address: 914 HOWELL MILL RD 994 ft.

ATLANTA, GA 30318 GAD981266273 EPA ID:

Mailing address: HOWELL MILL RD ATLANTA, GA 30318

Contact: Not reported Contact address: Not reported

Not reported

US Contact country:

Contact telephone: Not reported Contact email: Not reported

EPA Region: 04

Facility is not located on Indian land. Additional information is not known. Land type:

Classification: Non-Generator

Description: Handler: Non-Generators do not presently generate hazardous waste

Owner/Operator Summary:

Owner/operator name: **OPERNAME** Owner/operator address: **OPERSTREET**

OPERCITY, WY 99999

Owner/operator country: Not reported Owner/operator telephone: (404) 555-1212 Legal status: Private

Owner/Operator Type: Operator Owner/Op start date: Not reported Owner/Op end date: Not reported

Owner/operator name: ALTERMAN FOODS INC Owner/operator address: **OWNERSTREET**

OWNERCITY, WY 99999

Owner/operator country: Not reported

Direction Distance

Elevation Site Database(s) EPA ID Number

ALTERMAN FOODS INC (Continued)

1000216102

EDR ID Number

Owner/operator telephone: (404) 555-1212
Legal status: Private
Owner/Operator Type: Owner
Owner/Op start date: Not reported
Owner/Op end date: Not reported

Handler Activities Summary:

U.S. importer of hazardous waste: No Mixed waste (haz. and radioactive): No Recycler of hazardous waste: No Transporter of hazardous waste: No Treater, storer or disposer of HW: No Underground injection activity: No On-site burner exemption: No Furnace exemption: No Used oil fuel burner: No Used oil processor: No User oil refiner: No Used oil fuel marketer to burner: No Used oil Specification marketer: No Used oil transfer facility: No Used oil transporter: No

Historical Generators:

Date form received by agency: 05/11/1989

Site name: ALTERMAN FOODS INC Classification: Not a generator, verified

Violation Status: No violations found

Evaluation Action Summary:

Evaluation date: 12/16/1998

Evaluation: FOCUSED COMPLIANCE INSPECTION

Area of violation:

Date achieved compliance:

Evaluation lead agency:

Not reported

State

Evaluation date: 01/25/1996

Evaluation: COMPLIANCE EVALUATION INSPECTION ON-SITE

Area of violation:

Date achieved compliance:

Evaluation lead agency:

Not reported

Not reported

State

FINDS:

Registry ID: 110005282531

Environmental Interest/Information System

RCRAInfo is a national information system that supports the Resource Conservation and Recovery Act (RCRA) program through the tracking of events and activities related to facilities that generate, transport, and treat, store, or dispose of hazardous waste. RCRAInfo allows RCRA program staff to track the notification, permit, compliance, and corrective action activities required under RCRA.

Direction Distance

Elevation Site Database(s) EPA ID Number

F24 AUTOMOTIVE SERVICE EDR US Hist Auto Stat 1009380651
East 695 EDGEHILL AVE NW N/A

695 EDGEHILL AVE NW ATLANTA, GA

1/8-1/4 0.206 mi.

1088 ft. Site 2 of 2 in cluster F

Relative: EDR Historical Auto Stations:

Higher Name: AUTOMOTIVE SERVICE

Year: 1976

Actual: Type: AUTOMOBILE REPAIRING 990 ft.

Name: AUTOMOTIVE SERVICE

Year: 1981

Type: AUTOMOBILE REPAIRING

Name: AUTOMOTIVE SERVICE

Year: 1986

Type: AUTOMOBILE REPAIRING

25 EDR US Hist Auto Stat

SE 1050 MARIETTA ST NW 1/8-1/4 ATLANTA, GA 30318

0.222 mi. 1172 ft.

Relative: EDR Historical Auto Stations:

Higher Name: RIDDICK BODY SHOP

Year: 1999

Actual: Address: 1050 MARIETTA ST NW

985 ft.

Name: RIDDICK BODY SHOP

Year: 2001

Address: 1050 MARIETTA ST NW

26 MEAD CORP UST U001491342
West 966 ASHBY ST NW Financial Assurance N/A

1/8-1/4 ATLANTA, GA 30318 0.225 mi.

0.225 mi. 1188 ft.

Relative: Facility:

Lower Facility Id: 9060046
Facility Status: Closed

 Actual:
 Facility Type:
 Industrial

 925 ft.
 District:
 PIRT 5

 Contact Id:
 7243

Owner Name: MEAD CORPORATION

Owner Address: COURTHOUSE PLAZA NORTHEAST

Owner City: DAYTON
Owner State: OH
Owner Zip: 45463

Owner City,St,Zip: DAYTON, OH 45463 Owner Telephone: 513-495-9222

Tanks:

Tank ID: 1

Status: Installed
Status Date: Not reported

EDR ID Number

1015139837

N/A

Direction Distance

EDR ID Number Elevation Site Database(s) **EPA ID Number**

MEAD CORP (Continued)

Tank ID:

Upgrade Repair Not Marked Status:

Status Date: Not reported

Tank ID:

Status: **Removed From Ground**

08/08/1989 Status Date:

Tank ID: Product1: Diesel

Not Marked/Unknown Material:

1000 Capacity: Pipe Material: Not Marked Pipe Type: Not Marked Overfill Protection: Not reported Overfill Installed: Not reported Tank Exempt From Spill: Not reported Date Spill Device Installed: Not reported

Tank ID:

Status: **Upgrade Repair Not Marked**

Status Date: Not reported

Tank ID:

Installed Status: Status Date: Not reported

Tank ID:

Removed From Ground Status:

08/08/1989 Status Date:

Tank ID: 2 Product1: Gas

Material: Not Marked/Unknown

Capacity: 5000 Pipe Material: Not Marked Pipe Type: Not Marked Overfill Protection: Not reported Overfill Installed: Not reported Tank Exempt From Spill: Not reported Date Spill Device Installed: Not reported

Tank ID: Status: Installed Status Date: Not reported

Tank ID:

Upgrade Repair Not Marked Status:

Status Date: Not reported

Tank ID:

Removed From Ground Status:

08/08/1989 Status Date:

Tank ID: 3 Product1: Gas

Material: Not Marked/Unknown U001491342

Direction Distance

Elevation Site Database(s) **EPA ID Number**

MEAD CORP (Continued) U001491342

Capacity: 5000 Pipe Material: Not Marked Pipe Type: Not Marked Overfill Protection: Not reported Overfill Installed: Not reported Tank Exempt From Spill: Not reported Date Spill Device Installed: Not reported

Tank ID:

Status: **Upgrade Repair Not Marked**

Status Date: Not reported

Tank ID:

Status: Installed Status Date: Not reported

Tank ID:

Status: **Removed From Ground**

Status Date: 08/08/1989

Tank ID:

Product1: Used Oil

Material: Not Marked/Unknown

Capacity: 1000

Pipe Material: Not Marked Pipe Type: Not Marked Overfill Protection: Yes

Overfill Installed: Not reported

Tank Exempt From Spill: Yes Date Spill Device Installed: Not reported

GA Financial Assurance 1:

Region:

Facility ID: 9060046 Financial Responsibility: Not Marked

27 AL S NORTHSIDE MOTORS WORKS AL CASH

EDR US Hist Auto Stat South **800 MARIETTA ST NW**

1/8-1/4 ATLANTA, GA

0.238 mi. 1256 ft.

EDR Historical Auto Stations: Relative:

Name: ALS NORTHSIDE MOTORS WORKS AL CASH Lower

Year:

Actual: Type: AUTOMOBILE REPAIRING & SERVICE 955 ft.

1009382844

N/A

EDR ID Number

Direction Distance

EDR ID Number Elevation Site Database(s) **EPA ID Number**

G28 SIGNAL DELIVERY SERVICE INC RCRA NonGen / NLR 1000307079

WSW 925 ASHBY ST NW FINDS GAD981223241 ATLANTA, GA 30318

1/8-1/4 0.239 mi.

1263 ft. Site 1 of 3 in cluster G

RCRA NonGen / NLR: Relative:

Date form received by agency: 05/31/2005 Lower

SIGNAL DELIVERY SERVICE INC Facility name:

Actual: Facility address: 925 ASHBY ST NW 920 ft.

ATLANTA, GA 30318 EPA ID: GAD981223241

Mailing address: ASHBY ST NW

ATLANTA, GA 30318

DON BURKETT Contact: Contact address: 925 ASHBY ST NW

ATLANTA, GA 30318

Contact country:

Contact telephone: (404) 892-9578 Contact email: Not reported

EPA Region: 04

Classification: Non-Generator

Description: Handler: Non-Generators do not presently generate hazardous waste

Owner/Operator Summary:

TERMINAL FREIGHT CO Owner/operator name:

OWNERSTREET Owner/operator address:

OWNERCITY, WY 99999

Owner/operator country: Not reported Owner/operator telephone: (404) 555-1212

Legal status: Private Owner/Operator Type: Owner Owner/Op start date: Not reported Owner/Op end date: Not reported

OPERNAME Owner/operator name: Owner/operator address: **OPERSTREET**

OPERCITY, WY 99999

Owner/operator country: Not reported Owner/operator telephone: (404) 555-1212

Legal status: Private Operator Owner/Operator Type: Owner/Op start date: Not reported Owner/Op end date: Not reported

Handler Activities Summary:

U.S. importer of hazardous waste: No Mixed waste (haz. and radioactive): No Recycler of hazardous waste: No Transporter of hazardous waste: No Treater, storer or disposer of HW: No Underground injection activity: No On-site burner exemption: No Furnace exemption: No Used oil fuel burner: No Used oil processor: No User oil refiner: No Used oil fuel marketer to burner: No

Direction Distance

EDR ID Number Elevation Site Database(s) **EPA ID Number**

SIGNAL DELIVERY SERVICE INC (Continued)

1000307079

Used oil Specification marketer: No Used oil transfer facility: No Used oil transporter: No

Waste code: D001

IGNITABLE WASTE Waste name:

Historical Generators:

Date form received by agency: 10/03/1986

Site name: SIGNAL DELIVERY SERVICE INC

Classification: Small Quantity Generator

Waste code: D001

Waste name: **IGNITABLE WASTE**

Violation Status: No violations found

FINDS:

Registry ID: 110005676401

Environmental Interest/Information System

RCRAInfo is a national information system that supports the Resource Conservation and Recovery Act (RCRA) program through the tracking of events and activities related to facilities that generate, transport, and treat, store, or dispose of hazardous waste. RCRAInfo allows RCRA

program staff to track the notification, permit, compliance, and

corrective action activities required under RCRA.

G29 925 JOSEPH LOWERY BLVD 925 JOSEPH LOWERY BLVD **WSW** 1/8-1/4 ATLANTA, GA 30318

UST Financial Assurance

0.239 mi.

1263 ft. Site 2 of 3 in cluster G

LUST: Relative:

Facility ID: 00600319 Lower

Leak ID:

Actual: Description: Confirmed Release 920 ft. Cleanup Status: NFA - No Further Action

Date Received: 06/11/1992 Project Officer: Taiwo, Michael

Facility ID: 00600319

Leak ID:

Description: Suspected Release NFA - No Further Action Cleanup Status:

Date Received: 05/15/1992 Project Officer: Taiwo, Michael

Facility ID: 00600319

Leak ID:

Description: Confirmed Release Cleanup Status: NFA - No Further Action

Date Received: 08/22/2006 Project Officer: Hall,Saquilla LUST

U003550741

N/A

Direction Distance

Elevation Site Database(s) EPA ID Number

925 JOSEPH LOWERY BLVD (Continued)

U003550741

EDR ID Number

Facility:

Facility Id: 600319
Facility Status: Closed
Facility Type: Truck/Transport

District: PIRT 5 Contact Id: 54602

Owner Name: MCN ENTERPRISES INC

Owner Address: 425 E CROSSVILLE RD SUITE 207

Owner City: ROSWELL
Owner State: GA
Owner Zip: 30075

Owner City,St,Zip: ROSWELL, GA 30075

Owner Telephone: 678-984-0824

Tanks:

Tank ID:

Status: Removed From Ground

Status Date: 06/19/1992

Tank ID: 1

Status: Installed Status Date: 01/01/1972

Tank ID: Product1: Diesel Material: Bare Steel 15000 Capacity: Pipe Material: Bare Steel Not Marked Pipe Type: Overfill Protection: Not reported Overfill Installed: Not reported Tank Exempt From Spill: Not reported Date Spill Device Installed: Not reported

Tank ID: 2

Status: Removed From Ground

Status Date: 06/19/1992

 Tank ID:
 2

 Status:
 Installed

 Status Date:
 01/01/1972

Tank ID: 2 Diesel Product1: Bare Steel Material: 15000 Capacity: Pipe Material: Bare Steel Pipe Type: Not Marked Overfill Protection: Not reported Overfill Installed: Not reported Tank Exempt From Spill: Not reported Date Spill Device Installed: Not reported

Tank ID: 3

Status: Removed From Ground

Status Date: 06/19/1992

Direction Distance

EDR ID Number Elevation Site Database(s) **EPA ID Number**

925 JOSEPH LOWERY BLVD (Continued)

Tank ID: 3

Status: Installed Status Date: 01/01/1975

Tank ID: 3 Diesel Product1: Bare Steel Material: 15000 Capacity: Pipe Material: Bare Steel Pipe Type: Not Marked Overfill Protection: Not reported Overfill Installed: Not reported Tank Exempt From Spill: Not reported Date Spill Device Installed: Not reported

Tank ID:

Status: Removed From Ground

Status Date: 06/19/1992

Tank ID: 4

Installed Status: Status Date: 01/01/1975

Tank ID: 4 Product1: Diesel Material: Bare Steel 15000 Capacity: Pipe Material: Bare Steel Not Marked Pipe Type: Overfill Protection: Not reported Overfill Installed: Not reported Tank Exempt From Spill: Not reported Date Spill Device Installed: Not reported

Tank ID:

Status: **Removed From Ground**

Status Date: 06/19/1992

Tank ID: 5 Installed Status: 01/01/1975 Status Date:

Tank ID: 5 Diesel Product1: Bare Steel Material: 15000 Capacity: Pipe Material: Bare Steel Pipe Type: Not Marked Overfill Protection: Not reported Overfill Installed: Not reported Tank Exempt From Spill: Not reported Date Spill Device Installed: Not reported

Tank ID:

Removed From Ground Status:

Status Date: 06/19/1992 U003550741

Direction Distance

EDR ID Number Elevation Site Database(s) **EPA ID Number**

925 JOSEPH LOWERY BLVD (Continued)

Tank ID:

Status: Installed Status Date: 01/01/1975

Tank ID: 6 Diesel Product1: Bare Steel Material: 15000 Capacity: Pipe Material: Bare Steel Pipe Type: Not Marked Overfill Protection: Not reported Overfill Installed: Not reported Tank Exempt From Spill: Not reported Date Spill Device Installed: Not reported

Tank ID:

Status: Removed From Ground

Status Date: 06/19/1992

Tank ID: 7

Installed Status: Status Date: 01/01/1972

Tank ID:

Used Oil Product1: Material: Bare Steel Capacity: 1500 Pipe Material: Bare Steel Pipe Type: Not Marked

Overfill Protection: Yes

Overfill Installed: Not reported

Tank Exempt From Spill: Yes

Date Spill Device Installed: Not reported

Tank ID:

Status: **Removed From Ground**

Status Date: 06/19/1992

Tank ID: 8 Installed Status: 01/01/1972 Status Date:

Tank ID: 8 Other Product1: Bare Steel Material: 7200 Capacity: Pipe Material: Bare Steel Pipe Type: Not Marked Overfill Protection: Not reported Overfill Installed: Not reported Tank Exempt From Spill: Not reported Date Spill Device Installed: Not reported

Tank ID:

Removed From Ground Status:

Status Date: 07/20/2006 U003550741

Direction Distance

EDR ID Number Elevation Site Database(s) **EPA ID Number**

925 JOSEPH LOWERY BLVD (Continued)

U003550741

Tank ID:

Installed Status: Status Date: 01/01/1997

Tank ID:

Temporarily Out Of Use Status:

01/01/1997 Status Date:

Tank ID: 9 Product1: Diesel Bare Steel Material: 10000 Capacity:

Galvanized Steel Pipe Material: Pipe Type: Not reported

Overfill Protection: No

Overfill Installed: Not reported

Tank Exempt From Spill: No

Date Spill Device Installed: Not reported

GA Financial Assurance 1:

Region: Facility ID: 600319

G.U.S.T. Trust Fund Financial Responsiblity:

G30 **PURITAN-CHURCHILL CHEMICAL CO** **RCRA NonGen / NLR** 1000264364 **US AIRS** GAD064522196

wsw 916 ASHBY ST NW 1/8-1/4 ATLANTA, GA 30377

0.243 mi.

1282 ft. Site 3 of 3 in cluster G

RCRA NonGen / NLR: Relative:

Date form received by agency: 11/19/1980 Lower

PURITAN-CHURCHILL CHEMICAL CO Facility name: 916 ASHBY ST NW

Actual: Facility address: 920 ft.

ATLANTA, GA 30377

EPA ID: GAD064522196 Mailing address: ASHBY ST NW

ATLANTA, GA 30377 DIANA WILBUR Contact:

Contact address: 916 ASHBY ST NW ATLANTA, GA 30377

Contact country: US

(216) 247-5000 Contact telephone: Contact email: Not reported

EPA Region:

Classification: Non-Generator

Handler: Non-Generators do not presently generate hazardous waste Description:

Owner/Operator Summary:

Owner/operator name: XXX

Owner/operator address: **OWNERSTREET**

OWNERCITY, WY 99999

Owner/operator country: Not reported Owner/operator telephone: (404) 555-1212 Legal status: Private Owner/Operator Type: Owner

Direction Distance

Elevation Site Database(s) EPA ID Number

PURITAN-CHURCHILL CHEMICAL CO (Continued)

1000264364

EDR ID Number

Owner/Op start date: Not reported Owner/Op end date: Not reported

Owner/operator name: OPERNAME
Owner/operator address: OPERSTREET

OPERCITY, WY 99999

Owner/operator country:

Owner/operator telephone:

Legal status:

Owner/Operator Type:

Owner/Op start date:

Owner/Op end date:

Not reported

Not reported

Not reported

Not reported

Handler Activities Summary:

U.S. importer of hazardous waste: No Mixed waste (haz. and radioactive): No Recycler of hazardous waste: No Transporter of hazardous waste: No Treater, storer or disposer of HW: No Underground injection activity: No On-site burner exemption: Nο Furnace exemption: No Used oil fuel burner: No Used oil processor: No User oil refiner: No Used oil fuel marketer to burner: No Used oil Specification marketer: No Used oil transfer facility: No Used oil transporter: No

Violation Status: No violations found

AIRS (AFS):

Airs Minor Details:

EPA plant ID: 110000357658

Plant name: PURITAN-CHURCHILL CHE

Plant address: 916 ASHBY ST NW

ATLANTA, GA 30318

County: FULTON
Region code: 04
Dunn & Bradst #: 064522196
Air quality cntrl region: 056
Sic code: 2842

Sic code desc: POLISHES AND SANITATION GOODS

North Am. industrial classf: 325612

NAIC code description: Polish and Other Sanitation Good Manufacturing

Default compliance status: IN COMPLIANCE - INSPECTION

Default classification: POTENTIAL UNCONTROLLED EMISSIONS < 100 TONS/YEAR

Govt facility: ALL OTHER FACILITIES NOT OWNED OR OPERATED BY A FEDERAL, STATE, OR

LOCAL GOVERNMENT

Current HPV: Not reported

Historical Compliance Minor Sources:

State compliance status: IN COMPLIANCE - INSPECTION

MAP FINDINGS Map ID Direction

Distance

Elevation Site Database(s) **EPA ID Number**

PURITAN-CHURCHILL CHEMICAL CO (Continued)

1000264364

EDR ID Number

Hist compliance date: 1403

SIP SOURCE Air prog code hist file:

State compliance status: IN COMPLIANCE - INSPECTION

Hist compliance date: 1401

Air prog code hist file: SIP SOURCE

State compliance status: IN COMPLIANCE - INSPECTION

Hist compliance date: 1304

Air prog code hist file: SIP SOURCE

State compliance status: IN COMPLIANCE - INSPECTION

Hist compliance date: 1302

Air prog code hist file: SIP SOURCE

State compliance status: IN COMPLIANCE - INSPECTION

Hist compliance date: 1204

SIP SOURCE Air prog code hist file:

State compliance status: IN COMPLIANCE - INSPECTION

Hist compliance date: 1203

SIP SOURCE Air prog code hist file:

State compliance status: IN COMPLIANCE - INSPECTION

Hist compliance date: 1201

SIP SOURCE Air prog code hist file:

State compliance status: IN COMPLIANCE - INSPECTION

Hist compliance date: 1402

SIP SOURCE Air prog code hist file:

State compliance status: IN COMPLIANCE - INSPECTION

Hist compliance date:

Air prog code hist file: SIP SOURCE

State compliance status: IN COMPLIANCE - INSPECTION

Hist compliance date: 1301

Air prog code hist file: SIP SOURCE

State compliance status: IN COMPLIANCE - INSPECTION

Hist compliance date: 1202

Air prog code hist file: SIP SOURCE

IN COMPLIANCE - INSPECTION State compliance status:

Hist compliance date: 1104

SIP SOURCE Air prog code hist file:

Compliance & Violation Data by Minor Sources: Air program code: SIP SOURCE Plant air program pollutant: **OTHER**

Default pollutant classification: POTENTIAL UNCONTROLLED EMISSIONS < 100 TONS/YEAR

Def. poll. compliance status: IN COMPLIANCE - INSPECTION

ATTAINMENT AREA FOR GIVEN POLLUTANT Def. attainment/non attnmnt:

Repeat violator date: Not reported Turnover compliance: Not reported

Direction Distance

EDR ID Number Elevation Site Database(s) **EPA ID Number**

H31 **WEST SIDE IRONWORKS INST CONTROL** S112089349

NNE 1085 HOWELL MILL RD. AUL N/A **BROWNFIELDS**

1/8-1/4 ATLANTA, GA 0.244 mi.

1287 ft. Site 1 of 3 in cluster H

INST CONTROL: Relative:

Non-Residential Lower Risk: Restricted Restricted:

Actual: RRS Code: 3-4

965 ft.

AUL:

UEC Id Num: 10637-1085 UEC Date: 4/30/2012 **UEC** Record Location: Bk 51150 Pg 216 Tax Parcel Id Num: 17-150-0009-013-6

Acreage: 1.574

Cap Date: 8/13/2008, 2/8/2010, 5/24

Restrictive Codes: SO, GW

BROWNFIELD:

1.57 Acreage:

Risk: Non-Residential Restricted: Restricted RRS Code: 3-4 HSI Status:

Date PPCAP Approved: Not reported Date PPCSR Approved: 07/15/2014

132 MCBRIDE S SERVICE GARAGE REAR EDR US Hist Auto Stat 1009384574

891 HOWELL MILL RD NW 1/8-1/4 ATLANTA, GA

0.245 mi.

SE

1296 ft. Site 1 of 2 in cluster I

EDR Historical Auto Stations: Relative:

MC BRIDE S SERVICE STATION Name: Higher

Year: 1932

Actual: GASOLINE AND OIL SERVICE STATIONS Type: 989 ft.

MC BRIDE B WM Name:

Year:

Type: GASOLINE AND OIL SERVICE STATIONS

Name: MC BRIDE S SERVICE GARAGE REAR

Year:

Type: AUTOMOBILE REPAIRING

MC BRIDE B WM Name:

Year:

GASOLINE AND OIL SERVICE STATIONS Type:

MC BRIDE S SERVICE GARAGE Name:

Year: 1942

Type: **AUTOMOBILE REPAIRING**

MCBRIDE S SERVICE GARAGE REAR Name:

Year: 1947

Type: AUTOMOBILE REPAIRING N/A

Direction Distance

Distance Elevation Site EDR ID Number

EDR ID Number

EPA ID Number

MCBRIDE S SERVICE GARAGE REAR (Continued)

1009384574

N/A

Name: MC BRIDE S SERVICE

Year: 1947

Type: GASOLINE AND OIL SERVICE STATIONS

Name: MC BRIDE SERVICE

Year: 1952

Type: GASOLINE STATIONS

Name: MC BRIDE S SERVICE GARAGE ROAR

Year: 1952

Type: AUTOMOBILE REPAIRING

J33 REISMAN PROPERTIES GA NON-HSI S107668174

East 10TH STREET AND WATKINS STREET

1/8-1/4 ATLANTA, GA

0.246 mi.

1301 ft. Site 1 of 2 in cluster J

Relative: NON HSI:

Lower Latitude: 33.78194

Longitude: 84.408889

Actual: Ground Water Pathway Score: 2.44

966 ft. On-Site Pathway Score: 15.00

On-Site Pathway Score: 15.00
Report Date: 11/05/2005
Additional Info: Not reported

Contamination: Methylene chloride, Barium

 I34
 DANCKAERT WOODWORKING
 LUST
 U004117079

 SE
 887-891 HOWELL MILL ROAD
 UST
 N/A

1/8-1/4 ATLANTA, GA 30318 Financial Assurance

0.247 mi.

1305 ft. Site 2 of 2 in cluster I

Relative: LUST:

Higher Facility ID: 10001404

Leak ID:

Actual: Description: Confirmed Release 989 ft. Cleanup Status: NFA - No Further Action

Date Received: 09/10/2007
Project Officer: Wallace,Ronald J

Facility:

Facility Id: 10001404
Facility Status: Closed
Facility Type: Commercial
District: PIRT 5
Contact Id: 55727

Owner Name: ROHRIG INVESTMENTS LP
Owner Address: 235 EAST PACES FERRY ROAD

Owner City: ATLANTA
Owner State: GA
Owner Zip: 30305

Owner City,St,Zip: ATLANTA, GA 30305

Owner Telephone: Not reported

Tanks:

Direction Distance

EDR ID Number Elevation Site Database(s) **EPA ID Number**

DANCKAERT WOODWORKING (Continued)

U004117079

Tank ID:

Removed From Ground Status:

Not reported Status Date:

Tank ID:

Installed Date Unknown Status:

Status Date: Not reported

Tank ID:

Product1: Not reported Material: Unknown Not reported Capacity: Pipe Material: Not reported Pipe Type: Not reported

Overfill Protection: No

Overfill Installed: Not reported

Tank Exempt From Spill: No

Date Spill Device Installed: Not reported

GA Financial Assurance 1:

Region:

Facility ID: 10001404 Financial Responsiblity: Self Insured

H35 WELCOME YEARS INC. SHWS S105048964

NNE 1115 HOWELL MILL ROAD ATLANTA, GA 30318 1/4-1/2 0.255 mi.

1346 ft. Site 2 of 3 in cluster H

SHWS: Relative: 10637 Facility Id: Lower

Arsenic-Soil; Benzene-GW; Chromium-Soil; Lead-Soil; Regulated Substances(RS):

Actual: 963 ft.

Tetrachloroethene-GW; Xylenes-GW/Soil; Barium-GW/Soil; Cadmium-Soil;

Ethylbenzene-GW/Soil; Naphthalene-GW/Soil; Toluene-GW/Soil RS Released/Threats to Health Env: This site has a known release of Lead in soil at levels exceeding the

reportable quantity. This site has limited access. The nearest

resident individual is between 301 and 1000 feet from the area affected by the release.

Status of Cleanup Activities: Cleanup activities are being conducted for source materials Soil and

groundwater

GA EPD Dir Determination Re Correction Action: The Director has determined that this site requires corrective action.

Owner Name: VLP2 LLC / c/o Patrick J. McKenna, Registered Agent

Owner Address: 221 Uncle Heinie Way NW, Room 305

Owner City, St, Zip: Atlanta, GA 30332-0207

Last Known Property Owner NAME B: Iron Works International Inc. c/o Angelo Viale, Registered Agent

Last Known Property Owner ADDRESS B: 1085 Howell Mill Road NW

Last Known Property Owner CITY B: Atlanta Last Known Property Owner STATE B: GΑ Last Known Property Owner ZIP B: 30318 Last Known Property Owner NAME C: Not reported Last Known Property Owner ADDRESS C: Not reported Last Known Property Owner CITY C: Not reported Last Known Property Owner STATE C: Not reported Last Known Property Owner ZIP C: Not reported 33 47 , 06 " N Latitude:

N/A

Direction Distance

Elevation Site Database(s) EPA ID Number

WELCOME YEARS INC. (Continued)

S105048964

EDR ID Number

Longitude: 84 24 ' 38 " W

H36 UPS TRUCK LEASING RCRA NonGen / NLR 1000507591

NNE 1115 HOWELL MILL RD FINDS GAD984304691

1/4-1/2 ATLANTA, GA 30318 LUST 0.255 mi. UST

1346 ft. Site 3 of 3 in cluster H VCP Financial Assurance

Relative:

Lower RCRA NonGen / NLR:

Date form received by agency: 05/31/2005

Actual: UPS TRUCK

Actual:Facility name:UPS TRUCK LEASING963 ft.Facility address:1115 HOWELL MILL RD

ATLANTA, GA 30318

EPA ID: GAD984304691
Mailing address: HOWELL MILL RD

ATLANTA, GA 30318

Contact: LARRY STALLNAKER
Contact address: 1115 HOWELL MILL RD
ATLANTA, GA 30318

Contact country: US

Contact telephone: (404) 691-7600 Contact email: Not reported

EPA Region: 04

Classification: Non-Generator

Description: Handler: Non-Generators do not presently generate hazardous waste

Owner/Operator Summary:

Owner/operator name: DA TUNG TRADING COMPANY

Owner/operator address: 659 ETHEL STREET

ATLANTA, GA 30318

Owner/operator country: Not reported
Owner/operator telephone: (404) 873-2067
Legal status: Private
Owner/Operator Type: Owner
Owner/Op start date: Not reported
Owner/Op end date: Not reported

Handler Activities Summary:

U.S. importer of hazardous waste: No Mixed waste (haz. and radioactive): No Recycler of hazardous waste: Νo Transporter of hazardous waste: No Treater, storer or disposer of HW: No Underground injection activity: No On-site burner exemption: No Furnace exemption: No Used oil fuel burner: No Used oil processor: No User oil refiner: No Used oil fuel marketer to burner: No Used oil Specification marketer: Nο Used oil transfer facility: No Used oil transporter: No

. Waste code: D001

. Waste name: IGNITABLE WASTE

Direction Distance

EDR ID Number Elevation Site Database(s) **EPA ID Number**

UPS TRUCK LEASING (Continued)

1000507591

Historical Generators:

Date form received by agency: 11/21/1991

UPS TRUCK LEASING Site name: Classification: Small Quantity Generator

Waste code: D001

IGNITABLE WASTE Waste name:

Violation Status: No violations found

FINDS:

Registry ID: 110005699495

Environmental Interest/Information System

RCRAInfo is a national information system that supports the Resource Conservation and Recovery Act (RCRA) program through the tracking of events and activities related to facilities that generate, transport, and treat, store, or dispose of hazardous waste. RCRAInfo allows RCRA

program staff to track the notification, permit, compliance, and

corrective action activities required under RCRA.

LUST:

Facility ID: 00600346

Leak ID:

Description: Confirmed Release Cleanup Status: NFA - No Further Action

Date Received: 08/17/1999 Project Officer: Wallace, Ronald J

Facility:

Facility Id: 600346 Facility Status: Closed Facility Type: Truck/Transport

District: PIRT 5

Contact Id: 642

KATERANA CHAN Owner Name: PO BOX 723966 Owner Address: Owner City: ATLANTA

Owner State: GΑ Owner Zip: 31139

ATLANTA, GA 31139 Owner City, St, Zip: Owner Telephone: 404-255-7400

Tanks:

Tank ID:

Upgrade Repair Not Marked Status:

Status Date: Not reported

Tank ID:

Removed From Ground Status:

Status Date: 06/15/1999

Tank ID:

Status: Installed 05/10/1966 Status Date:

Direction Distance

EDR ID Number Elevation Site Database(s) **EPA ID Number**

UPS TRUCK LEASING (Continued)

1000507591

Tank ID: Product1: Gas Material: Bare Steel Capacity: 7000 Pipe Material: Unknown Pipe Type: Not Marked Overfill Protection: Not reported Overfill Installed: Not reported Tank Exempt From Spill: Not reported Date Spill Device Installed: Not reported

Tank ID:

Status: **Upgrade Repair Not Marked**

Status Date: Not reported

Tank ID:

Status: Removed From Ground

06/15/1999 Status Date:

2 Tank ID:

Status: Installed 05/08/1972 Status Date:

Tank ID: 2 Product1: Gas Material: **Bare Steel** 10000 Capacity: Pipe Material: Unknown Pipe Type: Not Marked Overfill Protection: Not reported Overfill Installed: Not reported Tank Exempt From Spill: Not reported Date Spill Device Installed: Not reported

Tank ID:

Status: **Upgrade Repair Not Marked**

Status Date: Not reported

Tank ID: 3

Removed From Ground Status:

06/15/1999 Status Date:

Tank ID: 3 Installed Status: 05/08/1972 Status Date:

Tank ID: 3 Product1: Gas Material: Bare Steel 10000 Capacity: Pipe Material: Unknown Pipe Type: Not Marked Overfill Protection: Not reported Overfill Installed: Not reported Tank Exempt From Spill: Not reported Date Spill Device Installed: Not reported

Direction Distance

EDR ID Number Elevation Site Database(s) **EPA ID Number**

UPS TRUCK LEASING (Continued)

Tank ID:

Status: **Upgrade Repair Not Marked**

Status Date: Not reported

Tank ID:

Removed From Ground Status:

06/15/1999 Status Date:

Tank ID:

Status: Installed 05/09/1968 Status Date:

Tank ID: 4 Product1: Diesel Bare Steel Material: 10000 Capacity: Pipe Material: Unknown Pipe Type: Not Marked Overfill Protection: Not reported Overfill Installed: Not reported Tank Exempt From Spill: Not reported Date Spill Device Installed: Not reported

Tank ID:

Upgrade Repair Not Marked Status:

Status Date: Not reported

Tank ID:

Removed From Ground Status:

06/15/1999 Status Date:

Tank ID: 5 Status: Installed Status Date: 05/08/1974

Tank ID: 5 Product1: Diesel Material: Bare Steel 10000 Capacity: Unknown Pipe Material: Not Marked Pipe Type: Overfill Protection: Not reported Overfill Installed: Not reported Tank Exempt From Spill: Not reported Date Spill Device Installed: Not reported

Tank ID:

Upgrade Repair Not Marked Status:

Status Date: Not reported

Tank ID:

Removed From Ground Status:

06/15/1999 Status Date:

Tank ID: 6

Status: Installed Status Date: 05/08/1974 1000507591

Direction Distance

EDR ID Number Elevation Site Database(s) **EPA ID Number**

UPS TRUCK LEASING (Continued)

1000507591

Tank ID: 6 Product1: Gas Bare Steel Material: 10000 Capacity: Pipe Material: Unknown Pipe Type: Not Marked Overfill Protection: Not reported Overfill Installed: Not reported Tank Exempt From Spill: Not reported Date Spill Device Installed: Not reported

VCP:

Tax Parcel Id#: 17-0150-0009-064-9, 17-0150-0009-076-3, 17-0150-0009-062-3, 17-0150-0009-061-5

Associated with HSI #: 10637 Date Of Application: 12/01/2011 VLP 2 LLC Applicant: VRP Application #: VRP969304862 Date App Stat Comm: 11/02/2012 Date App Stat2: Not reported Date 1st Prog Report: Not reported Date Progress Report Comm: Not reported Compliance Status Report Date: Not reported Compliance Status Report Date2: Not reported Application Status Date: 11/02/2012 VRP Application Date: 12/1/2011 Check List Date: Not reported

Click here for DBF VRP:

Click here for DBF Comments:

Click here for DBF Approval:

GA Financial Assurance 1:

Region: Facility ID: 600346 Financial Responsiblity: Self Insured

SWEEPING CORPORATION OF AMERICA, INC.

663 10TH STREET N.W. East 1/4-1/2 ATLANTA, GA 30318

0.265 mi.

J37

1400 ft. Site 2 of 2 in cluster J

SWF/LF: Relative: Lower Status:

Collection Operation Facility Type Description:

Not reported

Actual: Facility Mgr Name: Not reported 962 ft. Facility Mgr Addr: Not reported

Facility Mgr City/State/Zip: Not reported Facility Mgr Telephone: Not reported Incoming Waste Stream Type: Not reported PBR-060-025COL Permit Number: Operating Status: Not reported Dominion: Not reported Type: Not reported

SWF/LF

S113244834

N/A

Direction Distance

Elevation Site Database(s) EPA ID Number

SWEEPING CORPORATION OF AMERICA, INC. (Continued)

S113244834

1000423822

GAD990675118

CERC-NFRAP

EDR ID Number

Owner Name: Not reported Owner Phone: 875-7123 Mailing Address: Not reported Mailing City: Not reported Mailing State: Not reported Mailing Zip: Not reported Date Ceased Accepting Waste: Not reported PBR-060-025COL EDR Link ID: Date Closed: Not reported Post Closure Period: Not reported

38 SEITZINGER LLC-FKA SEITZINGER INC OP FAC RCRA-TSDF

38 SEITZINGER LLC-FKA SEITZINGER INC OP FAC SW 900 JOSEPH E LOWERY BLVD 1/4-1/2 ATLANTA, GA 30318

 1/4-1/2
 ATLANTA, GA 30318
 CORRACTS

 0.273 mi.
 RCRA NonGen / NLR

 1442 ft.
 US ENG CONTROLS

 Relative:
 US INST CONTROL

 SHWS

SHWS
Lower 2020 COR ACTION

Actual: RCRA-TSDF:

922 ft. Date form received by agency: 06/13/2007

Facility name: SEITZINGER LLC-FKA SEITZINGER INC OP FAC

Facility address: 900 JOSEPH E LOWERY BLVD

ATLANTA, GA 30318

EPA ID: GAD990675118

Mailing address: CUMBERLAND BLVD SE SUITE 660

ATLANTA, GA 30339

Contact: JAMES M TARATOOT

Contact address: CUMBERLAND BLVD SE SUITE 660

ATLANTA, GA 30339

Contact country: US

Contact telephone: (770) 955-1445

Contact email: JMTARATOOT@NKHOLDING.COM

EPA Region: 04

Land type: Private Classification: TSDF

Description: Handler is engaged in the treatment, storage or disposal of hazardous

waste

Classification: Non-Generator

Description: Handler: Non-Generators do not presently generate hazardous waste

Owner/Operator Summary:

Owner/operator name: DON SIMONS
Owner/operator address: ABANDONED SITE
UNKNOWN, WY 99999

Owner/operator country: Not reported
Owner/operator telephone: (404) 555-1212
Legal status: Private
Owner/Operator Type: Owner
Owner/Op start date: Not reported
Owner/Op end date: Not reported

Owner/operator name: NK HOLDINGS LLC

Owner/operator address: CUMBERLAND BLVD 2SE SUITE 660

ATLANTA, GA 30339

Owner/operator country: US

Direction Distance Elevation

nce EDR ID Number tition Site Database(s) EPA ID Number

SEITZINGER LLC-FKA SEITZINGER INC OP FAC (Continued)

1000423822

Owner/operator telephone: Not reported Legal status: Private Owner/Operator Type: Owner Owner/Op start date: 02/01/2005 Owner/Op end date: Not reported

Owner/operator name: SEITZINGER LLC
Owner/operator address: Not reported
Not reported

Owner/operator country: US

Owner/operator telephone: Not reported Legal status: Private Owner/Operator Type: Operator Owner/Op start date: 02/01/2005 Owner/Op end date: Not reported

Handler Activities Summary:

U.S. importer of hazardous waste: No Mixed waste (haz. and radioactive): No Recycler of hazardous waste: No Transporter of hazardous waste: Nο Treater, storer or disposer of HW: No Underground injection activity: No On-site burner exemption: No Furnace exemption: No Used oil fuel burner: No Used oil processor: No User oil refiner: No Used oil fuel marketer to burner: No Used oil Specification marketer: No Used oil transfer facility: Nο Used oil transporter: No

Historical Generators:

Date form received by agency: 05/01/2006

Site name: SEITZINGER LLC-FKA SEITZINGER INC OP FAC Classification: Conditionally Exempt Small Quantity Generator

. Waste code: D008 . Waste name: LEAD

Date form received by agency: 09/07/1999

Site name: SEITZINGER INC(FRMR OP LOC-900 ASHBY LTD

Classification: Not a generator, verified

Waste code: D002

Waste name: CORROSIVE WASTE

Waste code: D006
Waste name: CADMIUM

Waste code: D008
Waste name: LEAD

. Waste code: K069

. Waste name: EMISSION CONTROL DUST/SLUDGE FROM SECONDARY LEAD SMELTING.

Direction Distance Elevation

nce EDR ID Number ation Site Database(s) EPA ID Number

SEITZINGER LLC-FKA SEITZINGER INC OP FAC (Continued)

1000423822

Date form received by agency: 02/27/1992

Site name: SEITZINGER INC(FRMR OP LOC-900 ASHBY LTD

Classification: Not a generator, verified

Date form received by agency: 06/15/1990

Site name: SEITZINGER INC(FRMR OP LOC-900 ASHBY LTD

Classification: Not a generator, verified

. Waste code: D000
. Waste name: Not Defined

. Waste code: D002

Waste name: CORROSIVE WASTE

. Waste code: D006 . Waste name: CADMIUM

Waste code: D008
Waste name: LEAD

. Waste code: K069

Waste name: EMISSION CONTROL DUST/SLUDGE FROM SECONDARY LEAD SMELTING.

Date form received by agency: 02/21/1990
Site name: SEITZINGERS INC
Classification: Large Quantity Generator

Corrective Action Summary:

Event date:

Event date: 08/28/1986
Event: RFA Completed

Event date: 03/10/1988
Event: RFA Completed

 Event:
 CA772ID

 Event date:
 05/24/1988

 Event:
 CA770NG

Event date: 09/30/1988
Event: RFI Imposition

Event date: 09/30/1988 Event: CA772EP

Event date: 12/28/1990

Event: RFI Workplan Received

Event date: 05/17/1991

Event: RFI Workplan Notice Of Deficiency Issued

03/29/1988

Event date: 08/12/1991

Event: Date For Public Notice On Proposed Remedy

Event date: 09/30/1991

Event: Corrective Measures Design Approved

Direction Distance Elevation

ce EDR ID Number ion Site Database(s) EPA ID Number

SEITZINGER LLC-FKA SEITZINGER INC OP FAC (Continued)

1000423822

Event date: 09/30/1991

Event: Date For Remedy Selection (CM Imposed)

Event date: 11/08/1991

Event: CA Prioritization, Facility or area was assigned a medium corrective

action priority.

Event date: 03/20/1992

Event: Stabilization Measures Evaluation, This facility is not amenable to

stabilization activity at the present time for reasons other than 1it appears to be technically infeasible or inappropriate (NF) or 2there is a lack of technical information (IN). Reasons for this conclusion may be the status of closure at the facility, the degree of risk, timing considerations, the status of corrective action work at

the facility, or other administrative considerations.

Event date: 08/23/1993

Event: Stabilization Measures Implemented

Event date: 08/23/1993

Event: Stabilization Measures Evaluation, This facility is amenable to

stabilization activity based on the status of corrective action work

at the facility, technical factors, the degree of risk, timing considerations and administrative considerations.

08/23/1993

Event: CA226YB

Event date:

Event date: 07/01/1994 Event: CA772ID

Event date: 09/02/1997

Event: Current Human Exposures under Control, Current human exposures are NOT

under control.

Event date: 09/02/1997

Event: Igration of Contaminated Groundwater under Control, Unacceptable

migration of contaminated groundwater is observed or expected.

Event date: 06/10/2002

Event: Corrective Measures Design Approved

Event date: 06/10/2002

Event: CMI Workplan Approved

Event date: 06/10/2002

Event: Date For Remedy Selection (CM Imposed)

Event date: 12/23/2003 Event: CA624

Event date: 02/17/2004 Event: CA645

Event date: 03/10/2004 Event: CA631 Map ID MAP FINDINGS
Direction

Distance Elevation

Site Database(s) EPA ID Number

SEITZINGER LLC-FKA SEITZINGER INC OP FAC (Continued)

1000423822

EDR ID Number

Event date: 11/04/2004 Event: CAX550H

Event date: 09/12/2005 Event: CA931

Event date: 10/14/2005

Event: Current Human Exposures under Control, Yes, Current Human Exposures

Under Control has been verified. Based on a review of information contained in the EI determination, current human exposures are expected to be under control at the facility under current and reasonably expected conditions. This determination will be re-evaluated when the Agency/State becomes aware of significant

changes at the facility.

Event date: 10/14/2005

Event: Igration of Contaminated Groundwater under Control, Yes, Migration of

Contaminated Groundwater Under Control has been verified. Based on a review of information contained in the EI determination, it has been determined that migration of contaminated groundwater is under control at the facility. Specifically, this determination indicates that the migration of contaminated groundwater is under control, and that monitoring will be conducted to confirm that contaminated groundwater remains within the existing area of contaminated groundwater. This determination will be re-evaluated when the Agency becomes aware of

significant changes at the facility.

Event date: 04/18/2006 Event: CA550RC

Event date: 08/07/2006 Event: CA931

Event date: 08/09/2006 Event: CA931

Event date: 07/23/2007 Event: CA931

Event date: 08/22/2007 Event: CA932

Event date: 01/09/2008 Event: CA931

Event date: 07/09/2008 Event: CA931

Event date: 12/15/2008 Event: CA931

Event date: 01/23/2009 Event: CA932

Event date: 02/20/2009

Event: CMS Workplan Received

Direction Distance Elevation

ance EDR ID Number ation Site Database(s) EPA ID Number

SEITZINGER LLC-FKA SEITZINGER INC OP FAC (Continued)

1000423822

Event date: 04/16/2009

Event: CMS Workplan Modification Requested By Agency

Event date: 07/27/2010 Event: SF931

Event date: 08/16/2010 Event: SF932

Event date: 08/03/2012 Event: SF931

Event date: 11/06/2012 Event: SF931

Event date: 12/07/2012 Event: SF932

Event date: 02/08/2013 Event: SF260

Event date: 06/03/2013 Event: SF270

Event date: Not reported

Event: RFI Supplemental Information Requested By Agency

Facility Has Received Notices of Violations:

Regulation violated: SR - 391-3-11-.08(262.11)
Area of violation: Generators - General

Date violation determined: 09/06/2000
Date achieved compliance: 11/22/2000
Violation lead agency: State

Enforcement action: Not reported Not reported Enforcement action date: Enf. disposition status: Not reported Enf. disp. status date: Not reported Enforcement lead agency: Not reported Proposed penalty amount: Not reported Final penalty amount: Not reported Paid penalty amount: Not reported

Regulation violated: SR - 12-8-71(b)

Area of violation: Generators - Pre-transport

Date violation determined: 12/18/1998
Date achieved compliance: 07/16/1999
Violation lead agency: State

Enforcement action: INITIAL 3008(A) COMPLIANCE

Enforcement action date: 02/23/1999
Enf. disposition status: Not reported
Enf. disp. status date: Not reported
Enforcement lead agency: State
Proposed penalty amount: Not reported
Final penalty amount: Not reported
Paid penalty amount: Not reported

Regulation violated: SR - 12-8-71(b)

Direction Distance Elevation

ion Site Database(s) EPA ID Number

SEITZINGER LLC-FKA SEITZINGER INC OP FAC (Continued)

1000423822

EDR ID Number

Area of violation: Generators - Pre-transport

Date violation determined: 12/18/1998
Date achieved compliance: 07/16/1999
Violation lead agency: State

Enforcement action: FINAL 3008(A) COMPLIANCE ORDER

Enforcement action date: 07/16/1999
Enf. disposition status: Not reported
Enf. disp. status date: Not reported
Enforcement lead agency: Proposed penalty amount: Not reported
Final penalty amount: Not reported
Paid penalty amount: Not reported

Regulation violated: SR - 12-8-71(b)

Area of violation: Generators - Pre-transport

Date violation determined: 12/18/1998
Date achieved compliance: 07/16/1999
Violation lead agency: State

Enforcement action: INITIAL 3008(A) COMPLIANCE

Enforcement action date: 12/18/1998
Enf. disposition status: Not reported
Enf. disp. status date: Not reported
Enforcement lead agency: State
Proposed penalty amount: Not reported
Final penalty amount: Not reported
Paid penalty amount: Not reported

Regulation violated: SR - PERMIT COND.II.B.3.
Area of violation: TSD - Closure/Post-Closure

Date violation determined: 05/31/1994
Date achieved compliance: 07/16/1999
Violation lead agency: State

Enforcement action: FINAL 3008(A) COMPLIANCE ORDER

Enforcement action date: 07/16/1999
Enf. disposition status: Not reported
Enf. disp. status date: Not reported
Enforcement lead agency: State
Proposed penalty amount: Not reported
Final penalty amount: Not reported
Paid penalty amount: Not reported

Regulation violated: SR - PERMIT CONDITION I.B.II
Area of violation: TSD - General Facility Standards

Date violation determined: 05/31/1994
Date achieved compliance: 07/16/1999
Violation lead agency: State

Enforcement action: WRITTEN INFORMAL

Enforcement action date: 05/31/1994
Enf. disposition status: Not reported
Enf. disp. status date: Not reported
Enforcement lead agency: State
Proposed penalty amount: Not reported
Final penalty amount: Not reported
Paid penalty amount: Not reported

Regulation violated: SR - PERMIT COND II.B.4.d
Area of violation: TSD - General Facility Standards

Direction Distance

Elevation Site Database(s) EPA ID Number

SEITZINGER LLC-FKA SEITZINGER INC OP FAC (Continued)

1000423822

EDR ID Number

Date violation determined: 05/31/1994
Date achieved compliance: 07/16/1999
Violation lead agency: State

Enforcement action: FINAL 3008(A) COMPLIANCE ORDER

Enforcement action date: 07/16/1999
Enf. disposition status: Not reported Enf. disp. status date: Not reported Enforcement lead agency: State
Proposed penalty amount: Not reported Paid penalty amount: Not reported Not reported

Regulation violated: SR - 262.11

Area of violation: Generators - General

Date violation determined: 05/31/1994
Date achieved compliance: 07/16/1999
Violation lead agency: State

Enforcement action: WRITTEN INFORMAL

Enforcement action date: 05/31/1994
Enf. disposition status: Not reported
Enf. disp. status date: Not reported
Enforcement lead agency: State

Proposed penalty amount: Not reported Final penalty amount: Not reported Paid penalty amount: Not reported

Regulation violated: SR - PERMIT COND II.B.4.d
Area of violation: TSD - General Facility Standards

Date violation determined: 05/31/1994
Date achieved compliance: 07/16/1999
Violation lead agency: State

Enforcement action: WRITTEN INFORMAL

Enforcement action date: 05/31/1994
Enf. disposition status: Not reported
Enf. disp. status date: Not reported
Enforcement lead agency: State
Proposed penalty amount: Not reported
Final penalty amount: Not reported
Paid penalty amount: Not reported

Regulation violated: SR - PERMIT COND.II.B.4C &264.15(d)
Area of violation: TSD - General Facility Standards

Date violation determined: 05/31/1994
Date achieved compliance: 07/16/1999
Violation lead agency: State

Enforcement action: FINAL 3008(A) COMPLIANCE ORDER

Enforcement action date: 07/16/1999
Enf. disposition status: Not reported
Enf. disp. status date: Not reported
Enforcement lead agency: State
Proposed penalty amount: Not reported

Final penalty amount: Not reported Paid penalty amount: Not reported Not reported

Regulation violated: SR - PERMIT COND. II.C.4. (c)
Area of violation: TSD IS-Ground-Water Monitoring

Date violation determined: 05/31/1994

Direction Distance

Elevation Site Database(s) EPA ID Number

SEITZINGER LLC-FKA SEITZINGER INC OP FAC (Continued)

1000423822

EDR ID Number

Date achieved compliance: 07/16/1999 Violation lead agency: State

Enforcement action: FINAL 3008(A) COMPLIANCE ORDER

Enforcement action date: 07/16/1999
Enf. disposition status: Not reported
Enf. disp. status date: Not reported
Enforcement lead agency: State
Proposed penalty amount: Not reported
Final penalty amount: Not reported
Paid penalty amount: Not reported

Regulation violated: SR - PERMIT COND. II.C.4. (c)
Area of violation: TSD IS-Ground-Water Monitoring

Date violation determined: 05/31/1994
Date achieved compliance: 07/16/1999
Violation lead agency: State

Enforcement action: WRITTEN INFORMAL

Enforcement action date: 05/31/1994
Enf. disposition status: Not reported
Enf. disp. status date: Not reported
Enforcement lead agency: State

Proposed penalty amount: Not reported Final penalty amount: Not reported Paid penalty amount: Not reported

Regulation violated: SR - PERMIT COND.II.B.3.
Area of violation: TSD - Closure/Post-Closure

Date violation determined: 05/31/1994
Date achieved compliance: 07/16/1999
Violation lead agency: State

Enforcement action: WRITTEN INFORMAL

Enforcement action date: 05/31/1994
Enf. disposition status: Not reported
Enf. disp. status date: Not reported
Enforcement lead agency: State
Proposed penalty amount: Not reported
Paid penalty amount: Not reported
Paid penalty amount: Not reported

Regulation violated: PC - PC 11.C.4.(h)

Area of violation: TSD IS-Ground-Water Monitoring

Date violation determined: 05/31/1994
Date achieved compliance: 07/16/1999
Violation lead agency: State

Enforcement action: FINAL 3008(A) COMPLIANCE ORDER

Enforcement action date: 07/16/1999
Enf. disposition status: Not reported
Enf. disp. status date: Not reported
Enforcement lead agency: State
Proposed penalty amount: Not reported
Final penalty amount: Not reported
Paid penalty amount: Not reported

Regulation violated: SR - 264.97(c)(i)

Area of violation: TSD IS-Ground-Water Monitoring

Date violation determined: 05/31/1994 Date achieved compliance: 07/16/1999

Direction Distance Elevation

n Site Database(s) EPA ID Number

SEITZINGER LLC-FKA SEITZINGER INC OP FAC (Continued)

1000423822

EDR ID Number

Violation lead agency: State

Enforcement action: FINAL 3008(A) COMPLIANCE ORDER

Enforcement action date: 07/16/1999
Enf. disposition status: Not reported
Enf. disp. status date: Not reported
Enforcement lead agency: State
Proposed penalty amount: Not reported
Final penalty amount: Not reported
Paid penalty amount: Not reported

Regulation violated: PC - PC 11.C.4.(h)

Area of violation: TSD IS-Ground-Water Monitoring

Date violation determined: 05/31/1994
Date achieved compliance: 07/16/1999
Violation lead agency: State

Enforcement action: WRITTEN INFORMAL

Enforcement action date: 05/31/1994
Enf. disposition status: Not reported
Enf. disp. status date: Not reported
Enforcement lead agency: State

Proposed penalty amount: Not reported Final penalty amount: Not reported Paid penalty amount: Not reported

Regulation violated: SR - AO EPD-HW-1015

Area of violation: TSD - Corrective Action for SWMUs

Date violation determined: 05/31/1994
Date achieved compliance: 07/16/1999
Violation lead agency: State

Enforcement action: WRITTEN INFORMAL

Enforcement action date: 05/31/1994
Enf. disposition status: Not reported
Enf. disp. status date: Not reported
Enforcement lead agency: State
Proposed penalty amount: Not reported
Final penalty amount: Not reported
Paid penalty amount: Not reported

Regulation violated: SR - PERMIT COND.II.B.4C &264.15(d)
Area of violation: TSD - General Facility Standards

Date violation determined: 05/31/1994
Date achieved compliance: 07/16/1999
Violation lead agency: State

Enforcement action: WRITTEN INFORMAL

Enforcement action date: 05/31/1994
Enf. disposition status: Not reported
Enf. disp. status date: Not reported
Enforcement lead agency: State
Proposed penalty amount: Not reported
Final penalty amount: Not reported
Paid penalty amount: Not reported

Regulation violated: SR - 264.97(c)(i)

Area of violation: TSD IS-Ground-Water Monitoring

Date violation determined: 05/31/1994
Date achieved compliance: 07/16/1999
Violation lead agency: State

Direction Distance

Elevation Site Database(s) EPA ID Number

SEITZINGER LLC-FKA SEITZINGER INC OP FAC (Continued)

1000423822

EDR ID Number

Enforcement action: WRITTEN INFORMAL

Enforcement action date: 05/31/1994
Enf. disposition status: Not reported
Enf. disp. status date: Not reported
Enforcement lead agency: State
Proposed penalty amount: Not reported
Final penalty amount: Not reported
Paid penalty amount: Not reported

Regulation violated: SR - PERMIT COND.II.C.4
Area of violation: TSD IS-Ground-Water Monitoring

Date violation determined: 05/31/1994
Date achieved compliance: 07/16/1999
Violation lead agency: State

Enforcement action: FINAL 3008(A) COMPLIANCE ORDER

Enforcement action date: 07/16/1999
Enf. disposition status: Not reported
Enf. disp. status date: Not reported
Enforcement lead agency: State

Proposed penalty amount: Not reported

Proposed penalty amount: Not reported Final penalty amount: Not reported Paid penalty amount: Not reported

Regulation violated: SR - 262.11
Area of violation: Generators - General

Date violation determined: 05/31/1994
Date achieved compliance: 07/16/1999
Violation lead agency: State

Enforcement action: FINAL 3008(A) COMPLIANCE ORDER

Enforcement action date: 07/16/1999
Enf. disposition status: Not reported
Enf. disp. status date: Not reported
Enforcement lead agency: State
Proposed penalty amount: Not reported
Final penalty amount: Not reported
Paid penalty amount: Not reported

Regulation violated: SR - AO EPD-HW-1015

Area of violation: TSD - Corrective Action for SWMUs

Date violation determined: 05/31/1994
Date achieved compliance: 07/16/1999
Violation lead agency: State

Enforcement action: FINAL 3008(A) COMPLIANCE ORDER

Enforcement action date: 07/16/1999
Enf. disposition status: Not reported
Enf. disp. status date: Not reported
Enforcement lead agency: State

Proposed penalty amount: Not reported Final penalty amount: Not reported Paid penalty amount: Not reported

Regulation violated: SR - 264.15(b)(1)

Area of violation: TSD - General Facility Standards

Date violation determined: 05/31/1994
Date achieved compliance: 07/16/1999
Violation lead agency: State

Enforcement action: FINAL 3008(A) COMPLIANCE ORDER

Direction Distance Elevation

evation Site Database(s) EPA ID Number

SEITZINGER LLC-FKA SEITZINGER INC OP FAC (Continued)

1000423822

EDR ID Number

Enforcement action date: 07/16/1999
Enf. disposition status: Not reported
Enf. disp. status date: Not reported
Enforcement lead agency: State
Proposed penalty amount: Not reported
Final penalty amount: Not reported
Paid penalty amount: Not reported

Regulation violated: SR - 264.15(b)(1)

Area of violation: TSD - General Facility Standards

Date violation determined: 05/31/1994
Date achieved compliance: 07/16/1999
Violation lead agency: State

Enforcement action: WRITTEN INFORMAL

Enforcement action date: 05/31/1994
Enf. disposition status: Not reported
Enf. disp. status date: Not reported
Enforcement lead agency: State
Proposed penalty amount: Not reported
Final penalty amount: Not reported
Paid penalty amount: Not reported

Regulation violated: SR - PERMIT CONDITION I.B.II
Area of violation: TSD - General Facility Standards

Date violation determined: 05/31/1994
Date achieved compliance: 07/16/1999
Violation lead agency: State

Enforcement action: FINAL 3008(A) COMPLIANCE ORDER

Enforcement action date: 07/16/1999
Enf. disposition status: Not reported Not reported Enforcement lead agency: State
Proposed penalty amount: Not reported

Final penalty amount: Not reported Paid penalty amount: Not reported Not reported

Regulation violated: SR - PERMIT COND.II.A.2.
Area of violation: TSD - General Facility Standards

Date violation determined: 05/31/1994
Date achieved compliance: 07/16/1999
Violation lead agency: State

Enforcement action: WRITTEN INFORMAL

Enforcement action date: 05/31/1994
Enf. disposition status: Not reported
Enf. disp. status date: Not reported
Enforcement lead agency: State

Proposed penalty amount:
Final penalty amount:
Paid penalty amount:
Not reported
Not reported
Not reported

Regulation violated: SR - 264.100

Area of violation: TSD IS-Ground-Water Monitoring

Date violation determined: 05/31/1994
Date achieved compliance: 07/16/1999
Violation lead agency: State

Enforcement action: WRITTEN INFORMAL

Enforcement action date: 05/31/1994

Direction Distance

Elevation Site Database(s) EPA ID Number

SEITZINGER LLC-FKA SEITZINGER INC OP FAC (Continued)

1000423822

EDR ID Number

Enf. disposition status:

Enf. disp. status date:

Enforcement lead agency:

Proposed penalty amount:

Final penalty amount:

Paid penalty amount:

Not reported

Not reported

Not reported

Not reported

Regulation violated: SR - PERMIT COND.II.A.2.
Area of violation: TSD - General Facility Standards

Date violation determined: 05/31/1994
Date achieved compliance: 07/16/1999
Violation lead agency: State

Enforcement action: FINAL 3008(A) COMPLIANCE ORDER

Enforcement action date: 07/16/1999
Enf. disposition status: Not reported
Enf. disp. status date: Not reported
Enforcement lead agency: State
Proposed penalty amount: Not reported
Final penalty amount: Not reported
Paid penalty amount: Not reported

Regulation violated: SR - PERMIT COND.II.C.4
Area of violation: TSD IS-Ground-Water Monitoring

Date violation determined: 05/31/1994
Date achieved compliance: 07/16/1999
Violation lead agency: State

Enforcement action: WRITTEN INFORMAL

Enforcement action date: 05/31/1994
Enf. disposition status: Not reported
Enf. disp. status date: Not reported
Enforcement lead agency: State
Proposed penalty amount: Not reported
Final penalty amount: Not reported
Paid penalty amount: Not reported

Regulation violated: SR - 264.100

Area of violation: TSD IS-Ground-Water Monitoring

Date violation determined: 05/31/1994
Date achieved compliance: 07/16/1999
Violation lead agency: State

Enforcement action: FINAL 3008(A) COMPLIANCE ORDER

Enforcement action date: 07/16/1999
Enf. disposition status: Not reported
Enf. disp. status date: Not reported
Enforcement lead agency: State

Proposed penalty amount: Not reported Final penalty amount: Not reported Paid penalty amount: Not reported

Regulation violated: SR - 264.73(g)

Area of violation: TSD IS-Ground-Water Monitoring

Date violation determined: 08/06/1993
Date achieved compliance: 10/20/1993
Violation lead agency: State

Enforcement action: WRITTEN INFORMAL

Enforcement action date: 08/11/1993 Enf. disposition status: Not reported

Direction Distance

EDR ID Number Elevation Site **EPA ID Number** Database(s)

SEITZINGER LLC-FKA SEITZINGER INC OP FAC (Continued)

1000423822

Enf. disp. status date: Not reported Enforcement lead agency: State Proposed penalty amount: Not reported Final penalty amount: Not reported Paid penalty amount: Not reported

Regulation violated: SR - 264.100(e)

TSD IS-Ground-Water Monitoring Area of violation:

08/06/1993 Date violation determined: Date achieved compliance: 10/20/1993 Violation lead agency: State

INITIAL CIVIL JUDICIAL ACTION FOR COMPLIANCE AND/OR MONETARY PENALTY Enforcement action:

Enforcement action date: 10/20/1993 Enf. disposition status: Not reported Enf. disp. status date: Not reported Enforcement lead agency: State Proposed penalty amount: Not reported Final penalty amount: Not reported Paid penalty amount: Not reported

Regulation violated: SR - PERMIT COND.II.C.4.(d) Area of violation: TSD IS-Ground-Water Monitoring

Date violation determined: 08/06/1993 Date achieved compliance: 10/20/1993 Violation lead agency: State

WRITTEN INFORMAL Enforcement action:

Enforcement action date: 08/11/1993 Enf. disposition status: Not reported Enf. disp. status date: Not reported Enforcement lead agency: State Proposed penalty amount: Not reported Final penalty amount: Not reported Paid penalty amount: Not reported

Regulation violated: SR - 264.99(e)

TSD IS-Ground-Water Monitoring Area of violation:

08/06/1993 Date violation determined: Date achieved compliance: 10/20/1993 Violation lead agency: State

INITIAL CIVIL JUDICIAL ACTION FOR COMPLIANCE AND/OR MONETARY PENALTY Enforcement action:

Enforcement action date: 10/20/1993 Enf. disposition status: Not reported Enf. disp. status date: Not reported Enforcement lead agency: State Proposed penalty amount: Not reported Final penalty amount: Not reported Paid penalty amount: Not reported

Regulation violated: SR - 264.100(e)

TSD IS-Ground-Water Monitoring Area of violation:

Date violation determined: 08/06/1993 Date achieved compliance: 10/20/1993 Violation lead agency: State

Enforcement action: WRITTEN INFORMAL

Enforcement action date: 08/11/1993 Enf. disposition status: Not reported Enf. disp. status date: Not reported

Direction Distance

Elevation Site Database(s) EPA ID Number

SEITZINGER LLC-FKA SEITZINGER INC OP FAC (Continued)

1000423822

EDR ID Number

Enforcement lead agency: State
Proposed penalty amount: Not reported
Final penalty amount: Not reported
Paid penalty amount: Not reported

Regulation violated: SR - 264.97(c)i

Area of violation: TSD IS-Ground-Water Monitoring

Date violation determined: 08/06/1993
Date achieved compliance: 10/20/1993
Violation lead agency: State

Enforcement action: INITIAL CIVIL JUDICIAL ACTION FOR COMPLIANCE AND/OR MONETARY PENALTY

Enforcement action date: 10/20/1993
Enf. disposition status: Not reported
Enf. disp. status date: Not reported
Enforcement lead agency: Proposed penalty amount: Final penalty amount: Not reported
Paid penalty amount: Not reported

Regulation violated: SR - 264.73(g)

Area of violation: TSD IS-Ground-Water Monitoring

Date violation determined: 08/06/1993
Date achieved compliance: 10/20/1993

Violation lead agency: State

Enforcement action: INITIAL CIVIL JUDICIAL ACTION FOR COMPLIANCE AND/OR MONETARY PENALTY

Enforcement action date: 10/20/1993
Enf. disposition status: Not reported
Enf. disp. status date: Not reported
Enforcement lead agency: State
Proposed penalty amount: Not reported
Final penalty amount: Not reported
Paid penalty amount: Not reported

Regulation violated: SR - 264.97(c)i

Area of violation: TSD IS-Ground-Water Monitoring

Date violation determined: 08/06/1993
Date achieved compliance: 10/20/1993
Violation lead agency: State

Enforcement action: WRITTEN INFORMAL

Enforcement action date: 08/11/1993
Enf. disposition status: Not reported
Enf. disp. status date: Not reported
Enforcement lead agency: State
Proposed penalty amount: Not reported
Final penalty amount: Not reported
Paid penalty amount: Not reported

Regulation violated: SR - PERMIT COND.II.C.4.(d)
Area of violation: TSD IS-Ground-Water Monitoring

Date violation determined: 08/06/1993
Date achieved compliance: 10/20/1993
Violation lead agency: State

Enforcement action: INITIAL CIVIL JUDICIAL ACTION FOR COMPLIANCE AND/OR MONETARY PENALTY

Enforcement action date: 10/20/1993
Enf. disposition status: Not reported
Enf. disp. status date: Not reported
Enforcement lead agency: State

Direction Distance

Elevation Site Database(s) EPA ID Number

SEITZINGER LLC-FKA SEITZINGER INC OP FAC (Continued)

1000423822

EDR ID Number

Proposed penalty amount: Not reported Final penalty amount: Not reported Paid penalty amount: Not reported

Regulation violated: SR - PERMIT COND.II.C.4(c)
Area of violation: TSD IS-Ground-Water Monitoring

Date violation determined: 08/06/1993
Date achieved compliance: 10/20/1993
Violation lead agency: State

Enforcement action: WRITTEN INFORMAL

Enforcement action date: 08/11/1993
Enf. disposition status: Not reported
Enf. disp. status date: Not reported
Enforcement lead agency: State
Proposed penalty amount: Not reported
Final penalty amount: Not reported
Paid penalty amount: Not reported

Regulation violated: SR - PERMIT COND.II.C.4(c)
Area of violation: TSD IS-Ground-Water Monitoring

Date violation determined: 08/06/1993
Date achieved compliance: 10/20/1993
Violation lead agency: State

Enforcement action: INITIAL CIVIL JUDICIAL ACTION FOR COMPLIANCE AND/OR MONETARY PENALTY

Enforcement action date: 10/20/1993
Enf. disposition status: Not reported
Enf. disp. status date: Not reported
Enforcement lead agency: State
Proposed penalty amount: Not reported
Final penalty amount: Not reported
Paid penalty amount: Not reported

Regulation violated: SR - 264.99(e)

Area of violation: TSD IS-Ground-Water Monitoring

Date violation determined: 08/06/1993
Date achieved compliance: 10/20/1993
Violation lead agency: State

Enforcement action: WRITTEN INFORMAL

Enforcement action date: 08/11/1993
Enf. disposition status: Not reported
Enf. disp. status date: Not reported
Enforcement lead agency: State
Proposed penalty amount: Not reported
Final penalty amount: Not reported
Paid penalty amount: Not reported

Regulation violated: Not reported

Area of violation: TSD - Financial Requirements

Date violation determined: 06/28/1993
Date achieved compliance: 10/20/1993
Violation lead agency: State

Enforcement action: INITIAL CIVIL JUDICIAL ACTION FOR COMPLIANCE AND/OR MONETARY PENALTY

Enforcement action date: 10/20/1993
Enf. disposition status: Not reported
Enf. disp. status date: Not reported
Enforcement lead agency: State
Proposed penalty amount: Not reported

Direction Distance

EDR ID Number Elevation Site **EPA ID Number** Database(s)

SEITZINGER LLC-FKA SEITZINGER INC OP FAC (Continued)

1000423822

Final penalty amount: Not reported Paid penalty amount: Not reported

Regulation violated: Not reported

Area of violation: TSD - Landfill Standards

06/28/1993 Date violation determined: Date achieved compliance: 10/20/1993 Violation lead agency: State

INITIAL CIVIL JUDICIAL ACTION FOR COMPLIANCE AND/OR MONETARY PENALTY Enforcement action:

Enforcement action date: 10/20/1993 Enf. disposition status: Not reported Enf. disp. status date: Not reported Enforcement lead agency: State Proposed penalty amount: Not reported Final penalty amount: Not reported Paid penalty amount: Not reported

Regulation violated: Not reported Area of violation: Permits - Application

Date violation determined: 06/28/1993 Date achieved compliance: 10/20/1993 Violation lead agency: State

INITIAL CIVIL JUDICIAL ACTION FOR COMPLIANCE AND/OR MONETARY PENALTY Enforcement action:

Enforcement action date: 10/20/1993 Enf. disposition status: Not reported Enf. disp. status date: Not reported Enforcement lead agency: State Proposed penalty amount: Not reported Final penalty amount: Not reported Paid penalty amount: Not reported

Regulation violated: Not reported

Area of violation: TSD - General Facility Standards

Date violation determined: 06/28/1993 Date achieved compliance: 10/20/1993 Violation lead agency: State

INITIAL CIVIL JUDICIAL ACTION FOR COMPLIANCE AND/OR MONETARY PENALTY Enforcement action:

Enforcement action date: 10/20/1993 Enf. disposition status: Not reported Enf. disp. status date: Not reported Enforcement lead agency: State Proposed penalty amount: Not reported Final penalty amount: Not reported Paid penalty amount: Not reported

Regulation violated: Not reported Area of violation: Permits - Application

Date violation determined: 06/28/1993 Date achieved compliance: 10/20/1993 Violation lead agency: State

WRITTEN INFORMAL Enforcement action:

Enforcement action date: 07/19/1993 Enf. disposition status: Not reported Enf. disp. status date: Not reported Enforcement lead agency: State Not reported Proposed penalty amount: Final penalty amount: Not reported Map ID MAP FINDINGS
Direction

Distance Elevation

ion Site Database(s) EPA ID Number

SEITZINGER LLC-FKA SEITZINGER INC OP FAC (Continued)

1000423822

EDR ID Number

Paid penalty amount: Not reported

Regulation violated: Not reported

Area of violation: TSD - Financial Requirements

Date violation determined: 06/28/1993
Date achieved compliance: 10/20/1993
Violation lead agency: State

Enforcement action: WRITTEN INFORMAL

Enforcement action date: 07/19/1993
Enf. disposition status: Not reported
Enf. disp. status date: Not reported
Enforcement lead agency: State
Proposed penalty amount: Not reported
Final penalty amount: Not reported
Paid penalty amount: Not reported

Regulation violated: Not reported

Area of violation: TSD - General Facility Standards

Date violation determined: 06/28/1993
Date achieved compliance: 10/20/1993
Violation lead agency: State

Enforcement action: WRITTEN INFORMAL

Enforcement action date: 07/19/1993
Enf. disposition status: Not reported
Enf. disp. status date: Not reported
Enforcement lead agency: State
Proposed penalty amount: Not reported
Final penalty amount: Not reported
Paid penalty amount: Not reported

Regulation violated: Not reported

Area of violation: TSD - Landfill Standards

Date violation determined: 06/28/1993
Date achieved compliance: 10/20/1993
Violation lead agency: State

Enforcement action: WRITTEN INFORMAL Enforcement action date: 07/19/1993

Enf. disposition status:

Enf. disp. status date:

Enforcement lead agency:

Proposed penalty amount:

Final penalty amount:

Not reported

Regulation violated: Not reported

Area of violation: TSD - Closure/Post-Closure

Date violation determined: 06/28/1993
Date achieved compliance: 10/20/1993
Violation lead agency: State

Enforcement action: WRITTEN INFORMAL

Enforcement action date: 07/19/1993
Enf. disposition status: Not reported
Enf. disp. status date: Not reported
Enforcement lead agency: State
Proposed penalty amount: Not reported
Final penalty amount: Not reported
Paid penalty amount: Not reported

Direction Distance

Elevation Site Database(s) EPA ID Number

SEITZINGER LLC-FKA SEITZINGER INC OP FAC (Continued)

1000423822

EDR ID Number

Regulation violated: Not reported

Area of violation: TSD - Closure/Post-Closure

Date violation determined: 06/28/1993
Date achieved compliance: 10/20/1993
Violation lead agency: State

Enforcement action: INITIAL CIVIL JUDICIAL ACTION FOR COMPLIANCE AND/OR MONETARY PENALTY

Enforcement action date: 10/20/1993
Enf. disposition status: Not reported
Enf. disp. status date: Not reported
Enforcement lead agency: State
Proposed penalty amount: Not reported
Final penalty amount: Not reported
Paid penalty amount: Not reported

Regulation violated: SR - VIOLATION OF PERMIT CONDITIONS
Area of violation: Formal Enforcement Agreement or Order

Date violation determined: 08/01/1992
Date achieved compliance: 10/20/1993
Violation lead agency: State

Enforcement action: INITIAL CIVIL JUDICIAL ACTION FOR COMPLIANCE AND/OR MONETARY PENALTY

Enforcement action date: 10/20/1993
Enf. disposition status: Not reported
Enf. disp. status date: Not reported
Enforcement lead agency: State
Proposed penalty amount: Not reported
Final penalty amount: Not reported
Paid penalty amount: Not reported

Regulation violated: SR - VIOL OF SCHEDULE ON CA PLAN Area of violation: TSD - Corrective Action for SWMUs

Date violation determined: 08/01/1992
Date achieved compliance: 10/20/1993
Violation lead agency: State

Enforcement action: INITIAL 3008(A) COMPLIANCE

Enforcement action date: 08/12/1992
Enf. disposition status: Not reported
Enf. disp. status date: Not reported
Enforcement lead agency: State
Proposed penalty amount: Not reported
Final penalty amount: Not reported
Paid penalty amount: Not reported

Regulation violated: SR - VIOLATION OF PERMIT CONDITIONS
Area of violation: Formal Enforcement Agreement or Order

Date violation determined: 08/01/1992
Date achieved compliance: 10/20/1993
Violation lead agency: State

Enforcement action: INITIAL 3008(A) COMPLIANCE

Enforcement action date: 08/12/1992
Enf. disposition status: Not reported
Enf. disp. status date: Not reported
Enforcement lead agency: State
Proposed penalty amount: Not reported
Final penalty amount: Not reported
Paid penalty amount: Not reported

Regulation violated: SR - VIOL OF SCHEDULE ON CA PLAN

Direction Distance

EDR ID Number Elevation Site Database(s) **EPA ID Number**

SEITZINGER LLC-FKA SEITZINGER INC OP FAC (Continued)

1000423822

Area of violation: TSD - Corrective Action for SWMUs

Date violation determined: 08/01/1992 10/20/1993 Date achieved compliance: Violation lead agency: State

Enforcement action: INITIAL CIVIL JUDICIAL ACTION FOR COMPLIANCE AND/OR MONETARY PENALTY

Enforcement action date: 10/20/1993 Enf. disposition status: Not reported Enf. disp. status date: Not reported Enforcement lead agency: State Proposed penalty amount: Not reported Not reported Final penalty amount: Not reported Paid penalty amount:

Regulation violated: SR - 391-3-11-.10

Area of violation: TSD - Corrective Action for SWMUs

Date violation determined: 12/10/1991 08/12/1992 Date achieved compliance: Violation lead agency: State

Enforcement action: WRITTEN INFORMAL

Enforcement action date: 12/27/1991 Enf. disposition status: Not reported Enf. disp. status date: Not reported Enforcement lead agency: State Proposed penalty amount: Not reported Final penalty amount: Not reported Paid penalty amount: Not reported

Regulation violated: SR - 391-3-11-.10

Area of violation: TSD IS-Ground-Water Monitoring

Date violation determined: 12/10/1991 Date achieved compliance: 08/12/1992 Violation lead agency: State

Enforcement action: WRITTEN INFORMAL

Enforcement action date: 02/12/1992 Enf. disposition status: Not reported Enf. disp. status date: Not reported Enforcement lead agency: State Proposed penalty amount: Not reported Final penalty amount: Not reported Paid penalty amount: Not reported

Regulation violated: SR - 391-3-11-.10

Area of violation: TSD IS-Ground-Water Monitoring

Date violation determined: 12/10/1991 Date achieved compliance: 08/12/1992 Violation lead agency: State

WRITTEN INFORMAL Enforcement action:

Enforcement action date: 12/27/1991 Enf. disposition status: Not reported Enf. disp. status date: Not reported State Enforcement lead agency: Proposed penalty amount: Not reported Final penalty amount: Not reported Paid penalty amount: Not reported

Regulation violated: SR - 391-3-11-.10

Area of violation: TSD - Corrective Action for SWMUs

Direction Distance

Elevation Site Database(s) EPA ID Number

SEITZINGER LLC-FKA SEITZINGER INC OP FAC (Continued)

1000423822

EDR ID Number

Date violation determined: 12/10/1991
Date achieved compliance: 08/12/1992
Violation lead agency: State

Enforcement action: WRITTEN INFORMAL

Enforcement action date: 02/12/1992
Enf. disposition status: Not reported
Enf. disp. status date: Not reported
Enforcement lead agency: State
Proposed penalty amount: Not reported
Final penalty amount: Not reported
Paid penalty amount: Not reported

Regulation violated: SR - 391-3-11-.11
Area of violation: TSD - General
Date violation determined: 11/07/1991
Date achieved compliance: 08/12/1992
Violation lead agency: State

Enforcement action: WRITTEN INFORMAL

Enforcement action date: 02/12/1992
Enf. disposition status: Not reported
Enf. disp. status date: Not reported
Enforcement lead agency: State

Proposed penalty amount: Not reported Final penalty amount: Not reported Paid penalty amount: Not reported

Regulation violated: SR - 391-3-11-.05

Area of violation: TSD - Financial Requirements

Date violation determined: 11/07/1991
Date achieved compliance: 08/12/1992
Violation lead agency: State

Enforcement action: WRITTEN INFORMAL

Enforcement action date: 11/08/1991
Enf. disposition status: Not reported
Enf. disp. status date: Not reported
Enforcement lead agency: State
Proposed penalty amount: Not reported
Paid penalty amount: Not reported
Not reported

Regulation violated: SR - 391-3-11-.05

Area of violation: TSD - Financial Requirements

Date violation determined: 11/07/1991
Date achieved compliance: 08/12/1992
Violation lead agency: State

Enforcement action: WRITTEN INFORMAL

Enforcement action date: 02/12/1992
Enf. disposition status: Not reported
Enf. disp. status date: Not reported
Enforcement lead agency: State
Proposed penalty amount: Not reported

Proposed penalty amount: Not reported Final penalty amount: Not reported Paid penalty amount: Not reported

Regulation violated: SR - 391-3-11-.11
Area of violation: TSD - General
Date violation determined: 11/07/1991

MAP FINDINGS Map ID

Direction Distance

EDR ID Number Elevation Site Database(s) **EPA ID Number**

SEITZINGER LLC-FKA SEITZINGER INC OP FAC (Continued)

1000423822

Date achieved compliance: 08/12/1992 Violation lead agency: State

WRITTEN INFORMAL Enforcement action:

Enforcement action date: 11/08/1991 Enf. disposition status: Not reported Enf. disp. status date: Not reported Enforcement lead agency: State Proposed penalty amount: Not reported Final penalty amount: Not reported Paid penalty amount: Not reported

Regulation violated: FR - PERMIT

Area of violation: TSD IS-Ground-Water Monitoring

Date violation determined: 06/12/1991 Date achieved compliance: 11/14/1991 Violation lead agency: State

WRITTEN INFORMAL Enforcement action:

Enforcement action date: 02/12/1992 Enf. disposition status: Not reported Enf. disp. status date: Not reported Enforcement lead agency: State

Proposed penalty amount: Not reported Final penalty amount: Not reported Paid penalty amount: Not reported

Regulation violated: FR - PERMIT

Area of violation: TSD - Preparedness and Prevention

Date violation determined: 06/12/1991 Date achieved compliance: 08/12/1992 Violation lead agency: State

WRITTEN INFORMAL Enforcement action:

Enforcement action date: 06/18/1991 Enf. disposition status: Not reported Enf. disp. status date: Not reported Enforcement lead agency: State Proposed penalty amount: Not reported Final penalty amount: Not reported Paid penalty amount: Not reported

Regulation violated: FR - PERMIT

Area of violation: TSD - Closure/Post-Closure

Date violation determined: 06/12/1991 Date achieved compliance: 08/12/1992 Violation lead agency: State

WRITTEN INFORMAL Enforcement action:

Enforcement action date: 06/18/1991 Enf. disposition status: Not reported Enf. disp. status date: Not reported Enforcement lead agency: State Proposed penalty amount: Not reported Final penalty amount: Not reported Paid penalty amount: Not reported

FR - PERMIT Regulation violated:

Area of violation: TSD - Preparedness and Prevention

Date violation determined: 06/12/1991 Date achieved compliance: 08/12/1992

Direction Distance Elevation

ation Site Database(s) EPA ID Number

SEITZINGER LLC-FKA SEITZINGER INC OP FAC (Continued)

1000423822

EDR ID Number

Violation lead agency: State

Enforcement action: WRITTEN INFORMAL

Enforcement action date: 02/12/1992
Enf. disposition status: Not reported
Enf. disp. status date: Not reported
Enforcement lead agency: State
Proposed penalty amount: Not reported
Final penalty amount: Not reported
Paid penalty amount: Not reported

Regulation violated: FR - PERMIT

Area of violation: TSD IS-Ground-Water Monitoring

Date violation determined: 06/12/1991
Date achieved compliance: 11/14/1991
Violation lead agency: State

Enforcement action: WRITTEN INFORMAL

Enforcement action date: 06/18/1991
Enf. disposition status: Not reported
Enf. disp. status date: Not reported
Enforcement lead agency: State

Proposed penalty amount: Not reported Final penalty amount: Not reported Paid penalty amount: Not reported

Regulation violated: FR - PERMIT

Area of violation: TSD - Closure/Post-Closure

Date violation determined: 06/12/1991
Date achieved compliance: 08/12/1992
Violation lead agency: State

Enforcement action: WRITTEN INFORMAL

Enforcement action date: 02/12/1992
Enf. disposition status: Not reported
Enf. disp. status date: Not reported
Enforcement lead agency: State
Proposed penalty amount: Not reported
Final penalty amount: Not reported
Paid penalty amount: Not reported

Regulation violated: Not reported

Area of violation: TSD - Financial Requirements

Date violation determined: 06/22/1989
Date achieved compliance: 07/27/1989
Violation lead agency: State

Enforcement action: WRITTEN INFORMAL

Enforcement action date: 07/21/1989
Enf. disposition status: Not reported
Enf. disp. status date: Not reported
Enforcement lead agency: State
Proposed penalty amount: Not reported
Paid penalty amount: Not reported
Not reported

Regulation violated: Not reported

Area of violation: Formal Enforcement Agreement or Order

Date violation determined: 06/22/1989
Date achieved compliance: 07/27/1989
Violation lead agency: State

Direction Distance

Elevation Site Database(s) EPA ID Number

SEITZINGER LLC-FKA SEITZINGER INC OP FAC (Continued)

1000423822

EDR ID Number

Enforcement action: WRITTEN INFORMAL

Enforcement action date: 07/21/1989
Enf. disposition status: Not reported
Enf. disp. status date: Not reported
Enforcement lead agency: State
Proposed penalty amount: Not reported
Final penalty amount: Not reported
Paid penalty amount: Not reported

Regulation violated: Not reported

Area of violation: TSD - Financial Requirements

Date violation determined: 06/01/1988
Date achieved compliance: 07/27/1989
Violation lead agency: State

Enforcement action: FINAL 3008(A) COMPLIANCE ORDER

Enforcement action date: 09/30/1988
Enf. disposition status: Not reported
Enf. disp. status date: Not reported
Enforcement lead agency: State
Proposed penalty amount: Not reported

Proposed penalty amount: Not reported Not reported Not reported Not reported Not reported Not reported Not reported

Regulation violated: Not reported

Area of violation: TSD - Financial Requirements

Date violation determined: 06/01/1988
Date achieved compliance: 07/27/1989
Violation lead agency: State

Enforcement action: INITIAL 3008(A) COMPLIANCE

Enforcement action date: 06/24/1988
Enf. disposition status: Not reported
Enf. disp. status date: Not reported
Enforcement lead agency: State
Proposed penalty amount: Not reported
Final penalty amount: Not reported
Paid penalty amount: Not reported

Regulation violated: Not reported

Area of violation: TSD - Financial Requirements

Date violation determined: 10/02/1987
Date achieved compliance: 03/31/1988
Violation lead agency: State

Enforcement action: WRITTEN INFORMAL

Enforcement action date: 10/08/1987
Enf. disposition status: Not reported
Enf. disp. status date: Not reported
Enforcement lead agency: State

Proposed penalty amount: Not reported Final penalty amount: Not reported Paid penalty amount: Not reported

Regulation violated: Not reported

Area of violation: Formal Enforcement Agreement or Order

Date violation determined: 09/22/1987
Date achieved compliance: 11/23/1987
Violation lead agency: State

Enforcement action: WRITTEN INFORMAL

Direction Distance Elevation

on Site Database(s) EPA ID Number

SEITZINGER LLC-FKA SEITZINGER INC OP FAC (Continued)

1000423822

EDR ID Number

Enforcement action date: 10/01/1987
Enf. disposition status: Not reported
Enf. disp. status date: Not reported
Enforcement lead agency: State
Proposed penalty amount: Not reported
Final penalty amount: Not reported
Paid penalty amount: Not reported

Regulation violated:
Area of violation:

Date violation determined:
Date achieved compliance:
Violation lead agency:

Not reported
TSD - General
08/19/1987
09/30/1987
State

Enforcement action: WRITTEN INFORMAL

Enforcement action date: 09/02/1987
Enf. disposition status: Not reported
Enf. disp. status date: Not reported
Enforcement lead agency: State
Proposed penalty amount: Not reported
Final penalty amount: Not reported

Final penalty amount:

Paid penalty amount:

Not reported

Not reported

Not reported

Area of violation:

Date violation determined:

08/12/1988 Date achieved compliance: Violation lead agency: State Enforcement action: Not reported Enforcement action date: Not reported Not reported Enf. disposition status: Enf. disp. status date: Not reported Enforcement lead agency: Not reported Proposed penalty amount: Not reported Final penalty amount: Not reported Paid penalty amount: Not reported

Regulation violated: Not reported

Area of violation: TSD - Financial Requirements

TSD - General

10/21/1985

Date violation determined: 10/21/1985 Date achieved compliance: 11/24/1987 Violation lead agency: State Enforcement action: Not reported Enforcement action date: Not reported Enf. disposition status: Not reported Not reported Enf. disp. status date: Enforcement lead agency: Not reported Proposed penalty amount: Not reported Final penalty amount: Not reported Paid penalty amount: Not reported

Regulation violated: Not reported
Area of violation: TSD - General
Date violation determined: 10/21/1985
Date achieved compliance: 11/15/1985
Violation lead agency: State

Enforcement action: WRITTEN INFORMAL

Enforcement action date: 10/21/1985

Direction Distance Elevation

vation Site Database(s) EPA ID Number

SEITZINGER LLC-FKA SEITZINGER INC OP FAC (Continued)

1000423822

EDR ID Number

Enf. disposition status:

Enf. disp. status date:

Enforcement lead agency:

Proposed penalty amount:

Final penalty amount:

Paid penalty amount:

Not reported

Not reported

Not reported

Not reported

Regulation violated: Not reported

Area of violation: TSD - Financial Requirements

Date violation determined: 08/21/1985
Date achieved compliance: 09/11/1985
Violation lead agency: State

Enforcement action: WRITTEN INFORMAL

Enforcement action date: 08/23/1985
Enf. disposition status: Not reported
Enf. disp. status date: Not reported
Enforcement lead agency: State
Proposed penalty amount: Not reported
Final penalty amount: Not reported
Paid penalty amount: Not reported

Regulation violated: Not reported

Area of violation: TSD - Financial Requirements

Date violation determined: 05/31/1985
Date achieved compliance: 11/24/1987
Violation lead agency: State

Enforcement action: WRITTEN INFORMAL

Enforcement action date: 09/16/1985
Enf. disposition status: Not reported
Enf. disp. status date: Not reported
Enforcement lead agency: State
Proposed penalty amount: Not reported
Final penalty amount: Not reported
Paid penalty amount: Not reported

Regulation violated: Not reported

Area of violation: TSD - Financial Requirements

Date violation determined: 05/31/1985
Date achieved compliance: 11/24/1987
Violation lead agency: State

Enforcement action: WRITTEN INFORMAL

Enforcement action date: 06/18/1985
Enf. disposition status: Not reported
Enf. disp. status date: Not reported
Enforcement lead agency: State

Proposed populty amount: Not reported

Proposed penalty amount: Not reported Final penalty amount: Not reported Paid penalty amount: Not reported

Regulation violated: Not reported
Area of violation: TSD - General
Date violation determined: 10/01/1984
Date achieved compliance: 07/17/1987
Violation lead agency: State

Enforcement action: WRITTEN INFORMAL

Enforcement action date: 03/29/1985 Enf. disposition status: Not reported Map ID MAP FINDINGS
Direction

Distance

Elevation Site Database(s) EPA ID Number

SEITZINGER LLC-FKA SEITZINGER INC OP FAC (Continued)

1000423822

EDR ID Number

Enf. disp. status date:

Enforcement lead agency:

Proposed penalty amount:

Final penalty amount:

Paid penalty amount:

Not reported

Not reported

Not reported

Regulation violated: Not reported
Area of violation: TSD - General
Date violation determined: 10/01/1984
Date achieved compliance: 07/17/1987
Violation lead agency: State

Enforcement action: WRITTEN INFORMAL

Enforcement action date: 07/09/1985
Enf. disposition status: Not reported
Enf. disp. status date: Not reported
Enforcement lead agency: State
Proposed penalty amount: Not reported
Final penalty amount: Not reported
Paid penalty amount: Not reported

Regulation violated: Not reported
Area of violation: TSD - General
Date violation determined: 10/01/1984
Date achieved compliance: 07/17/1987
Violation lead agency: State

Enforcement action: INITIAL 3008(A) COMPLIANCE

Enforcement action date: 03/11/1987
Enf. disposition status: Not reported
Enf. disp. status date: Not reported
Enforcement lead agency: State
Proposed penalty amount: Not reported
Final penalty amount: Not reported
Paid penalty amount: Not reported

Regulation violated:
Area of violation:
Date violation determined:
Date achieved compliance:
Violation lead agency:

Not reported
TSD - General
10/01/1984
07/17/1987
State

Enforcement action: WRITTEN INFORMAL

Enforcement action date: 03/11/1987
Enf. disposition status: Not reported
Enf. disp. status date: Not reported
Enforcement lead agency: State
Proposed penalty amount: Not reported

Proposed penalty amount: Not reported Final penalty amount: Not reported Paid penalty amount: Not reported

Regulation violated: Not reported
Area of violation: TSD - General
Date violation determined: 10/01/1984
Date achieved compliance: 07/17/1987
Violation lead agency: State

Enforcement action: FINAL 3008(A) COMPLIANCE ORDER

Enforcement action date: 07/17/1987
Enf. disposition status: Not reported
Enf. disp. status date: Not reported

Direction Distance Elevation

evation Site Database(s) EPA ID Number

SEITZINGER LLC-FKA SEITZINGER INC OP FAC (Continued)

1000423822

EDR ID Number

Enforcement lead agency: State
Proposed penalty amount: 13500
Final penalty amount: 13500
Paid penalty amount: Not reported

Regulation violated:
Area of violation:

Date violation determined:
Date achieved compliance:
Violation lead agency:

Not reported
TSD - General
10/01/1984
07/17/1987
State

Enforcement action: WRITTEN INFORMAL

Enforcement action date: 12/03/1984
Enf. disposition status: Not reported
Enf. disp. status date: Not reported
Enforcement lead agency: State
Proposed penalty amount: Not reported
Final penalty amount: Not reported
Paid penalty amount: Not reported

Regulation violated: Not reported

Area of violation: TSD - Financial Requirements

Date violation determined: 08/09/1984
Date achieved compliance: 09/24/1984

Violation lead agency: State

Enforcement action: WRITTEN INFORMAL

Enforcement action date: 08/09/1984
Enf. disposition status: Not reported
Enf. disp. status date: Not reported
Enforcement lead agency: State
Proposed penalty amount: Not reported
Final penalty amount: Not reported
Paid penalty amount: Not reported

Regulation violated: Not reported
Area of violation: TSD - General
Date violation determined: 07/20/1983
Date achieved compliance: Violation lead agency: State

Enforcement action: WRITTEN INFORMAL

Enforcement action date: 07/20/1983
Enf. disposition status: Not reported
Enf. disp. status date: Not reported
Enforcement lead agency: State
Proposed penalty amount: Not reported
Paid penalty amount: Not reported
Not reported

Regulation violated: Not reported
Area of violation: TSD - General
Date violation determined: 03/28/1983
Date achieved compliance: 04/15/1983
Violation lead agency: State

Enforcement action: WRITTEN INFORMAL

Enforcement action date: 03/28/1983
Enf. disposition status: Not reported
Enf. disp. status date: Not reported
Enforcement lead agency: State

Map ID MAP FINDINGS
Direction

Distance

Elevation Site Database(s) EPA ID Number

SEITZINGER LLC-FKA SEITZINGER INC OP FAC (Continued)

1000423822

EDR ID Number

Proposed penalty amount: Not reported Final penalty amount: Not reported Paid penalty amount: Not reported

Regulation violated: Not reported
Area of violation: TSD - General
Date violation determined: 08/06/1981
Date achieved compliance: 11/15/1984
Violation lead agency: State

Enforcement action: WRITTEN INFORMAL

Enforcement action date: 07/01/1983
Enf. disposition status: Not reported
Enf. disp. status date: Not reported
Enforcement lead agency: State
Proposed penalty amount: Not reported
Final penalty amount: Not reported
Paid penalty amount: Not reported

Regulation violated: Not reported

Area of violation: Formal Enforcement Agreement or Order

Date violation determined: 08/06/1981
Date achieved compliance: 01/17/1983
Violation lead agency: State

Enforcement action: WRITTEN INFORMAL

Enforcement action date: 07/01/1983
Enf. disposition status: Not reported
Enf. disp. status date: Not reported
Enforcement lead agency: State
Proposed penalty amount: Not reported
Final penalty amount: Not reported
Paid penalty amount: Not reported

Regulation violated: Not reported

Area of violation: TSD - Financial Requirements

Date violation determined: 08/06/1981
Date achieved compliance: 01/17/1983
Violation lead agency: State

Enforcement action: WRITTEN INFORMAL

Enforcement action date: 07/01/1983
Enf. disposition status: Not reported
Enf. disp. status date: Not reported
Enforcement lead agency: State
Proposed penalty amount: Not reported
Paid penalty amount: Not reported
Not reported
Not reported

Regulation violated: Not reported
Area of violation: TSD - General
Date violation determined: 08/06/1981
Date achieved compliance: 01/17/1983
Violation lead agency: State

Enforcement action: WRITTEN INFORMAL

Enforcement action date: 07/01/1983
Enf. disposition status: Not reported
Enf. disp. status date: Not reported
Enforcement lead agency: State
Proposed penalty amount: Not reported

Direction Distance Elevation

tion Site Database(s) EPA ID Number

SEITZINGER LLC-FKA SEITZINGER INC OP FAC (Continued)

1000423822

EDR ID Number

Final penalty amount: Not reported Paid penalty amount: Not reported

Regulation violated: Not reported

Area of violation: TSD - Closure/Post-Closure

Date violation determined: 08/06/1981
Date achieved compliance: 01/17/1983
Violation lead agency: State

Enforcement action: WRITTEN INFORMAL

Enforcement action date: 07/01/1983
Enf. disposition status: Not reported
Enf. disp. status date: Not reported
Enforcement lead agency: State
Proposed penalty amount: Not reported
Final penalty amount: Not reported
Paid penalty amount: Not reported

Regulation violated: Not reported Area of violation: TSD - General Date violation determined: 08/06/1981 Date achieved compliance: Violation lead agency: State

Enforcement action: WRITTEN INFORMAL

Enforcement action date: 06/24/1982
Enf. disposition status: Not reported
Enf. disp. status date: Not reported
Enforcement lead agency: State
Proposed penalty amount: Not reported
Final penalty amount: Not reported
Paid penalty amount: Not reported

Regulation violated: Not reported
Area of violation: TSD - General
Date violation determined: 08/06/1981
Date achieved compliance: Violation lead agency: State

Enforcement action: WRITTEN INFORMAL

Enforcement action date: 12/22/1981
Enf. disposition status: Not reported
Enf. disp. status date: Not reported
Enforcement lead agency: State
Proposed penalty amount: Not reported
Final penalty amount: Not reported
Paid penalty amount: Not reported

Evaluation Action Summary:

Evaluation date: 12/10/2010

Evaluation: FINANCIAL RECORD REVIEW

Area of violation:

Date achieved compliance:

Evaluation lead agency:

Not reported

Not reported

State

Evaluation date: 04/22/2008

Evaluation: GROUNDWATER MONITORING EVALUATION

Area of violation: Not reported Date achieved compliance: Not reported Evaluation lead agency: State

Direction Distance

Elevation Site Database(s) EPA ID Number

SEITZINGER LLC-FKA SEITZINGER INC OP FAC (Continued)

1000423822

EDR ID Number

Evaluation date: 09/24/2007

Evaluation: COMPLIANCE EVALUATION INSPECTION ON-SITE

Area of violation:

Date achieved compliance:

Evaluation lead agency:

Not reported
Not reported
State

Evaluation date: 07/24/2007

Evaluation: OPERATION AND MAINTENANCE INSPECTION

Area of violation:

Date achieved compliance:

Evaluation lead agency:

Not reported

Not reported

State

Evaluation date: 04/20/2006

Evaluation: OPERATION AND MAINTENANCE INSPECTION

Area of violation:
Date achieved compliance:
Evaluation lead agency:

Not reported
Not reported
State

Evaluation date: 04/18/2006

Evaluation: FINANCIAL RECORD REVIEW

Area of violation:

Date achieved compliance:

Evaluation lead agency:

Not reported

Not reported

State

Evaluation date: 10/12/2005

Evaluation: FINANCIAL RECORD REVIEW

Area of violation:

Date achieved compliance:

Evaluation lead agency:

Not reported
Not reported
EPA

Evaluation date: 04/19/2005

Evaluation: CORRECTIVE ACTION COMPLIANCE EVALUATION

Area of violation:

Date achieved compliance:

Evaluation lead agency:

Not reported
Not reported
State

Evaluation date: 04/19/2005

Evaluation: OPERATION AND MAINTENANCE INSPECTION

Area of violation:

Date achieved compliance:

Evaluation lead agency:

Not reported
Not reported
State

Evaluation date: 04/19/2005

Evaluation: COMPLIANCE EVALUATION INSPECTION ON-SITE

Area of violation:

Date achieved compliance:

Evaluation lead agency:

Not reported

Not reported

State

Evaluation date: 01/27/2005

Evaluation: NON-FINANCIAL RECORD REVIEW

Area of violation:

Date achieved compliance:

Evaluation lead agency:

Not reported

Not reported

State

Evaluation date: 03/11/2003

Evaluation: CORRECTIVE ACTION COMPLIANCE EVALUATION

Area of violation: Not reported

Direction Distance

Elevation Site Database(s) EPA ID Number

SEITZINGER LLC-FKA SEITZINGER INC OP FAC (Continued)

1000423822

EDR ID Number

Date achieved compliance: Not reported Evaluation lead agency: State

Evaluation date: 03/10/2003

Evaluation: CORRECTIVE ACTION COMPLIANCE EVALUATION

Area of violation:
Date achieved compliance:
Evaluation lead agency:
Not reported
State

Evaluation date: 03/06/2003

Evaluation: CORRECTIVE ACTION COMPLIANCE EVALUATION

Area of violation:
Date achieved compliance:
Evaluation lead agency:
Not reported
Not reported
State

Evaluation date: 01/29/2003

Evaluation: CORRECTIVE ACTION COMPLIANCE EVALUATION

Area of violation:
Date achieved compliance:
Evaluation lead agency:
Not reported
Not reported
State

Evaluation date: 08/07/2002

Evaluation: COMPLIANCE EVALUATION INSPECTION ON-SITE

Area of violation:

Date achieved compliance:

Evaluation lead agency:

Not reported

Not reported

State

Evaluation date: 08/07/2002

Evaluation: CORRECTIVE ACTION COMPLIANCE EVALUATION

Area of violation:
Date achieved compliance:
Evaluation lead agency:
Not reported
State

Evaluation date: 08/07/2002

Evaluation: OPERATION AND MAINTENANCE INSPECTION

Area of violation:

Date achieved compliance:

Evaluation lead agency:

Not reported

Not reported

State

Evaluation date: 09/05/2001

Evaluation: OPERATION AND MAINTENANCE INSPECTION

Area of violation:

Date achieved compliance:

Evaluation lead agency:

Not reported
Not reported
State

Evaluation date: 08/09/2001

Evaluation: FINANCIAL RECORD REVIEW

Area of violation:
Date achieved compliance:
Evaluation lead agency:
Not reported
State

Evaluation date: 08/02/2001

Evaluation: COMPLIANCE EVALUATION INSPECTION ON-SITE

Area of violation:

Date achieved compliance:

Evaluation lead agency:

Not reported

Not reported

State

Direction Distance

Elevation Site Database(s) EPA ID Number

SEITZINGER LLC-FKA SEITZINGER INC OP FAC (Continued)

1000423822

EDR ID Number

Evaluation date: 09/06/2000

Evaluation: FINANCIAL RECORD REVIEW

Area of violation:

Date achieved compliance:

Evaluation lead agency:

Not reported

Not reported

State

Evaluation date: 09/06/2000

Evaluation: OPERATION AND MAINTENANCE INSPECTION

Area of violation:

Date achieved compliance:

Evaluation lead agency:

Not reported

Not reported

State

Evaluation date: 09/06/2000

Evaluation: COMPLIANCE EVALUATION INSPECTION ON-SITE

Area of violation: Generators - General

Date achieved compliance: 11/22/2000 Evaluation lead agency: State

Evaluation date: 07/16/1999

Evaluation: NOT A SIGNIFICANT NON-COMPLIER

Area of violation:

Date achieved compliance:

Evaluation lead agency:

Not reported

Not reported

State

Evaluation date: 07/12/1999

Evaluation: NON-FINANCIAL RECORD REVIEW

Area of violation:
Date achieved compliance:
Evaluation lead agency:
Not reported
State

Evaluation date: 07/06/1999

Evaluation: NON-FINANCIAL RECORD REVIEW

Area of violation:

Date achieved compliance:

Evaluation lead agency:

Not reported

Not reported

State

Evaluation date: 12/18/1998

Evaluation: FOCUSED COMPLIANCE INSPECTION

Area of violation: Generators - Pre-transport

Date achieved compliance: 07/16/1999 Evaluation lead agency: State

Evaluation date: 04/16/1996

Evaluation: SIGNIFICANT NON-COMPLIER

Area of violation:
Date achieved compliance:
Evaluation lead agency:
Not reported
State

Evaluation date: 03/22/1994

Evaluation: OPERATION AND MAINTENANCE INSPECTION

Area of violation: Generators - General

Date achieved compliance: 07/16/1999 Evaluation lead agency: State

Evaluation date: 03/22/1994

Evaluation: COMPLIANCE EVALUATION INSPECTION ON-SITE

Area of violation: Not reported

Direction Distance

Elevation Site Database(s) EPA ID Number

SEITZINGER LLC-FKA SEITZINGER INC OP FAC (Continued)

1000423822

EDR ID Number

Date achieved compliance: Not reported Evaluation lead agency: State

Evaluation date: 03/22/1994

Evaluation: OPERATION AND MAINTENANCE INSPECTION

Area of violation: TSD IS-Ground-Water Monitoring

Date achieved compliance: 07/16/1999 Evaluation lead agency: State

Evaluation date: 03/22/1994

Evaluation: OPERATION AND MAINTENANCE INSPECTION

Area of violation: TSD - Corrective Action for SWMUs

Date achieved compliance: 07/16/1999 Evaluation lead agency: State

Evaluation date: 03/22/1994

Evaluation: OPERATION AND MAINTENANCE INSPECTION

Area of violation: TSD - General Facility Standards

Date achieved compliance: 07/16/1999
Evaluation lead agency: State

Evaluation date: 03/22/1994

Evaluation: OPERATION AND MAINTENANCE INSPECTION

Area of violation: TSD - Closure/Post-Closure

Date achieved compliance: 07/16/1999 Evaluation lead agency: State

Evaluation date: 03/22/1994

Evaluation: COMPLIANCE EVALUATION INSPECTION ON-SITE

Area of violation: Not reported Date achieved compliance: Not reported

Evaluation lead agency: EPA-Initiated Oversight/Observation/Training Actions

Evaluation date: 10/20/1993

Evaluation: NOT A SIGNIFICANT NON-COMPLIER

Area of violation:
Date achieved compliance:
Evaluation lead agency:
Not reported
State

Evaluation date: 06/28/1993

Evaluation: COMPLIANCE EVALUATION INSPECTION ON-SITE

Area of violation: Permits - Application

Date achieved compliance: 10/20/1993 Evaluation lead agency: State

Evaluation date: 06/28/1993

Evaluation: COMPLIANCE EVALUATION INSPECTION ON-SITE

Area of violation: TSD - General Facility Standards

Date achieved compliance: 10/20/1993 Evaluation lead agency: State

Evaluation date: 06/28/1993

Evaluation: COMPLIANCE EVALUATION INSPECTION ON-SITE

Area of violation: TSD - Financial Requirements

Date achieved compliance: 10/20/1993 Evaluation lead agency: State

Direction Distance

Elevation Site Database(s) EPA ID Number

SEITZINGER LLC-FKA SEITZINGER INC OP FAC (Continued)

1000423822

EDR ID Number

Evaluation date: 06/28/1993

Evaluation: COMPLIANCE EVALUATION INSPECTION ON-SITE

Area of violation: TSD - Landfill Standards

Date achieved compliance: 10/20/1993 Evaluation lead agency: State

Evaluation date: 06/28/1993

Evaluation: GROUNDWATER MONITORING EVALUATION

Area of violation: TSD IS-Ground-Water Monitoring

Date achieved compliance: 10/20/1993 Evaluation lead agency: State

Evaluation date: 06/28/1993

Evaluation: COMPLIANCE EVALUATION INSPECTION ON-SITE

Area of violation: TSD - Closure/Post-Closure

Date achieved compliance: 10/20/1993 Evaluation lead agency: State

Evaluation date: 04/15/1993

Evaluation: FINANCIAL RECORD REVIEW

Area of violation:

Date achieved compliance:

Evaluation lead agency:

Not reported

Not reported

State

Evaluation date: 08/12/1992

Evaluation: NOT A SIGNIFICANT NON-COMPLIER

Area of violation:

Date achieved compliance:

Evaluation lead agency:

Not reported
Not reported
State

Evaluation date: 08/01/1992

Evaluation: NON-FINANCIAL RECORD REVIEW
Area of violation: Formal Enforcement Agreement or Order

Date achieved compliance: 10/20/1993 Evaluation lead agency: State

Evaluation date: 08/01/1992

Evaluation: SIGNIFICANT NON-COMPLIER

Area of violation:

Date achieved compliance:

Evaluation lead agency:

Not reported

Not reported

State

Evaluation date: 08/01/1992

Evaluation: NON-FINANCIAL RECORD REVIEW Area of violation: TSD - Corrective Action for SWMUs

Date achieved compliance: 10/20/1993 Evaluation lead agency: State

Evaluation date: 12/10/1991

Evaluation: OPERATION AND MAINTENANCE INSPECTION

Area of violation:

Date achieved compliance:

Evaluation lead agency:

Not reported
Not reported
State

Evaluation date: 12/10/1991

Evaluation: COMPLIANCE EVALUATION INSPECTION ON-SITE

Area of violation: TSD IS-Ground-Water Monitoring

Direction Distance

Elevation Site Database(s) EPA ID Number

SEITZINGER LLC-FKA SEITZINGER INC OP FAC (Continued)

1000423822

EDR ID Number

Date achieved compliance: 08/12/1992 Evaluation lead agency: State

Evaluation date: 12/10/1991

Evaluation: COMPLIANCE EVALUATION INSPECTION ON-SITE

Area of violation: TSD - Corrective Action for SWMUs

Date achieved compliance: 08/12/1992 Evaluation lead agency: State

Evaluation date: 12/10/1991

Evaluation: SIGNIFICANT NON-COMPLIER

Area of violation:

Date achieved compliance:

Evaluation lead agency:

Not reported

Not reported

State

Evaluation date: 11/07/1991

Evaluation: FINANCIAL RECORD REVIEW

Area of violation: TSD - General Date achieved compliance: 08/12/1992 Evaluation lead agency: State

Evaluation date: 11/07/1991

Evaluation: FINANCIAL RECORD REVIEW
Area of violation: TSD - Financial Requirements

Date achieved compliance: 08/12/1992 Evaluation lead agency: State

Evaluation date: 06/12/1991

Evaluation: COMPLIANCE EVALUATION INSPECTION ON-SITE

Area of violation: TSD - Preparedness and Prevention

Date achieved compliance: 08/12/1992 Evaluation lead agency: State

Evaluation date: 06/12/1991

Evaluation: COMPLIANCE EVALUATION INSPECTION ON-SITE

Area of violation: TSD IS-Ground-Water Monitoring

Date achieved compliance: 11/14/1991 Evaluation lead agency: State

Evaluation date: 06/12/1991

Evaluation: COMPLIANCE EVALUATION INSPECTION ON-SITE

Area of violation: TSD - Closure/Post-Closure

Date achieved compliance: 08/12/1992 Evaluation lead agency: State

Evaluation date: 12/27/1990

Evaluation: FINANCIAL RECORD REVIEW

Area of violation:

Date achieved compliance:

Evaluation lead agency:

Not reported

Not reported

State

Evaluation date: 06/20/1990

Evaluation: COMPLIANCE EVALUATION INSPECTION ON-SITE

Area of violation: Not reported
Date achieved compliance: Not reported
Evaluation lead agency: State

Direction Distance

Elevation Site Database(s) EPA ID Number

SEITZINGER LLC-FKA SEITZINGER INC OP FAC (Continued)

1000423822

EDR ID Number

Evaluation date: 06/20/1990

Evaluation: GROUNDWATER MONITORING EVALUATION

Area of violation:

Date achieved compliance:

Evaluation lead agency:

Not reported
Not reported
State

Evaluation date: 04/04/1990

Evaluation: FOCUSED COMPLIANCE INSPECTION

Area of violation:
Date achieved compliance:
Evaluation lead agency:

Not reported
Not reported
State

Evaluation date: 03/15/1990

Evaluation: FINANCIAL RECORD REVIEW

Area of violation:

Date achieved compliance:

Evaluation lead agency:

Not reported

Not reported

State

Evaluation date: 08/08/1989

Evaluation: FINANCIAL RECORD REVIEW

Area of violation:

Date achieved compliance:

Evaluation lead agency:

Not reported
Not reported
State

Evaluation date: 06/22/1989

Evaluation: COMPLIANCE EVALUATION INSPECTION ON-SITE

Area of violation: TSD - Financial Requirements

Date achieved compliance: 07/27/1989 Evaluation lead agency: State

Evaluation date: 06/22/1989

Evaluation: COMPLIANCE EVALUATION INSPECTION ON-SITE

Area of violation: Formal Enforcement Agreement or Order

Date achieved compliance: 07/27/1989 Evaluation lead agency: State

Evaluation date: 03/13/1989

Evaluation: FOCUSED COMPLIANCE INSPECTION

Area of violation: Not reported Date achieved compliance: Not reported Evaluation lead agency: State

Evaluation date: 02/10/1989

Evaluation: NON-FINANCIAL RECORD REVIEW

Area of violation:

Date achieved compliance:

Evaluation lead agency:

Not reported
Not reported
State

Evaluation date: 11/30/1988

Evaluation: NON-FINANCIAL RECORD REVIEW

Area of violation:

Date achieved compliance:

Evaluation lead agency:

Not reported

Not reported

State

Evaluation date: 11/02/1988

Evaluation: NON-FINANCIAL RECORD REVIEW

Area of violation: Not reported

Direction Distance

Elevation Site Database(s) EPA ID Number

SEITZINGER LLC-FKA SEITZINGER INC OP FAC (Continued)

1000423822

EDR ID Number

Date achieved compliance: Not reported Evaluation lead agency: State

Evaluation date: 06/30/1988

Evaluation: COMPLIANCE EVALUATION INSPECTION ON-SITE

Area of violation:
Date achieved compliance:
Evaluation lead agency:

Not reported
Not reported
State

Evaluation date: 06/24/1988

Evaluation: FINANCIAL RECORD REVIEW

Area of violation:
Date achieved compliance:
Evaluation lead agency:
Not reported
Not reported
State

Evaluation date: 06/20/1988

Evaluation: NON-FINANCIAL RECORD REVIEW

Area of violation:
Date achieved compliance:
Evaluation lead agency:

Not reported
Not reported
State

Evaluation date: 06/06/1988

Evaluation: FOCUSED COMPLIANCE INSPECTION

Area of violation:

Date achieved compliance:

Evaluation lead agency:

Not reported

Not reported

State

Evaluation date: 06/01/1988

Evaluation: FINANCIAL RECORD REVIEW Area of violation: TSD - Financial Requirements

Date achieved compliance: 07/27/1989 Evaluation lead agency: State

Evaluation date: 05/24/1988

Evaluation: COMPLIANCE SCHEDULE EVALUATION

Area of violation:

Date achieved compliance:

Evaluation lead agency:

Not reported

Not reported

State

Evaluation date: 05/24/1988

Evaluation: COMPLIANCE EVALUATION INSPECTION ON-SITE

Area of violation:
Date achieved compliance:
Evaluation lead agency:

Not reported
Not reported
State

Evaluation date: 05/13/1988

Evaluation: FOCUSED COMPLIANCE INSPECTION

Area of violation:
Date achieved compliance:
Evaluation lead agency:
Not reported
State

Evaluation date: 05/06/1988

Evaluation: FOCUSED COMPLIANCE INSPECTION

Area of violation:

Date achieved compliance:

Evaluation lead agency:

Not reported

Not reported

State

Direction Distance

Elevation Site Database(s) EPA ID Number

SEITZINGER LLC-FKA SEITZINGER INC OP FAC (Continued)

1000423822

EDR ID Number

Evaluation date: 03/10/1988

Evaluation: GROUNDWATER MONITORING EVALUATION

Area of violation:

Date achieved compliance:

Evaluation lead agency:

Not reported

Not reported

State

Evaluation date: 03/10/1988

Evaluation: COMPLIANCE EVALUATION INSPECTION ON-SITE

Area of violation:
Date achieved compliance:
Evaluation lead agency:

Not reported
Not reported
State

Evaluation date: 02/04/1988

Evaluation: FOCUSED COMPLIANCE INSPECTION

Area of violation:

Date achieved compliance:

Evaluation lead agency:

Not reported

Not reported

State

Evaluation date: 01/26/1988

Evaluation: COMPLIANCE EVALUATION INSPECTION ON-SITE

Area of violation:
Date achieved compliance:
Evaluation lead agency:
Not reported
State

Evaluation date: 01/11/1988

Evaluation: NON-FINANCIAL RECORD REVIEW

Area of violation:

Date achieved compliance:

Evaluation lead agency:

Not reported
Not reported
State

Evaluation date: 10/16/1987

Evaluation: NON-FINANCIAL RECORD REVIEW

Area of violation:
Date achieved compliance:
Evaluation lead agency:
Not reported
State

Evaluation date: 10/02/1987

Evaluation: FINANCIAL RECORD REVIEW Area of violation: TSD - Financial Requirements

Date achieved compliance: 03/31/1988 Evaluation lead agency: State

Evaluation date: 09/22/1987

Evaluation: NON-FINANCIAL RECORD REVIEW
Area of violation: Formal Enforcement Agreement or Order

Date achieved compliance: 11/23/1987 Evaluation lead agency: State

Evaluation date: 09/22/1987

Evaluation: COMPLIANCE SCHEDULE EVALUATION

Area of violation:

Date achieved compliance:

Evaluation lead agency:

Not reported
Not reported
State

Evaluation date: 08/19/1987

Evaluation: FINANCIAL RECORD REVIEW

Area of violation: TSD - General

Direction Distance

Elevation Site Database(s) EPA ID Number

SEITZINGER LLC-FKA SEITZINGER INC OP FAC (Continued)

1000423822

EDR ID Number

Date achieved compliance: 09/30/1987 Evaluation lead agency: State

Evaluation date: 06/15/1987

Evaluation: NON-FINANCIAL RECORD REVIEW

Area of violation:
Date achieved compliance:
Evaluation lead agency:
Not reported
Not reported
State

Evaluation date: 06/08/1987

Evaluation: COMPLIANCE SCHEDULE EVALUATION

Area of violation:
Date achieved compliance:
Evaluation lead agency:
Not reported
Not reported
State

Evaluation date: 06/08/1987

Evaluation: COMPLIANCE EVALUATION INSPECTION ON-SITE

Area of violation:
Date achieved compliance:
Evaluation lead agency:
Not reported
State

Evaluation date: 05/13/1987

Evaluation: NON-FINANCIAL RECORD REVIEW

Area of violation:

Date achieved compliance:

Evaluation lead agency:

Not reported

Not reported

State

Evaluation date: 04/20/1987

Evaluation: FOCUSED COMPLIANCE INSPECTION

Area of violation:

Date achieved compliance:

Evaluation lead agency:

Not reported

Not reported

State

Evaluation date: 03/11/1987

Evaluation: FINANCIAL RECORD REVIEW

Area of violation:

Date achieved compliance:

Evaluation lead agency:

Not reported

Not reported

State

Evaluation date: 03/11/1987

Evaluation: NON-FINANCIAL RECORD REVIEW

Area of violation:
Date achieved compliance:
Evaluation lead agency:

Not reported
Not reported
State

Evaluation date: 12/15/1986

Evaluation: NON-FINANCIAL RECORD REVIEW

Area of violation:

Date achieved compliance:

Evaluation lead agency:

Not reported

Not reported

State

Evaluation date: 09/29/1986

Evaluation: NON-FINANCIAL RECORD REVIEW

Area of violation:

Date achieved compliance:

Evaluation lead agency:

Not reported

Not reported

State

Direction Distance

Elevation Site Database(s) EPA ID Number

SEITZINGER LLC-FKA SEITZINGER INC OP FAC (Continued)

1000423822

EDR ID Number

Evaluation date: 08/29/1986

Evaluation: NON-FINANCIAL RECORD REVIEW

Area of violation:
Date achieved compliance:
Evaluation lead agency:
Not reported
State

Evaluation date: 06/26/1986

Evaluation: GROUNDWATER MONITORING EVALUATION

Area of violation:
Date achieved compliance:
Evaluation lead agency:

Not reported
Not reported
State

Evaluation date: 03/11/1986

Evaluation: COMPLIANCE EVALUATION INSPECTION ON-SITE

Area of violation: Not reported Date achieved compliance: Not reported

Evaluation lead agency: EPA-Initiated Oversight/Observation/Training Actions

Evaluation date: 03/11/1986

Evaluation: COMPLIANCE EVALUATION INSPECTION ON-SITE

Area of violation:

Date achieved compliance:

Evaluation lead agency:

Not reported
Not reported
State

Evaluation date: 10/21/1985

Evaluation: FINANCIAL RECORD REVIEW

Area of violation: TSD - General Date achieved compliance: 08/12/1988 Evaluation lead agency: State

Evaluation date: 10/21/1985

Evaluation: FINANCIAL RECORD REVIEW

Area of violation: TSD - General Date achieved compliance: 11/15/1985 Evaluation lead agency: State

Evaluation date: 10/21/1985

Evaluation: FINANCIAL RECORD REVIEW Area of violation: TSD - Financial Requirements

Date achieved compliance: 11/24/1987 Evaluation lead agency: State

Evaluation date: 10/21/1985

Evaluation: COMPLIANCE SCHEDULE EVALUATION

Area of violation:

Date achieved compliance:

Evaluation lead agency:

Not reported
Not reported
State

Evaluation date: 09/16/1985

Evaluation: FINANCIAL RECORD REVIEW

Area of violation:
Date achieved compliance:
Evaluation lead agency:

Not reported
Not reported
State

Evaluation date: 08/21/1985

Evaluation: FINANCIAL RECORD REVIEW Area of violation: TSD - Financial Requirements

Direction Distance

Elevation Site Database(s) EPA ID Number

SEITZINGER LLC-FKA SEITZINGER INC OP FAC (Continued)

1000423822

EDR ID Number

Date achieved compliance: 09/11/1985 Evaluation lead agency: State

Evaluation date: 07/09/1985

Evaluation: NON-FINANCIAL RECORD REVIEW

Area of violation:
Date achieved compliance:
Evaluation lead agency:
Not reported
Not reported
State

Evaluation date: 05/31/1985

Evaluation: FINANCIAL RECORD REVIEW Area of violation: TSD - Financial Requirements

Date achieved compliance: 11/24/1987 Evaluation lead agency: State

Evaluation date: 02/19/1985

Evaluation: COMPLIANCE SCHEDULE EVALUATION

Area of violation:

Date achieved compliance:

Evaluation lead agency:

Not reported

Not reported

State

Evaluation date: 02/01/1985

Evaluation: COMPLIANCE SCHEDULE EVALUATION

Area of violation:

Date achieved compliance:

Evaluation lead agency:

Not reported

Not reported

State

Evaluation date: 11/27/1984

Evaluation: COMPLIANCE SCHEDULE EVALUATION

Area of violation:

Date achieved compliance:

Evaluation lead agency:

Not reported

Not reported

State

Evaluation date: 11/15/1984

Evaluation: NON-FINANCIAL RECORD REVIEW

Area of violation:

Date achieved compliance:

Evaluation lead agency:

Not reported

Not reported

State

Evaluation date: 10/01/1984

Evaluation: COMPLIANCE EVALUATION INSPECTION ON-SITE

Area of violation: TSD - General Date achieved compliance: 07/17/1987 Evaluation lead agency: State

Evaluation date: 09/24/1984

Evaluation: FINANCIAL RECORD REVIEW

Area of violation:

Date achieved compliance:

Evaluation lead agency:

Not reported
Not reported
State

Evaluation date: 08/09/1984

Evaluation: FINANCIAL RECORD REVIEW Area of violation: TSD - Financial Requirements

Date achieved compliance: 09/24/1984 Evaluation lead agency: State

Direction Distance

Elevation Site Database(s) EPA ID Number

SEITZINGER LLC-FKA SEITZINGER INC OP FAC (Continued)

1000423822

EDR ID Number

Evaluation date: 06/15/1984

Evaluation: COMPLIANCE EVALUATION INSPECTION ON-SITE

Area of violation:
Date achieved compliance:
Evaluation lead agency:
Not reported
State

Evaluation date: 07/20/1983

Evaluation: NON-FINANCIAL RECORD REVIEW

Area of violation: TSD - General Date achieved compliance: 11/15/1984 Evaluation lead agency: State

Evaluation date: 06/23/1983

Evaluation: NON-FINANCIAL RECORD REVIEW

Area of violation:
Date achieved compliance:
Evaluation lead agency:

Not reported
Not reported
State

Evaluation date: 03/28/1983

Evaluation: NON-FINANCIAL RECORD REVIEW

Area of violation: TSD - General Date achieved compliance: 04/15/1983 Evaluation lead agency: State

Evaluation date: 01/14/1983

Evaluation: COMPLIANCE SCHEDULE EVALUATION

Area of violation:

Date achieved compliance:

Evaluation lead agency:

Not reported

Not reported

State

Evaluation date: 04/08/1982

Evaluation: COMPLIANCE SCHEDULE EVALUATION

Area of violation:
Date achieved compliance:
Evaluation lead agency:
Not reported
Not reported
State

Evaluation date: 08/06/1981

Evaluation: COMPLIANCE EVALUATION INSPECTION ON-SITE

Area of violation: TSD - Closure/Post-Closure

Date achieved compliance: 01/17/1983 Evaluation lead agency: State

Evaluation date: 08/06/1981

Evaluation: COMPLIANCE EVALUATION INSPECTION ON-SITE

Area of violation: TSD - General Date achieved compliance: 11/15/1984 Evaluation lead agency: State

Evaluation date: 08/06/1981

Evaluation: COMPLIANCE EVALUATION INSPECTION ON-SITE

Area of violation: TSD - General Date achieved compliance: 01/17/1983 Evaluation lead agency: State

Evaluation date: 08/06/1981

Evaluation: COMPLIANCE EVALUATION INSPECTION ON-SITE

Area of violation: Formal Enforcement Agreement or Order

Direction Distance

Elevation Site Database(s) EPA ID Number

SEITZINGER LLC-FKA SEITZINGER INC OP FAC (Continued)

1000423822

EDR ID Number

Date achieved compliance: 01/17/1983 Evaluation lead agency: State

Evaluation date: 08/06/1981

Evaluation: COMPLIANCE EVALUATION INSPECTION ON-SITE

Area of violation: TSD - Financial Requirements

Date achieved compliance: 01/17/1983 Evaluation lead agency: State

CERC-NFRAP:

Site ID: 0401835

Federal Facility: Not a Federal Facility NPL Status: Not on the NPL

Non NPL Status: NFRAP-Site does not qualify for the NPL based on existing information

CERCLIS-NFRAP Site Contact Details:

Contact Sequence ID: 4756706.00000
Person ID: 4000275.00000

Contact Sequence ID: 4781035.00000
Person ID: 13002428.00000

Contact Sequence ID: 4822260.00000
Person ID: 4272610.00000

CERCLIS-NFRAP Site Alias Name(s):

Alias Name: 900 ASHBY LTD
Alias Address: Not reported

FULTON, GA

CERCLIS-NFRAP Assessment History:

Action: DISCOVERY

Date Started: / /
Date Completed: 08/01/80
Priority Level: Not reported

Action: ARCHIVE SITE

Date Started: / /
Date Completed: 01/01/97
Priority Level: Not reported

Action: PRELIMINARY ASSESSMENT

Date Started: / /

Date Completed: 09/17/85

Priority Level: NFRAP-Site does not qualify for the NPL based on existing information

Action: SITE INSPECTION

Date Started: / /

Date Completed: 01/30/90

Priority Level: NFRAP-Site does not qualify for the NPL based on existing information

CORRACTS:

EPA ID: GAD990675118

EPA Region: 04

MAP FINDINGS Map ID

Direction Distance

EDR ID Number Elevation Site Database(s) **EPA ID Number**

SEITZINGER LLC-FKA SEITZINGER INC OP FAC (Continued)

1000423822

Area Name: **ENTIRE FACILITY** Actual Date: 19940701

Action: CA772ID NAICS Code(s): 53139

Other Activities Related to Real Estate

Original schedule date: Not reported Schedule end date: Not reported

EPA ID: GAD990675118

EPA Region: 04

ENTIRE FACILITY Area Name:

19970902 Actual Date:

CA725NO - Current Human Exposures Under Control, Current human Action:

exposures are NOT under control

NAICS Code(s): 53139

Other Activities Related to Real Estate

Original schedule date: Not reported Schedule end date: Not reported

EPA ID: GAD990675118

EPA Region: 04

Area Name: **ENTIRE FACILITY**

Actual Date: 19970902

Action: CA750NO - Migration of Contaminated Groundwater under Control,

Unacceptable migration of contaminated groundwater is observed or

expected

NAICS Code(s): 53139

Other Activities Related to Real Estate

Original schedule date: Not reported Schedule end date: Not reported

EPA ID: GAD990675118

EPA Region:

Area Name: **ENTIRE FACILITY**

20120803 Actual Date: SF931 Action: NAICS Code(s): 53139

Other Activities Related to Real Estate

Original schedule date: Not reported Schedule end date: Not reported

EPA ID: GAD990675118

EPA Region:

ENTIRE FACILITY Area Name:

20130603 Actual Date: SF270 Action: NAICS Code(s): 53139

Other Activities Related to Real Estate

Original schedule date: Not reported Schedule end date: Not reported

EPA ID: GAD990675118

EPA Region:

Area Name: **ENTIRE FACILITY** Actual Date: 20041104 CAX550H Action:

NAICS Code(s): 53139

Direction
Distance

Elevation Site Database(s) EPA ID Number

SEITZINGER LLC-FKA SEITZINGER INC OP FAC (Continued)

1000423822

EDR ID Number

Other Activities Related to Real Estate

Original schedule date: Not reported Schedule end date: Not reported

EPA ID: GAD990675118

EPA Region: 04

Area Name: ENTIRE FACILITY

 Actual Date:
 20121106

 Action:
 SF931

 NAICS Code(s):
 53139

Other Activities Related to Real Estate

Original schedule date: Not reported Schedule end date: Not reported

EPA ID: GAD990675118

EPA Region: 04

Area Name: ENTIRE FACILITY

 Actual Date:
 20060807

 Action:
 CA931

 NAICS Code(s):
 53139

Other Activities Related to Real Estate

Original schedule date: Not reported Schedule end date: Not reported

EPA ID: GAD990675118

EPA Region: 04

Area Name: ENTIRE FACILITY

 Actual Date:
 20121207

 Action:
 SF932

 NAICS Code(s):
 53139

Other Activities Related to Real Estate

Original schedule date: Not reported Schedule end date: Not reported

EPA ID: GAD990675118

EPA Region: 04

Area Name: ENTIRE FACILITY

 Actual Date:
 20130208

 Action:
 SF260

 NAICS Code(s):
 53139

Other Activities Related to Real Estate

Original schedule date: Not reported Schedule end date: Not reported

EPA ID: GAD990675118

EPA Region: 04

Area Name: ENTIRE FACILITY

Actual Date: 19911108

Action: CA075ME - CA Prioritization, Facility or area was assigned a medium

corrective action priority

NAICS Code(s): 53139

Other Activities Related to Real Estate

Original schedule date: Not reported Schedule end date: Not reported

EPA ID: GAD990675118

EPA Region: 04

Direction Distance

Elevation Site Database(s) EPA ID Number

SEITZINGER LLC-FKA SEITZINGER INC OP FAC (Continued)

1000423822

EDR ID Number

Area Name: ENTIRE FACILITY
Actual Date: 20060809

Action: CA931 NAICS Code(s): 53139

Other Activities Related to Real Estate

Original schedule date: Not reported Schedule end date: Not reported

EPA ID: GAD990675118

EPA Region: 04

Area Name: ENTIRE FACILITY

Actual Date: 20080109 Action: CA931 NAICS Code(s): 53139

Other Activities Related to Real Estate

Original schedule date: Not reported Schedule end date: Not reported

EPA ID: GAD990675118

EPA Region: 04

Area Name: ENTIRE FACILITY

Actual Date: 20080709
Action: CA931
NAICS Code(s): 53139

Other Activities Related to Real Estate

Original schedule date: Not reported Schedule end date: Not reported

EPA ID: GAD990675118

EPA Region: 04

Area Name: ENTIRE FACILITY

Actual Date: 20020610

Action: CA450 - Corrective Measures Design Approved

NAICS Code(s): 53139

Other Activities Related to Real Estate

Original schedule date: Not reported Schedule end date: Not reported

EPA ID: GAD990675118

EPA Region: 04

Area Name: ENTIRE FACILITY

Actual Date: 20020610

Action: CA500 - CMI Workplan Approved

NAICS Code(s): 53139

Other Activities Related to Real Estate

Original schedule date: Not reported Schedule end date: Not reported

EPA ID: GAD990675118

EPA Region: 04

Area Name: ENTIRE FACILITY

Actual Date: 20020610

Action: CA400 - Date For Remedy Selection (CM Imposed)

NAICS Code(s): 53139

Other Activities Related to Real Estate

Original schedule date: Not reported Schedule end date: Not reported

Direction Distance

Elevation Site Database(s) EPA ID Number

SEITZINGER LLC-FKA SEITZINGER INC OP FAC (Continued)

1000423822

EDR ID Number

EPA ID: GAD990675118

EPA Region: 04

Area Name: ENTIRE FACILITY

 Actual Date:
 20040310

 Action:
 CA631

 NAICS Code(s):
 53139

Other Activities Related to Real Estate

Original schedule date: Not reported Schedule end date: Not reported

EPA ID: GAD990675118

EPA Region: 04

Area Name: ENTIRE SITE WEST OF RR SIDING

Actual Date: 19910812

Action: CA380 - Date For Public Notice On Proposed Remedy

NAICS Code(s): 53139

Other Activities Related to Real Estate

Original schedule date: Not reported Schedule end date: Not reported

EPA ID: GAD990675118
EPA Region: 04
Area Name: ENTIRE FACILITY

 Actual Date:
 20050912

 Action:
 CA931

 NAICS Code(s):
 53139

Other Activities Related to Real Estate

Original schedule date: Not reported Schedule end date: Not reported

EPA ID: GAD990675118

EPA Region: 04

Area Name: ENTIRE FACILITY

Actual Date: 20051014

Action: CA725YE - Current Human Exposures Under Control, Yes, Current Human

Exposures Under Control has been verified

NAICS Code(s): 53139

Other Activities Related to Real Estate

Original schedule date: Not reported Schedule end date: Not reported

EPA ID: GAD990675118

EPA Region: 04

Area Name: ENTIRE FACILITY

Actual Date: 20051014

Action: CA750YE - Migration of Contaminated Groundwater under Control, Yes,

Migration of Contaminated Groundwater Under Control has been verified

NAICS Code(s): 53139

Other Activities Related to Real Estate

Original schedule date: Not reported Schedule end date: Not reported

EPA ID: GAD990675118

EPA Region: 04

Area Name: ENTIRE FACILITY

Actual Date: 20081215 Action: CA931

Direction Distance

Elevation Site Database(s) EPA ID Number

SEITZINGER LLC-FKA SEITZINGER INC OP FAC (Continued)

1000423822

EDR ID Number

NAICS Code(s): 53139

Other Activities Related to Real Estate

Original schedule date: Not reported Schedule end date: Not reported

EPA ID: GAD990675118

EPA Region: 04

Area Name: ENTIRE FACILITY

Actual Date: 20090416

Action: CA270 - CMS Workplan Modification Requested By Agency

NAICS Code(s): 53139

Other Activities Related to Real Estate

Original schedule date: Not reported Schedule end date: Not reported

EPA ID: GAD990675118

EPA Region: 04

Area Name: ENTIRE FACILITY

 Actual Date:
 20100816

 Action:
 SF932

 NAICS Code(s):
 53139

Other Activities Related to Real Estate

Original schedule date: Not reported Schedule end date: Not reported

EPA ID: GAD990675118

EPA Region: 04

Area Name: ENTIRE FACILITY

Actual Date: 20040217 Action: CA645 NAICS Code(s): 53139

Other Activities Related to Real Estate

Original schedule date: Not reported Schedule end date: Not reported

EPA ID: GAD990675118

EPA Region: 04

Area Name: ENTIRE SITE WEST OF RR SIDING

Actual Date: 19910517

Action: CA140 - RFI Workplan Notice Of Deficiency Issued

NAICS Code(s): 53139

Other Activities Related to Real Estate

Original schedule date: Not reported Schedule end date: Not reported

EPA ID: GAD990675118

EPA Region: 04

Area Name: ENTIRE FACILITY

 Actual Date:
 20060418

 Action:
 CA550RC

 NAICS Code(s):
 53139

Other Activities Related to Real Estate

Original schedule date: Not reported Schedule end date: Not reported

EPA ID: GAD990675118

EPA Region: 04

Direction Distance

Elevation Site Database(s) EPA ID Number

SEITZINGER LLC-FKA SEITZINGER INC OP FAC (Continued)

1000423822

EDR ID Number

Area Name: ENTIRE FACILITY

Actual Date: 20090220

Action: CA260 - CMS Workplan Received

NAICS Code(s): 53139

Other Activities Related to Real Estate

Original schedule date: Not reported Schedule end date: Not reported

EPA ID: GAD990675118

EPA Region: 04

Area Name: ENTIRE FACILITY

Actual Date: 19920320

Action: CA225NR - Stabilization Measures Evaluation, This facility is, not

amenable to stabilization activity at the, present time for reasons

other than (1) it appears to be technically, infeasible or

inappropriate (NF) or (2) there is a lack of technical, information (IN). Reasons for this conclusion may be the status of, closure at the facility, the degree of risk, timing considerations, the status of

corrective action work at the facility, or other, administrative

considerations

NAICS Code(s): 53139

Other Activities Related to Real Estate

Original schedule date: Not reported Schedule end date: Not reported

EPA ID: GAD990675118

EPA Region: 0

Area Name: ENTIRE FACILITY

Actual Date: 20070822
Action: CA932
NAICS Code(s): 53139

Other Activities Related to Real Estate

Original schedule date: Not reported Schedule end date: Not reported

EPA ID: GAD990675118

EPA Region: 04

Area Name: ENTIRE FACILITY

Actual Date: 19930823

Action: CA225YE - Stabilization Measures Evaluation, This facility ,is

amenable to stabilization activity based on the, status of corrective action work at the facility, technical factors, the degree of risk,

timing considerations and administrative considerations

NAICS Code(s): 53139

Other Activities Related to Real Estate

Original schedule date: Not reported Schedule end date: Not reported

EPA ID: GAD990675118

EPA Region: 04

Area Name: ENTIRE SITE WEST OF RR SIDING

Actual Date: 19930823

Action: CA600 - Stabilization Measures Implemented

NAICS Code(s): 53139

Other Activities Related to Real Estate

Original schedule date: Not reported Schedule end date: Not reported

Distance

Elevation Site Database(s) EPA ID Number

SEITZINGER LLC-FKA SEITZINGER INC OP FAC (Continued)

1000423822

EDR ID Number

EPA ID: GAD990675118

EPA Region: 04

Area Name: ENTIRE FACILITY
Actual Date: 19930823

Action: CA226YB NAICS Code(s): 53139

Other Activities Related to Real Estate

Original schedule date: Not reported Schedule end date: Not reported

EPA ID: GAD990675118

EPA Region: 04

Area Name: ENTIRE FACILITY

 Actual Date:
 20031223

 Action:
 CA624

 NAICS Code(s):
 53139

Other Activities Related to Real Estate

Original schedule date: Not reported Schedule end date: Not reported

EPA ID: GAD990675118
EPA Region: 04
Area Name: ENTIRE FACILITY

Actual Date: 20090123 Action: CA932 NAICS Code(s): 53139

Other Activities Related to Real Estate

Original schedule date: Not reported Schedule end date: Not reported

EPA ID: GAD990675118

EPA Region: 04

Area Name: ENTIRE FACILITY

 Actual Date:
 20070723

 Action:
 CA931

 NAICS Code(s):
 53139

Other Activities Related to Real Estate

Original schedule date: Not reported Schedule end date: Not reported

EPA ID: GAD990675118

EPA Region: 04

Area Name: K069 WASTE PILE SHED

Actual Date: 19880524 Action: CA770NG NAICS Code(s): 53139

Other Activities Related to Real Estate

Original schedule date: Not reported Schedule end date: Not reported

EPA ID: GAD990675118

EPA Region: 04

Area Name: ACID DRAINAGE APRON

Actual Date: 19880524 Action: CA770NG NAICS Code(s): 53139

Other Activities Related to Real Estate

Direction Distance

Elevation Site Database(s) EPA ID Number

SEITZINGER LLC-FKA SEITZINGER INC OP FAC (Continued)

1000423822

EDR ID Number

Original schedule date: Not reported Schedule end date: Not reported

EPA ID: GAD990675118

EPA Region: 04

Area Name: ENTIRE FACILITY

Actual Date: 20100727 Action: SF931 NAICS Code(s): 53139

Other Activities Related to Real Estate

Original schedule date: Not reported Schedule end date: Not reported

EPA ID: GAD990675118

EPA Region: 04

Area Name: ENTIRE FACILITY

Actual Date: 19860828

Action: CA050 - RFA Completed

NAICS Code(s): 53139

Other Activities Related to Real Estate

Original schedule date: Not reported Schedule end date: Not reported

EPA ID: GAD990675118

EPA Region: 04

Area Name: ENTIRE SITE WEST OF RR SIDING

Actual Date: 19901228

Action: CA110 - RFI Workplan Received

NAICS Code(s): 53139

Other Activities Related to Real Estate

Original schedule date: 19901228 Schedule end date: Not reported

EPA ID: GAD990675118

EPA Region: 04

Area Name: ACID DRAINAGE APRON

Actual Date: 19880329
Action: CA772ID
NAICS Code(s): 53139

Other Activities Related to Real Estate

Original schedule date: Not reported Schedule end date: Not reported

EPA ID: GAD990675118

EPA Region: 04

Area Name: K069 WASTE PILE SHED

Actual Date: 19880329 Action: CA772ID NAICS Code(s): 53139

Other Activities Related to Real Estate

Original schedule date: Not reported Schedule end date: Not reported

EPA ID: GAD990675118

EPA Region: 04

Area Name: ENTIRE SITE WEST OF RR SIDING

Actual Date: 19880930

Direction Distance

Elevation Site Database(s) EPA ID Number

SEITZINGER LLC-FKA SEITZINGER INC OP FAC (Continued)

1000423822

EDR ID Number

Action: CA100 - RFI Imposition

NAICS Code(s): 53139

Other Activities Related to Real Estate

Original schedule date: Not reported Schedule end date: Not reported

EPA ID: GAD990675118

EPA Region: 04

Area Name: ENTIRE FACILITY

 Actual Date:
 19880930

 Action:
 CA772EP

 NAICS Code(s):
 53139

Other Activities Related to Real Estate

Original schedule date: Not reported Schedule end date: Not reported

EPA ID: GAD990675118

EPA Region: 04

Area Name: ENTIRE SITE WEST OF RR SIDING

Actual Date: 19910930

Action: CA400 - Date For Remedy Selection (CM Imposed)

NAICS Code(s): 53139

Other Activities Related to Real Estate

Original schedule date: Not reported Schedule end date: Not reported

EPA ID: GAD990675118

EPA Region: 04

Area Name: ENTIRE SITE WEST OF RR SIDING

Actual Date: 19910930

Action: CA450 - Corrective Measures Design Approved

NAICS Code(s): 53139

Other Activities Related to Real Estate

Original schedule date: Not reported Schedule end date: Not reported

EPA ID: GAD990675118

EPA Region: 04

Area Name: DOWNSTREAM SEDIMENTS

Actual Date: Not reported

Action: CA155 - RFI Supplemental Information Requested By Agency

NAICS Code(s): 53139

Other Activities Related to Real Estate

Original schedule date: 19911204 Schedule end date: Not reported

US ENG CONTROLS:

EPA ID: GAD990675118
Site ID: Not reported

Name: SEITZINGER LLC-FKA SEITZINGER INC OP FAC

Address: 900 JOSEPH E LOWERY BLVD

ATLANTA, GA 30318

 EPA Region:
 04

 County:
 FULTON

 Event Code:
 CA770NG

 Actual Date:
 05/24/1988

Contact Name: JAMES M TARATOOT

MAP FINDINGS Map ID

Direction Distance

EDR ID Number Elevation Site Database(s) **EPA ID Number**

SEITZINGER LLC-FKA SEITZINGER INC OP FAC (Continued)

1000423822

Contact Phone and Ext: 7709551445 Latitude: 33.779545 Longitude: -84.416827

Action ID: Not reported Action Name: Not reported Action Completion date: 01/01/1900 Operable Unit: Not reported Contaminated Media: Not reported Engineering Control: Not reported

JAMES M TARATOOT Contact Name:

Contact Phone and Ext: 7709551445 33.779545 Latitude: Longitude: -84.416827

Action ID: Not reported Action Name: Not reported Action Completion date: 01/01/1900 Operable Unit: Not reported Contaminated Media: Not reported Engineering Control: Not reported

JAMES M TARATOOT Contact Name:

Contact Phone and Ext: 7709551445 Latitude: 33.779545 Longitude: -84.416827

US INST CONTROL:

EPA ID: GAD990675118 Site ID: Not reported

Name: SEITZINGER LLC-FKA SEITZINGER INC OP FAC

Action Name: Not reported

900 JOSEPH E LOWERY BLVD Address:

04

ATLANTA, GA 30318

EPA Region:

FULTON County: CA772EP **Event Code:** Inst. Control: Not reported 09/30/1988 Actual Date: Complet. Date: 01/01/1900 Operable Unit: Not reported Contaminated Media: Not reported

JAMES M TARATOOT Contact Name:

Contact Phone and Ext:7709551445 Latitude: 33.779545 -84.416827 Longitude:

EPA ID: GAD990675118 Site ID: Not reported

Name: SEITZINGER LLC-FKA SEITZINGER INC OP FAC

Action Name: Not reported

900 JOSEPH E LOWERY BLVD Address:

ATLANTA, GA 30318

EPA Region: ∩4 **FULTON** County: Event Code: CA772ID Inst. Control: Not reported

Direction Distance

Elevation Site Database(s) EPA ID Number

SEITZINGER LLC-FKA SEITZINGER INC OP FAC (Continued)

1000423822

EDR ID Number

Actual Date: 07/01/1994
Complet. Date: 01/01/1900
Operable Unit: Not reported
Contaminated Media: Not reported

Contact Name: JAMES M TARATOOT

Contact Phone and Ext :7709551445
Latitude : 33.779545
Longitude : -84.416827

EPA ID: GAD990675118
Site ID: Not reported

Name: SEITZINGER LLC-FKA SEITZINGER INC OP FAC

Action Name: Not reported

Address: 900 JOSEPH E LOWERY BLVD

ATLANTA, GA 30318

EPA Region: 04
County: FULTON
Event Code: CA772EP
Inst. Control: Not reported
Actual Date: 09/30/1988
Complet. Date: 01/01/1900
Operable Unit: Not reported
Contaminated Media: Not reported

Contact Name: JAMES M TARATOOT

Contact Phone and Ext :7709551445
Latitude : 33.779545
Longitude : -84.416827

EPA ID: GAD990675118
Site ID: Not reported

Name: SEITZINGER LLC-FKA SEITZINGER INC OP FAC

Action Name: Not reported

Address: 900 JOSEPH E LOWERY BLVD

ATLANTA, GA 30318

EPA Region: 04 **FULTON** County: Event Code: CA772ID Inst. Control: Not reported 07/01/1994 Actual Date: Complet. Date: 01/01/1900 Operable Unit: Not reported Contaminated Media : Not reported

Contact Name: JAMES M TARATOOT

Contact Phone and Ext :7709551445 Latitude : 33.779545 Longitude : -84.416827

SHWS:

Facility Id: 10138

Regulated Substances(RS): Arsenic-GW/Soil; Cadmium-GW/Soil; Lead-GW/Soil; Barium-GW/Soil;

Copper-GW/Soil; Zinc-GW/Soil

RS Released/Threats to Health Env: This site has a known release of Lead in soil at levels exceeding the

reportable quantity. This site has unlimited access. The nearest resident individual is between 1001 and 3000 feet from the area

affected by the release.

Status of Cleanup Activities: Cleanup activities are being conducted for source materials, soil, and

groundwater.

Direction Distance

EDR ID Number Elevation Site Database(s) **EPA ID Number**

SEITZINGER LLC-FKA SEITZINGER INC OP FAC (Continued)

1000423822

GA EPD Dir Determination Re Correction Action: The Director has determined that this site requires corrective action.

Owner Name: Seitzinger / N. K. Holdings LLC. 4355 Cobb Parkway, Suite J-605 Owner Address:

Owner City, St, Zip: Atlanta, GA 30339 Last Known Property Owner NAME B: Not reported Last Known Property Owner ADDRESS B: Not reported Last Known Property Owner CITY B: Not reported Last Known Property Owner STATE B: Not reported Last Known Property Owner ZIP B: Not reported Last Known Property Owner NAME C: Not reported Last Known Property Owner ADDRESS C: Not reported Last Known Property Owner CITY C: Not reported Last Known Property Owner STATE C: Not reported Last Known Property Owner ZIP C: Not reported 33 46' 47 " N Latitude: Longitude: 84 25 ' 05 " W

2020 COR ACTION:

EPA ID: GAD990675118

Region:

Action: Remedy Constructed

K39 **ANCHOR WAREHOUSE CO INC CERC-NFRAP** 1000243772 NNE 1170 HOWELL MILL RD RCRA NonGen / NLR GAD056235732 **FINDS**

1/4-1/2 ATLANTA, GA 30318

0.280 mi.

1480 ft. Site 1 of 2 in cluster K

CERC-NFRAP: Relative:

Site ID: 0401491 Lower

Federal Facility: Not a Federal Facility Actual: **NPL Status:** Not on the NPL

962 ft. Non NPL Status: NFRAP-Site does not qualify for the NPL based on existing information

CERCLIS-NFRAP Site Contact Details:

Contact Sequence ID: 4751922.00000 Person ID: 4000275.00000

Contact Sequence ID: 4777071.00000 Person ID: 13002428.00000

Contact Sequence ID: 4822411.00000 Person ID: 4272610.00000

CERCLIS-NFRAP Site Alias Name(s):

Alias Name: ANCHOR WAREHOUSE CO INC

Alias Address: Not reported FULTON, GA

CERCLIS-NFRAP Assessment History:

DISCOVERY Action:

Date Started: 11 Date Completed: 06/01/81 Priority Level: Not reported

Action: PRELIMINARY ASSESSMENT

MAP FINDINGS Map ID

Direction Distance

Elevation Site Database(s) **EPA ID Number**

ANCHOR WAREHOUSE CO INC (Continued)

1000243772

EDR ID Number

Date Started: //

06/01/81 Date Completed:

Priority Level: Low priority for further assessment

SITE INSPECTION Action:

Date Started: Date Completed: 09/06/89

Priority Level: NFRAP-Site does not qualify for the NPL based on existing information

Action: ARCHIVE SITE

Date Started: Date Completed: 09/06/89 Priority Level: Not reported

RCRA NonGen / NLR:

Date form received by agency: 11/19/1980

Facility name: ANCHOR WAREHOUSE CO INC

Facility address: 1170 HOWELL MILL RD

ATLANTA, GA 30318

EPA ID: GAD056235732

P O BOX 93391 MARTECH STA Mailing address:

ATLANTA, GA 30318

Contact: WILLIAM MARTIN

Contact address: P O BOX 93391 MARTECH STA

ATLANTA, GA 30318

Contact country:

Contact telephone: (404) 874-5227 Contact email: Not reported

EPA Region: 04

Classification: Non-Generator

Description: Handler: Non-Generators do not presently generate hazardous waste

Owner/Operator Summary:

Owner/operator name: XXX

Owner/operator address: **OWNERSTREET**

OWNERCITY, WY 99999

Owner/operator country: Not reported (404) 555-1212 Owner/operator telephone: Legal status: Private Owner/Operator Type: Owner Owner/Op start date: Not reported Owner/Op end date: Not reported

OPERNAME Owner/operator name: Owner/operator address: **OPERSTREET**

OPERCITY, WY 99999

Owner/operator country: Not reported Owner/operator telephone: (404) 555-1212 Legal status: Private Owner/Operator Type: Operator Owner/Op start date: Not reported Owner/Op end date: Not reported

Handler Activities Summary:

U.S. importer of hazardous waste: Mixed waste (haz. and radioactive): No

MAP FINDINGS Map ID

Direction Distance

EDR ID Number Elevation Site Database(s) **EPA ID Number**

ANCHOR WAREHOUSE CO INC (Continued)

1000243772

Recycler of hazardous waste: No Transporter of hazardous waste: No Treater, storer or disposer of HW: No Underground injection activity: No On-site burner exemption: No Furnace exemption: No Used oil fuel burner: No Used oil processor: No User oil refiner: No Used oil fuel marketer to burner: No Used oil Specification marketer: No Used oil transfer facility: No Used oil transporter: No

Violation Status: No violations found

FINDS:

Registry ID: 110005668278

Environmental Interest/Information System

RCRAInfo is a national information system that supports the Resource Conservation and Recovery Act (RCRA) program through the tracking of events and activities related to facilities that generate, transport, and treat, store, or dispose of hazardous waste. RCRAInfo allows RCRA program staff to track the notification, permit, compliance, and corrective action activities required under RCRA.

K40 **A-ACTION INC/ENTERPRIZE ZONE #9 GA NON-HSI** U003728289 NNE 1170 HOWELL MILL RD **UST** N/A ATLANTA, GA 30325 **Financial Assurance**

1/4-1/2 0.280 mi.

1480 ft. Site 2 of 2 in cluster K

NON HSI: Relative: Latitude: Lower

33.4723 Longitude: -84.2445 Actual: Ground Water Pathway Score: 0.20

962 ft. On-Site Pathway Score: 8.3 Report Date: Not reported Additional Info: Not reported Contamination: Not reported

Facility:

Facility Id: 9060727 Facility Status: Closed Not Marked Facility Type: District: PIRT 5 Contact Id: 534 Owner Name: **BILL SMITH**

680 MURPHY AVE C-24 Owner Address:

Owner City: **ATLANTA** Owner State: GΑ Owner Zip: 30310

Owner City, St, Zip: ATLANTA, GA 30310 Owner Telephone: 404-752-5686

Direction Distance Elevation

tion Site Database(s) EPA ID Number

A-ACTION INC/ENTERPRIZE ZONE # 9 (Continued)

U003728289

EDR ID Number

Tanks:

Tank ID:

Status: Upgrade Repair Not Marked

Status Date: Not reported

Tank ID:

Status: Installed
Status Date: Not reported

Tank ID:

Status: Removed From Ground

Status Date: 01/01/1988

Tank ID: 1
Product1: Gas

Material: Not Marked/Unknown

Capacity: 3000
Pipe Material: Not Marked
Pipe Type: Not Marked
Overfill Protection: Not reported
Overfill Installed: Not reported
Tank Exempt From Spill: Not reported
Date Spill Device Installed: Not reported

Tank ID: 2

Status: Upgrade Repair Not Marked

Status Date: Not reported

Tank ID: 2

Status: Installed
Status Date: Not reported

Tank ID:

Status: Removed From Ground

Status Date: 01/01/1988

Tank ID: 2 Product1: Gas

Material: Not Marked/Unknown

Capacity: 3000
Pipe Material: Not Marked
Pipe Type: Not Marked
Overfill Protection: Not reported
Overfill Installed: Not reported
Tank Exempt From Spill: Not reported
Date Spill Device Installed: Not reported

GA Financial Assurance 1:

Region:

Facility ID: 9060727 Financial Responsibility: Not Marked

Direction Distance

Distance Elevation Site EDR ID Number

Database(s) EPA ID Number

41 643 10TH STREET LUST \$110591371

N/A

N/A

N/A

East 643 10TH STREET 1/4-1/2 ATLANTA, GA 30318

0.288 mi. 1523 ft.

Relative: LUST:

Lower Facility ID: 10001886

Leak ID:

Actual: Description: Confirmed Release 955 ft. Cleanup Status: NFA - Clean Closure

Date Received: 09/16/2010
Project Officer: Wallace,Ronald J

42 630 10TH STREET NW AND 937 FIELDER AVENUE NW GA NON-HSI S117361592

East 630 10TH STREET NW AND 937 FIELDER AVENUE NW

1/4-1/2 ATLANTA, GA 30318

0.300 mi. 1582 ft.

Relative: NON HSI:

Lower Latitude: 33.78111

Longitude: 84.407778

Actual: Ground Water Pathway Score: 6.50

957 ft. On-Site Pathway Score: 17.80

On-Site Pathway Score: 17.80
Report Date: 08/13/2014
Additional Info: Not reported
Contamination: tetrachloroethylene

43 973 MARIETTA STREET PROPERTY GA NON-HSI S109261575

SE 973 MARIETTA STREET NW

1/4-1/2 ATLANTA, GA

0.309 mi. 1634 ft.

Relative: NON HSI:

HigherLatitude:33.77888

Actual: Ground Water Pathway Score: 8.50
983 ft. On-Site Pathway Score: 11.90

Report Date: 07/15/2008
Additional Info: Not reported
Contamination: Isopropylbenzene

 L44
 CRAFTTIME, INC.
 GA NON-HSI
 \$104819386

 NE
 650 ETHEL STREET
 N/A

NE 650 ETHEL STREET 1/4-1/2 ATLANTA, GA 30318

0.325 mi.

1715 ft. Site 1 of 2 in cluster L

Relative: NON HSI:

Lower Latitude: Not reported Longitude: Not reported

Actual: Ground Water Pathway Score: 0.81

926 ft. On-Site Pathway Score: 19.75

Report Date: 09/01/1999
Additional Info: Not reported

Direction Distance

Distance Elevation Site EDR ID Number Database(s) EPA ID Number

CRAFTTIME, INC. (Continued) S104819386

Contamination: lead

L45 VICK WHOLESALE, INC. GA NON-HSI S103439869

673 ETHEL ST N/A

1/4-1/2 ATLANTA, GA 30309

0.327 mi.

ENE

1729 ft. Site 2 of 2 in cluster L

Relative: NON HSI:

 Lower
 Latitude:
 33.7834

 Longitude:
 84.4098

 Actual:
 Ground Water Pathway Score:
 3.3

Actual: Ground Water Pathway Score: 3.3 926 ft. On-Site Pathway Score: 6.7

Report Date: 11/01/1998
Additional Info: Not reported
Contamination: Not reported

46 ELALBA ASSOCIATES, LLC, PROPERTY OF GA NON-HSI S111312095 NNE 691 14TH STREET BROWNFIELDS N/A

1/4-1/2 ATLANTA, GA 30318

0.336 mi. 1772 ft.

Relative: NON HSI:

 Lower
 Latitude:
 33.78694

 Longitude:
 84.410000

 Actual:
 Ground Water Pathway Score:
 6.50

 938 ft.
 On-Site Pathway Score:
 20.00

On-Site Pathway Score: 20.00
Report Date: 12/16/2011
Additional Info: Not reported

Contamination: H2O tetrachloroethene:OS barium

BROWNFIELD:

Acreage: 1.67
Risk: Residential
Restricted: Not-Restricted

RRS Code: 1-2 Status: N-HSI Date PPCAP Approved: 09/01/2011 Date PPCSR Approved: 01/10/2014

47 637 8TH STREET NW GA NON-HSI S111277728 ESE 637 8TH STREET NW N/A

1/4-1/2 ATLANTA, GA 30318

0.337 mi. 1777 ft.

Relative: NON HSI:

 Lower
 Latitude:
 33.78000

 Longitude:
 84.407778

 Actual:
 Ground Water Pathway Score:
 2.40

 959 ft.
 On-Site Pathway Score:
 12.60

 Report Date:
 07/15/2011

Report Date: 07/15/2011 Additional Info: Not reported

Direction Distance

Distance Elevation Site EDR ID Number

Database(s) EPA ID Number

637 8TH STREET NW (Continued) S111277728

Contamination: trichloroethene

 48
 BEST FOR LESS
 FINDS 1006778935

 East
 1001 NORTHSIDE DR
 LUST N/A

1/4-1/2 ATLANTA, GA 30318

0.346 mi. 1828 ft.

Relative: FINDS:

Lower

Registry ID: 110013482711

Actual: 956 ft.

Environmental Interest/Information System

GEIMS (Geographic Environmental Information Management System) provides the EPA and Public a single point of access to core data for all facilities and sites regulated or monitored by the EPA and a single system for the reporting of all environmental data.

LUST:

Facility ID: 00601139

Leak ID:

Description: Confirmed Release
Cleanup Status: NFA - Remediation
Date Received: 02/19/1993
Project Officer: Li,Yonghong June

49 660 670 14TH STREET BROWNFIELDS S112834577
NE 660 670 14TH ST. N/A

NE 660 670 14TH ST. 1/4-1/2 ATLANTA, GA

0.357 mi.

1883 ft.

Relative: BROWNFIELD:

Lower Acreage: 1.06

Risk: To be Determined

Actual: Restricted: To be Determined

923 ft. RRS Code: Not reported

Status: N-HSI
Date PPCAP Approved: 01/25/2013
Date PPCSR Approved: Not reported

50 650 14TH STREET UST U004141788
NE 650 14TH STREET BROWNFIELDS N/A

1/4-1/2 ATLANTA, GA 30318

0.380 mi. 2008 ft.

Relative: Facility:

Lower Facility Id: 10001468

Facility Status: Closed

Actual: Facility Type: Not reported
915 ft. District: PIRT 5

Contact Id: 56115

Financial Assurance

Direction Distance

Elevation Site Database(s) EPA ID Number

650 14TH STREET (Continued)

U004141788

EDR ID Number

Owner Name: PROGRESSIVE LIGHTING
Owner Address: 625 BRASELTON PARKWAY

Owner City: BRASELTON

Owner State: GA
Owner Zip: 30517

Owner City, St, Zip: BRASELTON, GA 30517

Owner Telephone: 770-476-8537

Tanks:

Tank ID:

Status: Installed Date Unknown

Status Date: Not reported

Tank ID:

Status: Removed From Ground

Status Date: 09/11/2007

Tank ID:

Product1: Not Marked/Tank Removed

Material: Unknown
Capacity: 2000
Pipe Material: Unknown
Pipe Type: Not reported

Overfill Protection: No

Overfill Installed: Not reported

Tank Exempt From Spill: No

Date Spill Device Installed: Not reported

BROWNFIELD:

Acreage: 1.48

Risk: To be Determined
Restricted: To be Determined
RRS Code: Not reported
Status: HSI

Date PPCAP Approved: 09/01/2011 Date PPCSR Approved: Not reported

GA Financial Assurance 1:

Region:

Facility ID: 10001468
Financial Responsibility: Not Marked

51 FORMER GAS STATION ENE 1090 NORTHSIDE DR NW 1/4-1/2 ATLANTA, GA 30324

0.380 mi. 2009 ft.

Relative: LUST:

Lower Facility ID: 10002126

Leak ID:

Actual: Description: Confirmed Release 919 ft. Cleanup Status: NFA - No Further Action

Date Received: 08/23/2012
Project Officer: Wallace,Ronald J

LUST

S112089374

N/A

Direction Distance

Distance Elevation Site EDR ID Number

Database(s) EPA ID Number

M52 SPACEMAX STORAGE INST CONTROL S109113623
NE 680 14TH ST. NW BROWNFIELDS N/A

1/4-1/2 ATLANTA, GA

0.385 mi.

2032 ft. Site 1 of 2 in cluster M

Relative: INST CONTROL:

Lower Risk: Non-Residential Restricted: Restricted

Actual: RRS Code: 3

918 ft.

BROWNFIELD:

Acreage: 0.9

Risk: Non-Residential
Restricted: Restricted
RRS Code: 3
Status: HSI
Date PPCAP Approved: 07/06/2007
Date PPCSR Approved: 03/13/2009

N53 PROPOSED BROADSTONE WEST APARTMENTS TRACT 3 GA NON-HSI

SE 935 WEST MARIETTA STREET N/A

1/4-1/2 ATLANTA, GA 30318

0.396 mi.

2092 ft. Site 1 of 5 in cluster N

Relative: NON HSI:

 Higher
 Latitude:
 33.79888

 Longitude:
 84.408889

 Actual:
 Ground Water Pathway Score:
 7.93

 985 ft.
 On-Site Pathway Score:
 14.81

Report Date: 04/08/2008
Additional Info: Not reported
Contamination: Trichloroethene

2.46

N54 M STREET CONDOMINIUMS,PROPERTY BROWNFIELDS \$107914159

SE 913, 921, 935, 951 WEST MARIETTA ST, 840, 846, 860 3TH ST, 8

1/4-1/2 ATLANTA, GA

0.396 mi.

2092 ft. Site 2 of 5 in cluster N

Relative: BROWNFIELD: Acreage:

Risk: To be Determined

Actual: Restricted: To be Determined 985 ft. RRS Code: Not reported

Status: N-HSI
Date PPCAP Approved: Not reported
Date PPCSR Approved: Not reported

S109144890

N/A

Direction Distance

EDR ID Number Elevation Site **EPA ID Number** Database(s)

N55 935, 945, 953 MARIETTA STREET GA NON-HSI S106854553 SE

935, 945, 953 MARIETTA STREET N/A

1/4-1/2 ATLANTA, GA 30318

0.396 mi.

2092 ft. Site 3 of 5 in cluster N

NON HSI: Relative:

Higher Latitude: 33.76944 Longitude: 84.407778 Actual: Ground Water Pathway Score: 3.30 985 ft. On-Site Pathway Score: 19.80

Report Date: 12/04/2004 Additional Info: Not reported Contamination: 1,2-Dichloroethane

FOSTER STREET SITE 56 **GA NON-HSI** S109350686

North 790 HUFF ROAD 1/4-1/2 ATLANTA, GA 30318

0.404 mi. 2134 ft.

NON HSI: Relative:

Latitude: 33.78777 Higher

Longitude: 84.413889 Actual: Ground Water Pathway Score: 8.10 983 ft. On-Site Pathway Score: Deferred Report Date: 10/10/2008

Additional Info: Not reported

Contamination: lead

BROWNFIELD:

Acreage: 3.48 Risk: Residential Restricted: Not-Restricted

RRS Code: 1-2 N-HSI Status: Date PPCAP Approved: 10/07/2009 Date PPCSR Approved: 10/09/2012

Acreage: 3.48

To be Determined Risk: Restricted: To be Determined RRS Code: Not reported Withdrawn N-HSI Status: Date PPCAP Approved: Not reported Date PPCSR Approved: Not reported

M57 **SWIFT ADHESIVES & COATINGS CERC-NFRAP** 1015733246 667 14TH ST NW RCRA NonGen / NLR GAD000222216 ΝE

1/4-1/2 ATLANTA, GA 30318

0.406 mi.

2145 ft. Site 2 of 2 in cluster M

CERC-NFRAP: Relative:

Site ID: 0401229 Lower

Federal Facility: Not a Federal Facility Actual: NPL Status: Not on the NPL

913 ft. Non NPL Status: NFRAP-Site does not qualify for the NPL based on existing information

BROWNFIELDS

N/A

Direction Distance Elevation

on Site Database(s) EPA ID Number

SWIFT ADHESIVES & COATINGS (Continued)

1015733246

EDR ID Number

CERCLIS-NFRAP Site Contact Details:

Contact Sequence ID: 4757164.00000
Person ID: 4000275.00000

Contact Sequence ID: 4781419.00000
Person ID: 13002428.00000

Contact Sequence ID: 4822621.00000
Person ID: 4822621.00000

CERCLIS-NFRAP Site Alias Name(s):

Alias Name: SWIFT ADHESIVES & COATINGS

Alias Address: Not reported

FULTON, GA

CERCLIS-NFRAP Assessment History:

Action: DISCOVERY

Date Started: / /
Date Completed: 06/01/81
Priority Level: Not reported

Action: PRELIMINARY ASSESSMENT

Date Started: / /
Date Completed: 09/01/82

Priority Level: Low priority for further assessment

Action: SITE INSPECTION

Date Started: // Date Completed: 03/30/89

Priority Level: NFRAP-Site does not qualify for the NPL based on existing information

Action: ARCHIVE SITE

Date Started: //
Date Completed: 03/30/89
Priority Level: Not reported

RCRA NonGen / NLR:

Date form received by agency: 08/18/1980

Facility name: SWIFT ADHESIVES AND COATINGS

Facility address: 667 14TH ST

ATLANTA, GA 30318

EPA ID: GAD000222216

Mailing address: PO BOX 93305 - MARTECH STA

ATLANTA, GA 30318

Contact: E GREEN

Contact address: PO BOX 93305 - MARTECH STA

ATLANTA, GA 30318

Contact country: US

Contact telephone: (404) 876-4851 Contact email: Not reported

EPA Region: 04

Classification: Non-Generator

Description: Handler: Non-Generators do not presently generate hazardous waste

Direction Distance Elevation

tion Site Database(s) EPA ID Number

SWIFT ADHESIVES & COATINGS (Continued)

1015733246

EDR ID Number

Owner/Operator Summary:

Owner/operator name: Not reported
Owner/operator address: OWNERSTREET

OWNERCITY, WY 99999

Owner/operator country: Not reported
Owner/operator telephone: (404) 555-1212

Legal status: Private
Owner/Operator Type: Owner
Owner/Op start date: Not reported
Owner/Op end date: Not reported

Owner/operator name: OPERNAME
Owner/operator address: OPERSTREET

OPERCITY, WY 99999

Owner/operator country:

Owner/operator telephone:

Legal status:

Owner/Operator Type:

Owner/Op start date:

Owner/Op end date:

Not reported

Not reported

Not reported

Handler Activities Summary:

U.S. importer of hazardous waste: No Mixed waste (haz. and radioactive): No Recycler of hazardous waste: No Transporter of hazardous waste: No Treater, storer or disposer of HW: No Underground injection activity: No On-site burner exemption: No Furnace exemption: No Used oil fuel burner: No Used oil processor: No User oil refiner: No Used oil fuel marketer to burner: No Used oil Specification marketer: No Used oil transfer facility: No Used oil transporter: No

. Waste code: U080

. Waste name: METHANE, DICHLORO- (OR) METHYLENE CHLORIDE

Waste code: U226

Waste name: ETHANE, 1,1,1-TRICHLORO- (OR) METHYL CHLOROFORM

Waste code: U228

Waste name: ETHENE, TRICHLORO- (OR) TRICHLOROETHYLENE

Violation Status: No violations found

Direction Distance

Elevation Site Database(s) EPA ID Number

N58 RECYCLING IND OF ATL INC DBA CEN LUST S101643963
SE 950 MARIETTA ST NW SPILLS N/A

1/4-1/2 ATLANTA, GA 30318

0.406 mi.

2146 ft. Site 4 of 5 in cluster N

Relative: LUST:

 Higher
 Facility ID:
 00600262

 Leak ID:
 1

Actual: Description: Confirmed Release 987 ft. Cleanup Status: NFA - No Further Action

Date Received: 07/19/1996

Project Officer: Coughlan, Michael F

Facility ID: 00600262

Leak ID: 2

Description: Confirmed Release
Cleanup Status: NFA - Remediation
Date Received: 08/04/2000
Project Officer: Logan,William E.

Facility ID: 00600262

Leak ID: 3

Description: Confirmed Release
Cleanup Status: NFA - No Further Action

Date Received: 07/21/2003 Project Officer: Logan,William E.

Facility ID: 00600262

Leak ID: 4

Description: Confirmed Release Cleanup Status: NFA - No Further Action

Date Received: 08/29/2003
Project Officer: Logan, William E.

SPILLS:

CTS Number: Not reported Spill Number: 07

UN Number: Not reported UN Number2: Not reported Not reported Report Number: Report Date: Not reported Report Time: Not reported Spill Date: 09/26/94 Spill Time: Not reported Incident Type: Not reported

Material Involved: UNKNOWN:PUNCTURED CYLINDER

Quantity: Not reported Phase: Not reported Radioactive: Not reported

Waterway Impctd: N

Evacuation: Not reported Caller: Not reported Organization: Not reported Org Phone: Not reported Primary Concern: Not reported Not reported Associate Name: Investigation Date: Not reported Not reported Resolved:

EDR ID Number

MAP FINDINGS Map ID

Direction Distance

EDR ID Number Elevation Site Database(s) **EPA ID Number**

RECYCLING IND OF ATL INC DBA CEN (Continued)

S101643963

Closure Date: Not reported Ten Days Follow Up: Not reported Transferred Record: Not reported **Emergency Units:** Not reported Responsible Prty: Not reported RP Contact: Not reported RP Address: Not reported RP Phone: Not reported RP City: Not reported Action Code: Not reported **ERT EMERGENCY** Action: Investigator: Not reported EOC Operator: Not reported Time EOC Notifd: Not reported Time Dispatched: Not reported Complaint Code: Not reported Complaint ID: Not reported **Cmplaint Referred:** Not reported Report Sum: Not reported At: Not reported DDO: Not reported Date Recieved: Not reported Referred: Not reported Substance: Not reported Not reported Location: Source: Not reported Details: Not reported Additional Info: Not reported Incident Type: Not reported Not reported Incident:

N59 **CENTRAL METALS CO** RCRA NonGen / NLR 1000398610 SE 950 MARIETTA ST NW **FINDS** GAD033566704

1/4-1/2 ATLANTA, GA 30318 0.406 mi.

2146 ft. Site 5 of 5 in cluster N

Relative: Higher **Financial Assurance**

Actual: RCRA NonGen / NLR:

EPA ID:

987 ft. Date form received by agency: 11/19/1980

Facility name: CENTRAL METALS COMPANY

Facility address: 950 MARIETTA ST

ATLANTA, GA 30318 GAD033566704

Mailing address: MARIETTA ST ATLANTA, GA 30318

Contact: ALAN COREN Contact address: 950 MARIETTA ST ATLANTA, GA 30318

Contact country: US

Contact telephone: (404) 874-7564 Contact email: Not reported

EPA Region:

Classification: Non-Generator

Handler: Non-Generators do not presently generate hazardous waste Description:

GA NON-HSI

UST

SPILLS BROWNFIELDS

US AIRS

Distance Elevation

Site Database(s) EPA ID Number

CENTRAL METALS CO (Continued)

1000398610

EDR ID Number

Owner/Operator Summary:

Owner/operator name: XXX

Owner/operator address: OWNERSTREET

OWNERCITY, WY 99999

Owner/operator country: Not reported
Owner/operator telephone: (404) 555-1212

Legal status: Private
Owner/Operator Type: Owner
Owner/Op start date: Not reported
Owner/Op end date: Not reported

Owner/operator name: OPERNAME
Owner/operator address: OPERSTREET

OPERCITY, WY 99999

Not reported

Owner/operator country:

Owner/operator telephone:

Legal status:

Owner/Operator Type:

Owner/Op start date:

Not reported

(404) 555-1212

Private

Operator

Not reported

Handler Activities Summary:

Owner/Op end date:

U.S. importer of hazardous waste: No Mixed waste (haz. and radioactive): No Recycler of hazardous waste: No Transporter of hazardous waste: No Treater, storer or disposer of HW: No Underground injection activity: No On-site burner exemption: No Furnace exemption: No Used oil fuel burner: No Used oil processor: No User oil refiner: No Used oil fuel marketer to burner: No Used oil Specification marketer: No Used oil transfer facility: No Used oil transporter: No

. Waste code: NONE . Waste name: None

Violation Status: No violations found

FINDS:

Registry ID: 110001421471

Environmental Interest/Information System

AFS (Aerometric Information Retrieval System (AIRS) Facility Subsystem) replaces the former Compliance Data System (CDS), the National Emission Data System (NEDS), and the Storage and Retrieval of Aerometric Data (SAROAD). AIRS is the national repository for information concerning airborne pollution in the United States. AFS is used to track emissions and compliance data from industrial plants. AFS data are utilized by states to prepare State Implementation Plans to comply with regulatory programs and by EPA as an input for the estimation of total national emissions. AFS is undergoing a major

Direction
Distance

Elevation Site Database(s) EPA ID Number

CENTRAL METALS CO (Continued)

1000398610

EDR ID Number

redesign to support facility operating permits required under Title V of the Clean Air Act.

RCRAInfo is a national information system that supports the Resource Conservation and Recovery Act (RCRA) program through the tracking of events and activities related to facilities that generate, transport, and treat, store, or dispose of hazardous waste. RCRAInfo allows RCRA program staff to track the notification, permit, compliance, and corrective action activities required under RCRA.

AIR MINOR

NON HSI:

Latitude: 33.77694
Longitude: 84.409167
Ground Water Pathway Score: Not reported
On-Site Pathway Score: Not reported
Report Date: 09/01/2001
Additional Info: Not reported
Contamination: Not reported

Latitude: 33.77810
Longitude: 84.408100
Ground Water Pathway Score: 3.16
On-Site Pathway Score: 0.00
Report Date: 02/01/1999
Additional Info: Not reported

Contamination: acetone; 2-butnone; cis-1,2-dichloroethene; 1,2-dichloroethene;

4-methyl-2-pentanone

Facility:

Facility Id: 600262
Facility Status: Closed
Facility Type: Industrial
District: PIRT 5
Contact Id: 6550

Owner Name: CENTRAL METALS COMPANY

Owner Address: 950 MARIETTA ST NW

Owner City: ATLANTA
Owner State: GA
Owner Zip: 30318

Owner City,St,Zip: ATLANTA, GA 30318

Owner Telephone: 40-4874-7564

Tanks:

Tank ID:

Status: Upgrade Repair Not Marked

Status Date: Not reported

Tank ID:

Status: Removed From Ground

Status Date: 07/01/1996

Tank ID: 1

Status: Installed
Status Date: 03/27/1961

Direction Distance

Elevation Site Database(s) EPA ID Number

CENTRAL METALS CO (Continued)

1000398610

EDR ID Number

Tank ID: 1

Product1: Diesel

Material: Not Marked/Unknown

Capacity: 8000
Pipe Material: Not Marked
Pipe Type: Not Marked
Overfill Protection: Not reported
Overfill Installed: Not reported
Tank Exempt From Spill: Not reported
Date Spill Device Installed: Not reported

Tank ID:

Status: Upgrade Repair Not Marked

Status Date: 02/22/2001

Tank ID: 2

Status: Removed From Ground

Status Date: 01/11/2000

Tank ID: 2

Status: Installed Status Date: 03/24/1973

Tank ID: 2
Product1: Diesel

Material: Cathodically Protected Steel

Capacity: 10000
Pipe Material: Galvanized Steel
Pipe Type: Not Marked

Overfill Protection:

Overfill Installed:

Tank Exempt From Spill:

Date Spill Device Installed:

Not Marked
10/31/1989

Not reported
01/06/3189

Tank ID: 3

Status: Upgrade Repair Not Marked

Status Date: Not reported

Tank ID: 3

Status: Removed From Ground

Status Date: 06/12/1996

 Tank ID:
 3

 Status:
 Installed

 Status Date:
 03/23/1978

Tank ID: 3
Product1: Diesel

Material: Not Marked/Unknown

Capacity: 10000
Pipe Material: Not Marked
Pipe Type: Not Marked
Overfill Protection: Not reported
Overfill Installed: Not reported
Tank Exempt From Spill: Not reported
Date Spill Device Installed: Not reported

Direction Distance

Elevation Site Database(s) EPA ID Number

CENTRAL METALS CO (Continued)

Tank ID:

Status:InstalledStatus Date:Not reported

Tank ID:

Status: Removed From Ground Date Unknown

Status Date: Not reported

Tank ID:

Status: Upgrade Repair Not Marked

Status Date: Not reported

Tank ID: 4
Product1: Diesel

Material: Marked Unknown

Capacity: 10000
Pipe Material: Unknown
Pipe Type: Not Marked
Overfill Protection: Yes

Overfill Installed: Not reported

Tank Exempt From Spill: Yes
Date Spill Device Installed: Not reported

Tank ID:

Status: Installed Date Unknown

Status Date: Not reported

Tank ID:

Status: Removed From Ground

Status Date: 06/11/2003

Tank ID: 5
Product1: Diesel
Material: Unknown
Capacity: 8000
Pipe Material: Unknown
Pipe Type: Not reported

Overfill Protection: No

Overfill Installed: Not reported

Tank Exempt From Spill: No

Date Spill Device Installed: Not reported

Tank ID: 6

Status: Installed Date Unknown

Status Date: Not reported

Tank ID:

Status: Removed From Ground

Status Date: 06/11/2003

Tank ID: 6
Product1: Used Oil
Material: Unknown
Capacity: 500
Pipe Material: Not reported

Pipe Type: Not reported Overfill Protection: No

EDR ID Number

1000398610

Direction Distance

Elevation Site Database(s) EPA ID Number

CENTRAL METALS CO (Continued)

1000398610

EDR ID Number

Overfill Installed: Not reported

Tank Exempt From Spill: No

Date Spill Device Installed: Not reported

Tank ID:

Status: Installed
Status Date: Not reported

Tank ID:

Status: Removed From Ground

Status Date: 07/31/2003

Tank ID: 7
Product1: Diesel
Material: Bare Steel
Capacity: 10000
Pipe Material: Unknown
Pipe Type: Not Marked

Overfill Protection: No

Overfill Installed: Not reported

Tank Exempt From Spill: No

Date Spill Device Installed: Not reported

SPILLS:

CTS Number: Not reported

Spill Number: 07

UN Number: Not reported UN Number2: Not reported Report Number: Not reported Report Date: Not reported Report Time: Not reported Spill Date: 09/26/94 Spill Time: Not reported Incident Type: Not reported

Material Involved: UNKNOWN:PUNCTURED CYLINDER

Quantity: Not reported Phase: Not reported Radioactive: Not reported

Waterway Impctd: N

Not reported Evacuation: Caller: Not reported Organization: Not reported Not reported Org Phone: Primary Concern: Not reported Not reported Associate Name: Investigation Date: Not reported Not reported Resolved: Closure Date: Not reported Ten Days Follow Up: Not reported Transferred Record: Not reported **Emergency Units:** Not reported Responsible Prty: Not reported RP Contact: Not reported RP Address: Not reported RP Phone: Not reported RP City: Not reported

MAP FINDINGS Map ID

Direction Distance

EDR ID Number Elevation Site Database(s) **EPA ID Number**

CENTRAL METALS CO (Continued)

1000398610

Action Code: Not reported ERT EMERGENCY Action: Investigator: Not reported **EOC Operator:** Not reported Time EOC Notifd: Not reported Time Dispatched: Not reported Complaint Code: Not reported Complaint ID: Not reported Cmplaint Referred: Not reported Report Sum: Not reported Not reported At: DDO: Not reported Not reported Date Recieved: Referred: Not reported Not reported Substance: Location: Not reported Not reported Source: Details: Not reported Additional Info: Not reported Incident Type: Not reported Incident: Not reported

BROWNFIELD:

10.91 Acreage:

To be Determined Risk: Restricted: To be Determined RRS Code: Not reported Status: N-HSI Date PPCAP Approved: Not reported Date PPCSR Approved: Not reported

AIRS (AFS):

Airs Minor Details:

EPA plant ID: 110001421471

CENTRAL METALS CO Plant name: Plant address: 950 MARIETTA ST NW ATLANTA, GA 30318

FULTON County: Region code: 04 Dunn & Bradst #: 616810669 Air quality cntrl region: 056 Sic code: 5093

Sic code desc: SCRAP AND WASTE MATERIALS

North Am. industrial classf: Not reported NAIC code description: Not reported

IN COMPLIANCE - CERTIFICATION Default compliance status:

POTENTIAL UNCONTROLLED EMISSIONS < 100 TONS/YEAR Default classification:

ALL OTHER FACILITIES NOT OWNED OR OPERATED BY A FEDERAL, STATE, OR Govt facility:

LOCAL GOVERNMENT

Current HPV: Not reported

Compliance and Enforcement Major Issues: Air program: SIP SOURCE

Distance EDR ID Number
Elevation Site EDR ID Number
Database(s) EPA ID Number

CENTRAL METALS CO (Continued)

1000398610

National action type: Not reported Date achieved: 00000
Penalty amount: Not reported

Air program: SIP SOURCE
National action type: Not reported
Date achieved: 00000
Penalty amount: Not reported

Air program: SIP SOURCE
National action type: Not reported
Date achieved: 00000
Penalty amount: Not reported

Historical Compliance Minor Sources:

State compliance status: IN COMPLIANCE - CERTIFICATION

Hist compliance date: 1402
Air prog code hist file: SIP SOURCE

State compliance status: IN COMPLIANCE - CERTIFICATION

Hist compliance date: 1401

Air prog code hist file: SIP SOURCE

State compliance status: IN COMPLIANCE - CERTIFICATION

Hist compliance date: 1303

Air prog code hist file: SIP SOURCE

State compliance status: IN COMPLIANCE - CERTIFICATION

Hist compliance date: 1301

Air prog code hist file: SIP SOURCE

State compliance status: IN COMPLIANCE - CERTIFICATION

Hist compliance date: 1204

Air prog code hist file: SIP SOURCE

State compliance status: IN COMPLIANCE - CERTIFICATION

Hist compliance date: 1202

Air prog code hist file: SIP SOURCE

State compliance status: IN COMPLIANCE - CERTIFICATION

Hist compliance date: 1104
Air prog code hist file: SIP SOURCE

State compliance status: IN COMPLIANCE - INSPECTION

Hist compliance date: 1403

Air prog code hist file: CFC TRACKING

State compliance status: IN COMPLIANCE - INSPECTION

Hist compliance date: 1401

Air prog code hist file: CFC TRACKING

State compliance status: IN COMPLIANCE - INSPECTION

Hist compliance date: 1303

Air prog code hist file: CFC TRACKING

State compliance status: IN COMPLIANCE - INSPECTION

Hist compliance date: 1302

Direction Distance Elevation

tance EDR ID Number vation Site Database(s) EPA ID Number

CENTRAL METALS CO (Continued)

1000398610

Air prog code hist file: CFC TRACKING

State compliance status: IN COMPLIANCE - INSPECTION

Hist compliance date: 1204

Air prog code hist file: CFC TRACKING

State compliance status: IN COMPLIANCE - INSPECTION

Hist compliance date: 1202

Air prog code hist file: CFC TRACKING

State compliance status: IN COMPLIANCE - INSPECTION

Hist compliance date: 1201

Air prog code hist file: CFC TRACKING

State compliance status: IN COMPLIANCE - INSPECTION

Hist compliance date: 1403 Air prog code hist file: PSD

State compliance status: IN COMPLIANCE - INSPECTION

Hist compliance date: 1401 Air prog code hist file: PSD

State compliance status: IN COMPLIANCE - INSPECTION

Hist compliance date: 1303 Air prog code hist file: PSD

State compliance status: IN COMPLIANCE - INSPECTION

Hist compliance date: 1302 Air prog code hist file: PSD

State compliance status: IN COMPLIANCE - INSPECTION

Hist compliance date: 1204 Air prog code hist file: PSD

State compliance status: IN COMPLIANCE - INSPECTION

Hist compliance date: 1202 Air prog code hist file: PSD

State compliance status: IN COMPLIANCE - INSPECTION

Hist compliance date: 1201 Air prog code hist file: PSD

State compliance status: IN COMPLIANCE - CERTIFICATION

Hist compliance date: 1403

Air prog code hist file: SIP SOURCE

State compliance status: IN COMPLIANCE - CERTIFICATION

Hist compliance date: 1304

Air prog code hist file: SIP SOURCE

State compliance status: IN COMPLIANCE - CERTIFICATION

Hist compliance date: 1302

Air prog code hist file: SIP SOURCE

State compliance status: IN COMPLIANCE - CERTIFICATION

Hist compliance date: 1203

Air prog code hist file: SIP SOURCE

Direction Distance Elevation

ance EDR ID Number vation Site Database(s) EPA ID Number

CENTRAL METALS CO (Continued)

1000398610

State compliance status: IN COMPLIANCE - CERTIFICATION

Hist compliance date: 1201
Air prog code hist file: SIP SOURCE

State compliance status: IN COMPLIANCE - INSPECTION

Hist compliance date: 1402

Air prog code hist file: CFC TRACKING

State compliance status: IN COMPLIANCE - INSPECTION

Hist compliance date: 1304

Air prog code hist file: CFC TRACKING

State compliance status: IN COMPLIANCE - INSPECTION

Hist compliance date: 1301

Air prog code hist file: CFC TRACKING

State compliance status: IN COMPLIANCE - INSPECTION

Hist compliance date: 1203

Air prog code hist file: CFC TRACKING

State compliance status: IN COMPLIANCE - INSPECTION

Hist compliance date: 1104

Air prog code hist file: CFC TRACKING

State compliance status: IN COMPLIANCE - INSPECTION

Hist compliance date: 1402 Air prog code hist file: PSD

State compliance status: IN COMPLIANCE - INSPECTION

Hist compliance date: 1304 Air prog code hist file: PSD

State compliance status: IN COMPLIANCE - INSPECTION

Hist compliance date: 1301 Air prog code hist file: PSD

State compliance status: IN COMPLIANCE - INSPECTION

Hist compliance date: 1203 Air prog code hist file: PSD

State compliance status: IN COMPLIANCE - INSPECTION

Hist compliance date: 1104 Air prog code hist file: PSD

Compliance & Violation Data by Minor Sources:
Air program code: SIP SOURCE
Plant air program pollutant: OTHER

Default pollutant classification: POTENTIAL UNCONTROLLED EMISSIONS < 100 TONS/YEAR

Def. poll. compliance status: IN COMPLIANCE - CERTIFICATION

Def. attainment/non attnmnt: ATTAINMENT AREA FOR GIVEN POLLUTANT

Repeat violator date: Not reported Turnover compliance: Not reported

Air program code: SIP SOURCE

Plant air program pollutant: TOTAL PARTICULATE MATTER

Default pollutant classification: POTENTIAL UNCONTROLLED EMISSIONS < 100 TONS/YEAR

Def. poll. compliance status: IN COMPLIANCE - INSPECTION

Direction Distance

Elevation Site Database(s) EPA ID Number

CENTRAL METALS CO (Continued)

1000398610

EDR ID Number

Def. attainment/non attnmnt: ATTAINMENT AREA FOR GIVEN POLLUTANT

Repeat violator date: Not reported Turnover compliance: Not reported

Air program code: SIP SOURCE
Plant air program pollutant: VISIBLE EMISSIONS

Default pollutant classification: POTENTIAL UNCONTROLLED EMISSIONS < 100 TONS/YEAR

Def. poll. compliance status: IN COMPLIANCE - INSPECTION

Def. attainment/non attnmnt: ATTAINMENT AREA FOR GIVEN POLLUTANT

Repeat violator date: Not reported Turnover compliance: Not reported

Air program code: SIP SOURCE

Plant air program pollutant: VOLATILE ORGANIC COMPOUNDS

Default pollutant classification: POTENTIAL UNCONTROLLED EMISSIONS < 100 TONS/YEAR

Def. poll. compliance status: IN COMPLIANCE - INSPECTION

Def. attainment/non attnmnt: Not reported Repeat violator date: Not reported Turnover compliance: Not reported

Air program code: CFC TRACKING

Plant air program pollutant: CHLOROFLUOROCARBONS

Default pollutant classification: POTENTIAL UNCONTROLLED EMISSIONS < 100 TONS/YEAR

Def. poll. compliance status: IN COMPLIANCE - INSPECTION

Def. attainment/non attnmnt: ATTAINMENT AREA FOR GIVEN POLLUTANT

Repeat violator date: Not reported Turnover compliance: Not reported

Air program code: PSD

Plant air program pollutant: CHLOROFLUOROCARBONS

Default pollutant classification: POTENTIAL UNCONTROLLED EMISSIONS < 100 TONS/YEAR

Def. poll. compliance status: IN COMPLIANCE - SOURCE TEST

Def. attainment/non attnmnt: ALL OTHER NON-ATTAINMENT FOR PRIMARY AND SECONDARY STANDARDS

Repeat violator date: Not reported Turnover compliance: Not reported

Air program code: PSD Plant air program pollutant: OTHER

Default pollutant classification: POTENTIAL UNCONTROLLED EMISSIONS < 100 TONS/YEAR

Def. poll. compliance status: IN COMPLIANCE - INSPECTION

Def. attainment/non attnmnt: ATTAINMENT AREA FOR GIVEN POLLUTANT

Repeat violator date: Not reported Turnover compliance: Not reported

Air program code: PSD

Plant air program pollutant: TOTAL PARTICULATE MATTER

Default pollutant classification: POTENTIAL UNCONTROLLED EMISSIONS < 100 TONS/YEAR

Def. poll. compliance status: IN COMPLIANCE - INSPECTION

Def. attainment/non attnmnt: ATTAINMENT AREA FOR GIVEN POLLUTANT

Repeat violator date: Not reported Turnover compliance: Not reported

Air program code: PSD

Plant air program pollutant: VISIBLE EMISSIONS

Default pollutant classification: POTENTIAL UNCONTROLLED EMISSIONS < 100 TONS/YEAR

Def. poll. compliance status: IN COMPLIANCE - INSPECTION

Def. attainment/non attnmnt: ATTAINMENT AREA FOR GIVEN POLLUTANT

MAP FINDINGS Map ID

Direction Distance

EDR ID Number Elevation Site Database(s) **EPA ID Number**

CENTRAL METALS CO (Continued)

1000398610

U003004190

N/A

GA NON-HSI

Repeat violator date: Not reported Not reported Turnover compliance:

PSD Air program code:

VOLATILE ORGANIC COMPOUNDS Plant air program pollutant:

Default pollutant classification: POTENTIAL UNCONTROLLED EMISSIONS < 100 TONS/YEAR

IN COMPLIANCE - INSPECTION Def. poll. compliance status:

Def. attainment/non attnmnt: Not reported Repeat violator date: Not reported Turnover compliance: Not reported

GA Financial Assurance 1:

Region: Facility ID: 600262 Financial Responsiblity: Self Insured

BETTER BRANDS OF ATLANTA INC 60

SSE **755 JEFFERSON ST NW LUST** ATLANTA, GA 30318 UST 1/4-1/2 0.406 mi. **BROWNFIELDS** 2146 ft. **Financial Assurance**

33.77416

NON HSI: Relative: Latitude: Lower

Longitude: 84.411944 Actual: Ground Water Pathway Score: 7.93 960 ft. On-Site Pathway Score: 0.00

Report Date: 12/06/2006 Additional Info: Not reported Contamination: Trichloroethylene

LUST:

Facility ID: 09000631

Leak ID:

Description: Confirmed Release Cleanup Status: NFA - No Further Action

07/23/1990 Date Received: Project Officer: Mims, James

Facility ID: 09000631

Leak ID:

Confirmed Release Description: Cleanup Status: NFA - No Further Action

Date Received: 08/25/1992 Project Officer: Mims, James

Facility ID: 09000631

Leak ID:

Description: Suspected Release Cleanup Status: NFA - Suspected Release

10/02/2002 Date Received: Project Officer: Burris, Stephen B

Facility ID: 09000631

Leak ID:

Description: Confirmed Release Cleanup Status: NFA - No Further Action

Direction
Distance

Elevation Site Database(s) EPA ID Number

BETTER BRANDS OF ATLANTA INC (Continued)

U003004190

EDR ID Number

Date Received: 07/16/2003 Project Officer: Mayila,Ferdinand

Facility ID: 09000631

Leak ID: 5

Description: Confirmed Release
Cleanup Status: NFA - No Further Action

Date Received: 01/17/2007
Project Officer: Wallace,Ronald J

Facility:

Facility Id: 9000631
Facility Status: Closed
Facility Type: Commercial
District: PIRT 5
Contact Id: 1958

Owner Name: BETTER BRANDS OF ATLANTA INC

Owner Address: 755 JEFFERSON ST NW

Owner City: ATLANTA
Owner State: GA
Owner Zip: 30318

Owner City, St, Zip: ATLANTA, GA 30318

Owner Telephone: 404-870-9270

Tanks:

Tank ID:

Status: Upgrade Repair Not Marked

Status Date: Not reported

Tank ID:

Status: Removed From Ground

Status Date: 06/10/1998

Tank ID: 1

Status: Installed Status Date: 04/03/1980

Tank ID: 1
Product1: Diesel
Material: Bare Steel
Capacity: 30000

Pipe Material: Galvanized Steel
Pipe Type: Pressure
Overfill Protection: Not reported
Overfill Installed: 06/25/1990
Tank Exempt From Spill: Not reported
Date Spill Device Installed: 06/25/1990

Tank ID:

Status: Upgrade Repair Not Marked

Status Date: Not reported

Tank ID: 2

Status: Removed From Ground

Status Date: 06/10/1998

Tank ID: 2

Direction Distance

Elevation Site Database(s) EPA ID Number

BETTER BRANDS OF ATLANTA INC (Continued)

Status: Installed Status Date: 04/03/1980

Tank ID: 2
Product1: Gas
Material: Bare Steel
Capacity: 12000

Pipe Material: Galvanized Steel

Pipe Type: Suction: Valve At The Tank

Overfill Protection:

Overfill Installed:

Overfill Installed:

Tank Exempt From Spill:

Date Spill Device Installed:

O6/25/1990

Not reported

O6/25/1990

Tank ID: 3

Status: Removed From Ground

Status Date: 03/25/2003

Tank ID:

Status: Temporarily Out Of Use

Status Date: 02/27/2003

Tank ID:

Status: Upgrade Repair Not Marked

Status Date: 08/24/2000

Tank ID:

Status: Installed Status Date: 04/03/1980

Tank ID: 3
Product1: Used Oil

Material: Cathodically Protected Steel

Capacity: 560

Pipe Material: Cathodically Protected

Pipe Type: Gravity Fed
Overfill Protection: Yes
Overfill Installed: Not reported
Tank Exempt From Spill: Yes
Date Spill Device Installed: 06/25/1990

Tank ID:

Status: Removed From Ground

Status Date: 01/24/2007

Tank ID:

Status: Temporarily Out Of Use

Status Date: 10/05/2004

Tank ID:

Status: Upgrade Repair Not Marked

Status Date: 09/18/2001

Tank ID: 4

Status: Installed
Status Date: 04/03/1980

EDR ID Number

U003004190

Direction Distance Elevation

ation Site Database(s) EPA ID Number

BETTER BRANDS OF ATLANTA INC (Continued)

U003004190

EDR ID Number

Tank ID: 4
Product1: Other

Material: Cathodically Protected Steel

Capacity: 1000

Pipe Material: Cathodically Protected
Pipe Type: Suction: Valve At The Tank

Overfill Protection:

Overfill Installed:

Overfill Installed:

Tank Exempt From Spill:

Date Spill Device Installed:

O5/15/1998

Not reported

05/15/1998

Tank ID:

Status: Removed From Ground

Status Date: 01/24/2007

Tank ID:

Status: Temporarily Out Of Use

Status Date: 10/05/2004

Tank ID: 5

Status: Installed Status Date: 06/11/1998

Tank ID: 5
Product1: Gas
Material: Fiberglass
Capacity: 12000

Pipe Material: Fiberglass Reinforced Plastic Pipe Type: Suction: Valve At The Tank

Overfill Protection: Not reported Overfill Installed: 06/11/1998
Tank Exempt From Spill: Not reported Date Spill Device Installed: 06/11/1998

Tank ID: 6

Status: Removed From Ground

Status Date: 01/24/2007

Tank ID:

Status: Temporarily Out Of Use

Status Date: 10/05/2004

Tank ID: 6

Status: Installed Status Date: 06/11/1998

Tank ID: 6
Product1: Diesel
Material: Fiberglass
Capacity: 12000

Pipe Material: Fiberglass Reinforced Plastic Pipe Type: Suction: Valve At The Tank

Overfill Protection:

Overfill Installed:

Tank Exempt From Spill:

Date Spill Device Installed:

Not reported

06/11/1998

06/11/1998

Direction Distance

EDR ID Number Elevation Site Database(s) **EPA ID Number**

BETTER BRANDS OF ATLANTA INC (Continued)

U003004190

BROWNFIELD:

10.954 Acreage: Risk: Residential Restricted: Not-Restricted

RRS Code: N-HSI Status: Date PPCAP Approved: 10/11/2006 Date PPCSR Approved: 10/31/2007

GA Financial Assurance 1:

Region:

9000631 Facility ID:

Financial Responsiblity: G.U.S.T. Trust Fund

1112 NORTHSIDE DRIVE **GA NON-HSI** S110819934 61

ΝE 1112 NORTHSIDE DRIVE N/A ATLANTA, GA 30318

1/4-1/2 0.407 mi. 2149 ft.

NON HSI: Relative:

33.78583 Latitude: Lower

Longitude: 84.407778 Actual: Ground Water Pathway Score: 6.50 910 ft. On-Site Pathway Score: 11.10

Report Date: 01/28/2011 Additional Info: Not reported Contamination: chlorobenzene

GREYHOUND LINES INC #410026 62 RCRA-SQG 1000507715 ssw 830 NW JEFFERSON ST GAD984306019 **FINDS**

ATLANTA, GA 30318 LUST 1/4-1/2 0.408 mi. **UST** 2156 ft. TIER 2 **Financial Assurance**

Relative:

RCRA-SQG: Lower

Date form received by agency: 05/04/2012

Actual: Facility name: **GREYHOUND LINES INC #410026**

930 ft. Facility address: 830 NW JEFFERSON ST ATLANTA, GA 30318

> GAD984306019 EPA ID: Mailing address: PERIMETER PARK STE E

> KNOXVILLE, TN 37922 Contact: STEVEN ASHBROOK Contact address: PERIMETER PARK STE E

KNOXVILLE, TN 37922

Contact country: Contact telephone: (404) 876-4437

Contact email: WTYUS@GREYHOUND.COM

EPA Region: 04 Private Land type:

Classification: Small Small Quantity Generator

Description: Handler: generates more than 100 and less than 1000 kg of hazardous

waste during any calendar month and accumulates less than 6000 kg of

Direction Distance Elevation

Site Database(s) EPA ID Number

GREYHOUND LINES INC #410026 (Continued)

1000507715

EDR ID Number

hazardous waste at any time; or generates 100 kg or less of hazardous waste during any calendar month, and accumulates more than 1000 kg of hazardous waste at any time

Owner/Operator Summary:

Owner/operator name: GREYHOUND LINES INC
Owner/operator address: VINE ST STE 1400
CINCINNATI, OH 45202

Owner/operator country: US

Owner/operator telephone: Not reported Legal status: Private Owner/Operator Type: Owner Owner/Op start date: 03/18/1987 Owner/Op end date: Not reported

Owner/operator name: GREYHOUND LINES INC

Owner/operator address: Not reported

Not reported

Owner/operator country: US

Owner/operator telephone: Not reported Legal status: Private Owner/Operator Type: Operator Owner/Op start date: 03/18/1987 Owner/Op end date: Not reported

Handler Activities Summary:

U.S. importer of hazardous waste: No Mixed waste (haz. and radioactive): No Recycler of hazardous waste: No Transporter of hazardous waste: No Treater, storer or disposer of HW: No Underground injection activity: No On-site burner exemption: No Furnace exemption: No Used oil fuel burner: No Used oil processor: No User oil refiner: No Used oil fuel marketer to burner: No Used oil Specification marketer: No Used oil transfer facility: No Used oil transporter: No

. Waste code: D001

. Waste name: IGNITABLE WASTE

Historical Generators:

Date form received by agency: 10/29/2009

Site name: GREYHOUND LINES INC #410026

Classification: Small Quantity Generator

Waste code: D001

. Waste name: IGNITABLE WASTE

Date form received by agency: 05/25/2004

Site name: GREYHOUND LINES INC Classification: Small Quantity Generator

MAP FINDINGS Map ID Direction

Distance

Elevation Site Database(s) **EPA ID Number**

GREYHOUND LINES INC #410026 (Continued)

1000507715

EDR ID Number

Waste code: D018 BENZENE Waste name:

Date form received by agency: 02/23/2001

Site name: GREYHOUND LINES INC

Classification: Conditionally Exempt Small Quantity Generator

Waste code:

IGNITABLE WASTE Waste name:

Date form received by agency: 12/04/1991

GREYHOUND LINES INC Site name: Classification: Large Quantity Generator

Facility Has Received Notices of Violations:

Regulation violated: SR - 265.52(f)

Area of violation: Generators - Pre-transport

Date violation determined: 12/20/2000 Date achieved compliance: 02/20/2001 Violation lead agency: State

WRITTEN INFORMAL Enforcement action:

Enforcement action date: 01/12/2001 Enf. disposition status: Not reported Enf. disp. status date: Not reported Enforcement lead agency: State Proposed penalty amount: Not reported Final penalty amount: Not reported Paid penalty amount: Not reported

Regulation violated: SR - 265.16(d)(1)

Area of violation: Generators - Pre-transport

Date violation determined: 12/20/2000 Date achieved compliance: 02/20/2001

Violation lead agency: State

WRITTEN INFORMAL Enforcement action:

Enforcement action date: 01/12/2001 Enf. disposition status: Not reported Enf. disp. status date: Not reported Enforcement lead agency: State Proposed penalty amount: Not reported Final penalty amount: Not reported Paid penalty amount: Not reported

Regulation violated: SR - 265.52(d)

Generators - Pre-transport Area of violation:

Date violation determined: 12/20/2000 Date achieved compliance: 02/20/2001 Violation lead agency: State

WRITTEN INFORMAL Enforcement action:

Enforcement action date: 01/12/2001 Enf. disposition status: Not reported Enf. disp. status date: Not reported Enforcement lead agency: State Proposed penalty amount: Not reported Final penalty amount: Not reported Paid penalty amount: Not reported

Direction Distance Elevation

ation Site Database(s) EPA ID Number

GREYHOUND LINES INC #410026 (Continued)

1000507715

EDR ID Number

Regulation violated: SR - 265.16(d)(2)

Area of violation: Generators - Pre-transport

Date violation determined: 12/20/2000
Date achieved compliance: 02/20/2001
Violation lead agency: State

Enforcement action: WRITTEN INFORMAL

Enforcement action date: 01/12/2001
Enf. disposition status: Not reported
Enf. disp. status date: Not reported
Enforcement lead agency: State
Proposed penalty amount: Not reported
Final penalty amount: Not reported
Paid penalty amount: Not reported

Regulation violated: SR - 265.53

Area of violation: Generators - Pre-transport

Date violation determined: 12/20/2000
Date achieved compliance: 02/20/2001
Violation lead agency: State

Enforcement action: WRITTEN INFORMAL

Enforcement action date:

Enf. disposition status:

Enf. disp. status date:

Enforcement lead agency:

Proposed penalty amount:

Final penalty amount:

Paid penalty amount:

O1/12/2001

Not reported

Not reported

Not reported

Not reported

Not reported

Regulation violated: SR - 279.22(c)

Area of violation: Generators - Pre-transport

Date violation determined: 12/20/2000
Date achieved compliance: 02/20/2001
Violation lead agency: State

Enforcement action: WRITTEN INFORMAL

Enforcement action date: 01/12/2001
Enf. disposition status: Not reported
Enf. disp. status date: Not reported
Enforcement lead agency: State
Proposed penalty amount: Not reported
Final penalty amount: Not reported
Paid penalty amount: Not reported

Regulation violated: SR - 265.52(d)(3)

Area of violation: Generators - Pre-transport

Date violation determined: 12/20/2000
Date achieved compliance: 02/20/2001
Violation lead agency: State

Enforcement action: WRITTEN INFORMAL

Enforcement action date: 01/12/2001
Enf. disposition status: Not reported
Enf. disp. status date: Not reported
Enforcement lead agency: State
Proposed penalty amount: Not reported
Final penalty amount: Not reported
Paid penalty amount: Not reported

Regulation violated: SR - 265.16(c)

Direction Distance Elevation

evation Site Database(s) EPA ID Number

GREYHOUND LINES INC #410026 (Continued)

1000507715

EDR ID Number

Area of violation: Generators - Pre-transport

Date violation determined: 12/20/2000
Date achieved compliance: 02/20/2001
Violation lead agency: State

Enforcement action: WRITTEN INFORMAL

Enforcement action date:

Enf. disposition status:

Enf. disp. status date:

Enforcement lead agency:

Proposed penalty amount:

Final penalty amount:

Paid penalty amount:

Not reported

Not reported

Not reported

Not reported

Not reported

Regulation violated: SR - 265.52(e)

Area of violation: Generators - Pre-transport

Date violation determined: 12/20/2000
Date achieved compliance: 02/20/2001
Violation lead agency: State

Enforcement action: WRITTEN INFORMAL

Enforcement action date: 01/12/2001
Enf. disposition status: Not reported
Enf. disp. status date: Not reported
Enforcement lead agency: State
Proposed penalty amount: Not reported
Final penalty amount: Not reported
Paid penalty amount: Not reported

Evaluation Action Summary:

Evaluation date: 03/19/2009

Evaluation: COMPLIANCE EVALUATION INSPECTION ON-SITE

Area of violation:

Date achieved compliance:

Evaluation lead agency:

Not reported
Not reported
State

Evaluation date: 12/20/2000

Evaluation: COMPLIANCE EVALUATION INSPECTION ON-SITE

Area of violation: Generators - Pre-transport

Date achieved compliance: 02/20/2001 Evaluation lead agency: State

Evaluation date: 10/14/1999

Evaluation: COMPLIANCE EVALUATION INSPECTION ON-SITE

Area of violation:

Date achieved compliance:

Evaluation lead agency:

Not reported

State

Evaluation date: 06/22/1995

Evaluation: COMPLIANCE EVALUATION INSPECTION ON-SITE

Area of violation: Not reported Date achieved compliance: Not reported Evaluation lead agency: State

Evaluation date: 01/28/1993

Evaluation: COMPLIANCE EVALUATION INSPECTION ON-SITE

Area of violation: Not reported Date achieved compliance: Not reported Evaluation lead agency: State

Direction Distance Elevation

tance EDR ID Number vation Site Database(s) EPA ID Number

GREYHOUND LINES INC #410026 (Continued)

1000507715

FINDS:

Registry ID: 110005699627

Environmental Interest/Information System

GEIMS (Geographic Environmental Information Management System) provides the EPA and Public a single point of access to core data for all facilities and sites regulated or monitored by the EPA and a single system for the reporting of all environmental data.

RCRAInfo is a national information system that supports the Resource Conservation and Recovery Act (RCRA) program through the tracking of events and activities related to facilities that generate, transport, and treat, store, or dispose of hazardous waste. RCRAInfo allows RCRA program staff to track the notification, permit, compliance, and corrective action activities required under RCRA.

LUST:

Facility ID: 09000127

Leak ID: 1

Description: Confirmed Release
Cleanup Status: NFA - No Further Action

Date Received: 11/28/1988 Project Officer: Troup,Nancy

Facility:

Facility Id: 9000127 Facility Status: Active

Facility Type: Truck/Transport

District: PIRT 5 Contact Id: 57661

Owner Name: GREYHOUND LINES INC
Owner Address: 110 PERIMETER PARK STE E

Owner City: KNOXVILLE
Owner State: TN
Owner Zip: 37922

Owner City, St, Zip: KNOXVILLE, TN 37922

Owner Telephone: 865-539-2077

Tanks:

Tank ID:

Status: Upgrade Repair Not Marked

Status Date: Not reported

Tank ID:

Status: Removed From Ground

Status Date: 09/01/1989

Tank ID:

Status: Installed Status Date: 05/04/1975

Tank ID: 1
Product1: Diesel
Material: Bare Steel

Distance

Elevation Site Database(s) EPA ID Number

GREYHOUND LINES INC #410026 (Continued)

Capacity: 12000

Pipe Material: Galvanized Steel
Pipe Type: Pressure
Overfill Protection: Not reported
Overfill Installed: Not reported
Tank Exempt From Spill: Not reported
Date Spill Device Installed: Not reported

Tank ID:

Status: Upgrade Repair Not Marked

Status Date: Not reported

Tank ID: 2

Status: Removed From Ground

Status Date: 09/01/1989

Tank ID: 2

Status: Installed Status Date: 05/04/1975

Tank ID: 2
Product1: Diesel
Material: Bare Steel
Capacity: 12000

Pipe Material: Galvanized Steel
Pipe Type: Pressure
Overfill Protection: Not reported
Overfill Installed: Not reported
Tank Exempt From Spill: Not reported
Date Spill Device Installed: Not reported

Tank ID:

Status: Upgrade Repair Not Marked

Status Date: Not reported

Tank ID: 3

Status: Removed From Ground

Status Date: 03/01/1990

Tank ID: 3

Status: Installed
Status Date: 01/01/1975

Tank ID: 3
Product1: Other
Material: Bare Steel
Capacity: 10000
Pipe Material: Galvanized Steel

Pipe Type: Pressure
Overfill Protection: Not reported
Overfill Installed: Not reported

Tank Exempt From Spill: Not reported Date Spill Device Installed: Not reported

Tank ID: 4

Status: Upgrade Repair Not Marked

Status Date: Not reported

EDR ID Number

1000507715

Direction Distance

EDR ID Number Elevation Site Database(s) **EPA ID Number**

GREYHOUND LINES INC #410026 (Continued)

Tank ID:

Status: **Removed From Ground**

Status Date: 03/01/1990

Tank ID: 4

Status: Installed 01/01/1975 Status Date:

Tank ID: Product1: Other Bare Steel Material: 10000 Capacity:

Pipe Material: Galvanized Steel Pipe Type: Pressure Overfill Protection: Not reported Overfill Installed: Not reported Tank Exempt From Spill: Not reported Date Spill Device Installed: Not reported

Tank ID: 5

Upgrade Repair Not Marked Status:

Status Date: Not reported

Tank ID:

Removed From Ground Status:

Status Date: 09/01/1990

Tank ID:

Installed Status: 01/01/1975 Status Date:

Tank ID: 5 Product1: Used Oil Material: Bare Steel 6000 Capacity:

Pipe Material: Galvanized Steel Pipe Type: Pressure Overfill Protection: Yes

Overfill Installed: Not reported Tank Exempt From Spill: Yes

Date Spill Device Installed: Not reported

Tank ID:

Currently In Use Status: 12/10/1989 Status Date:

Tank ID:

Installed Status: 12/10/1989 Status Date:

Tank ID: 6 Product1: Diesel

Material: Composite Double Walled

12000 Capacity:

Fiberglass Reinforced Plastic Pipe Material:

Pipe Type: Pressure Overfill Protection: Not reported 1000507715

Direction Distance

Elevation Site Database(s) EPA ID Number

GREYHOUND LINES INC #410026 (Continued)

1000507715

EDR ID Number

Overfill Installed: 12/10/1989
Tank Exempt From Spill: Not reported
Date Spill Device Installed: 12/10/1989

Tank ID:

Status: Currently In Use Status Date: 12/10/1989

Tank ID:

Status: Installed Status Date: 12/10/1989

Tank ID: 7
Product1: Diesel

Material: Composite Double Walled

Capacity: 12000

Pipe Material: Fiberglass Reinforced Plastic

Pipe Type: Pressure
Overfill Protection: Not reported
Overfill Installed: 12/10/1989
Tank Exempt From Spill: Not reported
Date Spill Device Installed: 12/10/1989

GA TIER 2:

Reporting Year: 2012
Facility ID: 4028307
Facility Country: Not reported

Company Name: Greyhound Lines, Inc.

Date Submitted: Not reported Filing Type: Not reported SIC Code: Not reported NAICS Code: Not reported Dun&Bradstreet Code: Not reported Not reported Chemicals Same as Last Year: 02/05/2013 Data Tier 2 Signed: Dikes/Saveguard Measures: Not reported Facility Department: Not reported Facility Date Modified: 02/05/2013 State Fees Total: Not reported Mailing Address: Not reported Mailing City, St, Zip: Not reported Mailing Country: Not reported Latitude: 33.7757 -84.4154 Longitude: Not reported Lat/Long Location Desc: Lat/Long Method: Not reported Number Employees on Site: Not reported Site Coordinate Abbrvtns Sbmttd: Not reported Fire District: Not reported Notes: Not reported

Notes: Not reported
Validity: Not reported
Contact 1: Clyde Andrews
Contact Type 1: Emergency Contact

Contact Email 1: clyde.andrews@greyhound.com

Contact 1 Telephone1: 404-876-4437 Contact 1 Telephone2: 770-978-6998

Direction Distance Elevation

evation Site Database(s) EPA ID Number

GREYHOUND LINES INC #410026 (Continued)

1000507715

EDR ID Number

Contact 1 Phone3: Not reported
Contact Name 2: Steven Ashbrook
Contact Type 2: Emergency Contact

Contact Email 2: steven.ashbrook@greyhound.com

Contact 2 Telephone1: 404-876-4437
Contact 2 Telephone2: 404-268-3271
Contact Name 3: Greyhound Lines, Inc.
Contact Type 3: Owner / Operator

Contact Email 3: todd.bachand@firstgroup.com

Contact 3 Telephone1: 513-419-3307
Contact 3 Telephone2: 513-578-9957
Contact 3 Telephone3: Not reported
Contact Name 4: Strata Environmental
Contact Type 4: Regulatory Point of Contact
Contact Email 4: aheinzenberger@strataenv.com

Contact 4 Telephone1: 865-539-2077 Contact 4 Telephone2: Not reported Contact 3 Telephone3: Not reported Contact Name 5: Not reported Contact Type 5: Not reported Contact Email 5: Not reported Contact 5 Telephone1: Not reported Contact 5 Telephone2: Not reported Contact 5 Telephone3: Not reported

Inventory:

Days on Site:

Facility Id: 4028307 Year: 2012 Chemical Inventory ID: Not reported Acute Health Risks: True Average Daily Amount: 87120.0 Average Daily Amount Code: Not reported CB Record ID: Not reported Chemical Same as Last Year: Not reported Chronic Health Risk: True CAS Number: 68334305 EHS Substance: Not reported Last Modified: Not reported

Chemical Name: Ultra Low Sulfur Diesel

Not reported

Fire Hazard: True Gas: False Liquid: True Max Daily Amount: 174240.0 Max Daily Amount Code: Not reported Max Amount in Largest Container: Not reported Mixture Form: True Sudden Release of Pressure Hazard: False Pure Form: False

Reactive Hazard: False Solid: False

Facility Name: Greyhound Lines, Inc. - #410026

Contact Info: Steven Ashbrook
Contact Type: Emergency Contact

EMail: steven.ashbrook@greyhound.com

 Phone1:
 404-876-4437

 Phone2:
 404-268-3271

 Phone3:
 Not reported

Direction Distance Elevation

vation Site Database(s) EPA ID Number

GREYHOUND LINES INC #410026 (Continued)

1000507715

EDR ID Number

Phone4: Not reported
Phone5: Not reported
Hazardous 1 least hazardous/4 most hazardous: 0
Flammable 1 least flammable/4 most flammable: 2
Reactive 1 least reactive/4 very reactive: 0
Any characteristic over/above H F and R category: -

Inventory:

Facility Id: 4028307 Year: 2012

Chemical Inventory ID: Not reported Acute Health Risks: True Average Daily Amount: 87120.0 Average Daily Amount Code: Not reported CB Record ID: Not reported Chemical Same as Last Year: Not reported Chronic Health Risk: True CAS Number: 68334305 EHS Substance: Not reported Last Modified: Not reported Not reported Days on Site:

Chemical Name: Ultra Low Sulfur Diesel

Fire Hazard: True Gas: False Liquid: True 174240.0 Max Daily Amount: Max Daily Amount Code: Not reported Max Amount in Largest Container: Not reported Mixture Form: True Sudden Release of Pressure Hazard: False Pure Form: False Reactive Hazard: False

Facility Name: Greyhound Lines, Inc. - #410026

False

0

Contact Info: Steven Ashbrook
Contact Type: Emergency Contact

EMail: steven.ashbrook@greyhound.com

Phone1: 404-876-4437
Phone2: 404-268-3271
Phone3: Not reported
Phone4: Not reported
Phone5: Not reported
Hazardous 1 least hazardous/4 most hazardous:
Flammable 1 least flammable/4 most flammable:

Flammable 1 least flammable/4 most flammable: 2
Reactive 1 least reactive/4 very reactive: 0
Any characteristic over/above H F and R category: -

Inventory:

Solid:

Facility Id: 4028307 Year: 2012 Chemical Inventory ID: Not reported Acute Health Risks: True Average Daily Amount: 87120.0 Average Daily Amount Code: Not reported CB Record ID: Not reported Chemical Same as Last Year: Not reported Chronic Health Risk: True CAS Number: 68334305

MAP FINDINGS Map ID Direction

Distance

EDR ID Number Elevation Site Database(s) **EPA ID Number**

0

GREYHOUND LINES INC #410026 (Continued)

1000507715

EHS Substance: Not reported Not reported Last Modified: Not reported Days on Site:

Chemical Name: Ultra Low Sulfur Diesel

Fire Hazard: True Gas: False Liquid: True 174240.0 Max Daily Amount: Max Daily Amount Code: Not reported Max Amount in Largest Container: Not reported Mixture Form: True Sudden Release of Pressure Hazard: False Pure Form: False Reactive Hazard: False Solid: False

Facility Name: Greyhound Lines, Inc. - #410026

Contact Info: Steven Ashbrook Contact Type: **Emergency Contact**

EMail: steven.ashbrook@greyhound.com

Phone1: 404-876-4437 Phone2: 404-268-3271 Phone3: Not reported Phone4: Not reported Phone5: Not reported Hazardous 1 least hazardous/4 most hazardous: Flammable 1 least flammable/4 most flammable:

2 Reactive 1 least reactive/4 very reactive: 0

Any characteristic over/above HF and R category:

Reporting Year: 2011 Facility ID: 2899043 Facility Country: Not reported Company Name: Not reported Date Submitted: Not reported Not reported Filing Type: SIC Code: Not reported NAICS Code: Not reported Dun&Bradstreet Code: Not reported Not reported Chemicals Same as Last Year: 01/26/2012 Data Tier 2 Signed: Dikes/Saveguard Measures: Not reported Facility Department: Not reported Facility Date Modified: 01/26/2012 State Fees Total: Not reported Mailing Address: Not reported Mailing City, St, Zip: Not reported Mailing Country: Not reported Latitude: 33.7757 Longitude: -84.4154 Lat/Long Location Desc: Not reported Lat/Long Method: Not reported Number Employees on Site: Not reported Site Coordinate Abbrvtns Sbmttd: Not reported Fire District: Not reported Notes: Not reported Validity: Not reported

Not reported

Contact 1:

Direction Distance Elevation

n Site Database(s) EPA ID Number

GREYHOUND LINES INC #410026 (Continued)

1000507715

EDR ID Number

Contact Type 1: Not reported Contact Email 1: Not reported Contact 1 Telephone1: Not reported Contact 1 Telephone2: Not reported Contact 1 Phone3: Not reported Not reported Contact Name 2: Contact Type 2: Not reported Contact Email 2: Not reported Contact 2 Telephone1: Not reported Contact 2 Telephone2: Not reported Not reported Contact Name 3: Contact Type 3: Not reported Contact Email 3: Not reported Contact 3 Telephone1: Not reported Contact 3 Telephone2: Not reported Contact 3 Telephone3: Not reported Contact Name 4: Not reported Contact Type 4: Not reported Contact Email 4: Not reported Contact 4 Telephone1: Not reported Contact 4 Telephone2: Not reported Contact 3 Telephone3: Not reported Not reported Contact Name 5: Contact Type 5: Not reported Contact Email 5: Not reported Contact 5 Telephone1: Not reported Contact 5 Telephone2: Not reported Contact 5 Telephone3: Not reported

Inventory:

Contact Type:

Facility Id: 2899043 Year: 2011

Chemical Inventory ID: Not reported Acute Health Risks: True Average Daily Amount: 87120.0 Average Daily Amount Code: Not reported CB Record ID: Not reported Chemical Same as Last Year: Not reported Chronic Health Risk: True 68334305 CAS Number: Not reported EHS Substance: Not reported Last Modified: Days on Site: Not reported

Chemical Name: Ultra Low Sulfur Diesel

Not reported

Fire Hazard: True Gas: False Liquid: True 174240.0 Max Daily Amount: Not reported Max Daily Amount Code: Not reported Max Amount in Largest Container: Mixture Form: True Sudden Release of Pressure Hazard: False Pure Form: False Reactive Hazard: False Solid: False Facility Name: Not reported Contact Info: Not reported

Direction Distance

Elevation Site Database(s) **EPA ID Number**

GREYHOUND LINES INC #410026 (Continued)

1000507715

EDR ID Number

EMail: Not reported Phone1: Not reported Phone2: Not reported Phone3: Not reported Phone4: Not reported Phone5: Not reported

Hazardous 1 least hazardous/4 most hazardous: Not reported Flammable 1 least flammable/4 most flammable: Not reported Reactive 1 least reactive/4 very reactive: Not reported Any characteristic over/above HF and R category: Not reported

Inventory:

Facility Id: 2899043 Year: 2011 Chemical Inventory ID: Not reported Acute Health Risks: True Average Daily Amount: 87120.0 Average Daily Amount Code: Not reported CB Record ID: Not reported Chemical Same as Last Year: Not reported Chronic Health Risk: True 68334305 CAS Number: EHS Substance: Not reported Last Modified: Not reported Days on Site: Not reported

Chemical Name: Ultra Low Sulfur Diesel

Fire Hazard: True Gas: False Liquid: True Max Daily Amount: 174240.0 Not reported Max Daily Amount Code: Max Amount in Largest Container: Not reported Mixture Form: True Sudden Release of Pressure Hazard: False Pure Form: False Reactive Hazard: False Solid: False Facility Name: Not reported Contact Info: Not reported Not reported Contact Type: Not reported EMail: Not reported Phone1: Phone2: Not reported Phone3: Not reported Phone4: Not reported

Hazardous 1 least hazardous/4 most hazardous: Not reported Flammable 1 least flammable/4 most flammable: Not reported Reactive 1 least reactive/4 very reactive: Not reported Not reported

Not reported

Any characteristic over/above HF and R category:

Inventory:

Phone5:

Facility Id: 2899043 Year: 2011 Chemical Inventory ID: Not reported Acute Health Risks: True Average Daily Amount: 87120.0 Average Daily Amount Code: Not reported

Direction Distance Elevation

ion Site Database(s) EPA ID Number

GREYHOUND LINES INC #410026 (Continued)

1000507715

EDR ID Number

CB Record ID:

Chemical Same as Last Year:

Chronic Health Risk:

CAS Number:

EHS Substance:

Last Modified:

Days on Site:

Not reported

Not reported

Not reported

Not reported

Not reported

Not reported

Chemical Name: Ultra Low Sulfur Diesel

Fire Hazard: True Gas: False Liquid: True Max Daily Amount: 174240.0 Max Daily Amount Code: Not reported Max Amount in Largest Container: Not reported Mixture Form: True Sudden Release of Pressure Hazard: False Pure Form: False Reactive Hazard: False Solid: False Facility Name: Not reported Contact Info: Not reported Contact Type: Not reported Not reported EMail: Phone1: Not reported Phone2: Not reported Phone3: Not reported Phone4: Not reported Phone5: Not reported

Hazardous 1 least hazardous/4 most hazardous:

Flammable 1 least flammable/4 most flammable:

Reactive 1 least reactive/4 very reactive:

Any characteristic over/above H F and R category:

Not reported

Not reported

Not reported

Reporting Year: 2010

Facility ID: FATR2010JD9QBL11874L

Facility Country: US

Company Name: Not reported Date Submitted: Not reported Not reported Filing Type: SIC Code: Not reported NAICS Code: Not reported Dun&Bradstreet Code: Not reported Chemicals Same as Last Year: Not reported 02/28/2011 Data Tier 2 Signed: Dikes/Saveguard Measures: Not reported Facility Department: Not reported Facility Date Modified: 02/28/2011 State Fees Total: Not reported

Mailing Address: 110 Perimeter Park, Suite E

Mailing City, St, Zip: Knoxville, TN 37922

Mailing Country: US
Latitude: 33.7757
Longitude: -84.4154

Lat/Long Location Desc: CE - Center of Facility

Lat/Long Method: A1 - Address Matching (House Number)

Number Employees on Site: 90

Site Coordinate Abbrvtns Sbmttd: Not reported

MAP FINDINGS Map ID Direction

Distance

EDR ID Number Elevation Site Database(s) **EPA ID Number**

GREYHOUND LINES INC #410026 (Continued)

1000507715

Fire District: Not reported Notes: Not reported Not reported Validity:

Inventory:

Facility Id: FATR2010JD9QBL11874L

Year: 2010

CVTR2010JD9QBL001C5 Chemical Inventory ID:

Acute Health Risks: True Average Daily Amount: 87120.0 Average Daily Amount Code: 04

CB Record ID: Not reported Chemical Same as Last Year: Not reported Chronic Health Risk: True 68334305 CAS Number: EHS Substance: Not reported 01/24/2011 Last Modified: Days on Site: 365

Chemical Name: Ultra Low Sulfur Diesel

Fire Hazard: True Gas: Not reported Liquid: True Max Daily Amount: 174240.0 Max Daily Amount Code: 05 Max Amount in Largest Container: 87120.0 Mixture Form: True Sudden Release of Pressure Hazard: Not reported Not reported Pure Form:

Reactive Hazard: Not reported Solid: Not reported Not reported Facility Name: Contact Info: Not reported Contact Type: Not reported EMail: Not reported Phone1: Not reported Phone2: Not reported Not reported Phone3: Phone4: Not reported Phone5: Not reported

Not reported Hazardous 1 least hazardous/4 most hazardous: Flammable 1 least flammable/4 most flammable: Not reported Not reported Reactive 1 least reactive/4 very reactive: Any characteristic over/above HF and R category: Not reported

Year: 2010 Mixture Chemical: Naphthalene Mixture Percent: 1.0 Mixture CAS: 91203 Mixture EHS: Not reported Mixuter Last Modified: 9/8/2011 Year: 2010 Mixture Chemical: Ethylbenzene

Mixture Percent: 1.0 Mixture CAS: 100414 Mixture EHS: Not reported 9/8/2011 Mixuter Last Modified: Year: 2010 Mixture Chemical: Diesel fuel Mixture Percent: 100.0

Direction Distance Elevation

Site Database(s) **EPA ID Number**

GREYHOUND LINES INC #410026 (Continued)

1000507715

EDR ID Number

Mixture CAS: 68334305 Not reported Mixture EHS: Mixuter Last Modified: 9/8/2011 2010 Year: Substance Amount: 12000.0 Units: gallons Storage Type: В Storage Pressure Code: 1 Storage Temprature Code:

Substance Location: Outdoors, 9/8/2011 Substance Last Modified: Year: 2010 Substance Amount: 12000.0 Units: gallons Storage Type: В Storage Pressure Code: 1 Storage Temprature Code: 4

Substance Location: Outdoors, Substance Last Modified: 9/8/2011

Inventory:

Phone5:

FATR2010JD9QBL11874L Facility Id:

Year: 2010

Chemical Inventory ID: CVTR2010JD9QBL001C5

Acute Health Risks: True 87120.0 Average Daily Amount: Average Daily Amount Code: 04

CB Record ID: Not reported Chemical Same as Last Year: Not reported Chronic Health Risk: True 68334305 CAS Number: EHS Substance: Not reported Last Modified: 01/24/2011

Days on Site: 365

Chemical Name: Ultra Low Sulfur Diesel

Fire Hazard: True Gas: Not reported Liquid: True Max Daily Amount: 174240.0 Max Daily Amount Code: 05 Max Amount in Largest Container: 87120.0 Mixture Form: True Sudden Release of Pressure Hazard: Not reported Pure Form: Not reported Reactive Hazard: Not reported Solid: Not reported Facility Name: Not reported Contact Info: Not reported Not reported Contact Type: Not reported EMail: Phone1: Not reported Phone2: Not reported Phone3: Not reported Phone4:

Hazardous 1 least hazardous/4 most hazardous: Not reported Flammable 1 least flammable/4 most flammable: Not reported Reactive 1 least reactive/4 very reactive: Not reported

Not reported

Not reported

Direction Distance Elevation

Site Database(s) EPA ID Number

Not reported

GREYHOUND LINES INC #410026 (Continued)

1000507715

EDR ID Number

Any characteristic over/above HF and R category:

Year: 2010
Mixture Chemical: Naphthalene
Mixture Percent: 1.0

 Mixture Percent:
 1.0

 Mixture CAS:
 91203

 Mixture EHS:
 Not reported

 Mixuter Last Modified:
 9/8/2011

 Year:
 2010

Mixture Chemical: Ethylbenzene

Mixture Percent: 1.0 100414 Mixture CAS: Mixture EHS: Not reported Mixuter Last Modified: 9/8/2011 Year: 2010 Mixture Chemical: Diesel fuel Mixture Percent: 100.0 Mixture CAS: 68334305 Mixture EHS: Not reported Mixuter Last Modified: 9/8/2011 Year: 2010 Substance Amount: 12000.0 Units: gallons Storage Type: В Storage Pressure Code: 1 Storage Temprature Code: 4

Substance Location: Outdoors, Substance Last Modified: 9/8/2011 Year: 2010 12000.0 Substance Amount: Units: gallons Storage Type: В Storage Pressure Code: 1 Storage Temprature Code: 4

Substance Location: Outdoors, Substance Last Modified: 9/8/2011

Inventory:

Days on Site:

Facility Id: FATR2010JD9QBL11874L

Year: 2010

Chemical Inventory ID: CVTR2010JD9QBL001C5

Acute Health Risks: True
Average Daily Amount: 87120.0
Average Daily Amount Code: 04

CB Record ID: Not reported Chemical Same as Last Year: Not reported Chronic Health Risk: True CAS Number: 68334305 EHS Substance: Not reported Last Modified: 01/24/2011

Chemical Name: Ultra Low Sulfur Diesel

365

Fire Hazard: True
Gas: Not reported
Liquid: True
Max Daily Amount: 174240.0
Max Daily Amount Code: 05
Max Amount in Largest Container: 87120.0
Mixture Form: True

Direction Distance Elevation

Site Database(s) **EPA ID Number**

GREYHOUND LINES INC #410026 (Continued)

1000507715

EDR ID Number

Sudden Release of Pressure Hazard: Not reported Not reported Pure Form: Reactive Hazard: Not reported Solid: Not reported Facility Name: Not reported Not reported Contact Info: Contact Type: Not reported Not reported EMail: Phone1: Not reported Phone2: Not reported Not reported Phone3: Phone4: Not reported Phone5: Not reported

Hazardous 1 least hazardous/4 most hazardous: Not reported Flammable 1 least flammable/4 most flammable: Not reported Reactive 1 least reactive/4 very reactive: Not reported Any characteristic over/above HF and R category: Not reported

Year: 2010 Mixture Chemical: Naphthalene Mixture Percent: 1.0 Mixture CAS: 91203 Mixture EHS: Not reported Mixuter Last Modified: 9/8/2011 Year: 2010 Mixture Chemical: Ethylbenzene

Mixture Percent: 1.0 Mixture CAS: 100414 Mixture EHS: Not reported 9/8/2011 Mixuter Last Modified: 2010 Year: Mixture Chemical: Diesel fuel Mixture Percent: 100.0 Mixture CAS: 68334305 Mixture EHS: Not reported Mixuter Last Modified: 9/8/2011 Year: 2010 Substance Amount: 12000.0 Units: gallons Storage Type: В Storage Pressure Code: 1

4

9/8/2011

Substance Location: Outdoors, Substance Last Modified: 9/8/2011 Year: 2010 Substance Amount: 12000.0 Units: gallons Storage Type: В Storage Pressure Code: Storage Temprature Code: 4 Substance Location: Outdoors, Substance Last Modified:

GA Financial Assurance 1:

Storage Temprature Code:

Region: 9000127 Facility ID: Financial Responsiblity: Insurance

Direction Distance

Elevation Site Database(s) **EPA ID Number**

63 **CITY OF ATLANTA/WATER DEPT** LUST S104887645 **651 14TH STREET NW SPILLS** N/A

NE 1/4-1/2 ATLANTA, GA 30318 0.426 mi.

2247 ft.

LUST: Relative:

Facility ID: 09000633 Lower

Leak ID:

Actual: Confirmed Release Description: 909 ft.

Cleanup Status: NFA -Monitoring Only (MNA)

Date Received: 07/13/1990 Project Officer: Adams, Kelly B

09000633 Facility ID:

Leak ID:

Description: Suspected Release

NFA -Monitoring Only (MNA) Cleanup Status:

Date Received: 07/09/1990 Project Officer: Adams, Kelly B

SPILLS:

CTS Number: Not reported

Spill Number: 05

UN Number: Not reported Not reported UN Number2: Not reported Report Number: Report Date: Not reported Report Time: Not reported Spill Date: 04/25/95 Spill Time: Not reported Incident Type: Not reported

Material Involved: MEDICAL WASTE BAGS

Quantity: Not reported Phase: Not reported Radioactive: Not reported Waterway Impctd: Evacuation: Not reported Caller: Not reported Organization: Not reported Org Phone: Not reported Primary Concern: Not reported Associate Name: Not reported Investigation Date: Not reported Resolved: Not reported Closure Date: Not reported Ten Days Follow Up: Not reported Transferred Record: Not reported **Emergency Units:** Not reported Responsible Prty: Not reported RP Contact: Not reported RP Address: Not reported RP Phone: Not reported RP City: Not reported Not reported Action Code:

Investigator: Not reported **EOC Operator:** Not reported Time EOC Notifd: Not reported

Division Duty Officer

Action:

EDR ID Number

Direction Distance

EDR ID Number Elevation Site Database(s) **EPA ID Number**

CITY OF ATLANTA/WATER DEPT (Continued)

S104887645

Time Dispatched: Not reported Complaint Code: Not reported Complaint ID: Not reported Cmplaint Referred: Not reported Report Sum: Not reported Not reported At: DDO: Not reported Date Recieved: Not reported Referred: Not reported Substance: Not reported Location: Not reported Not reported Source: Not reported Details: Additional Info: Not reported Incident Type: Not reported Incident: Not reported

64 **LIGHT AND ENERGY MANAGEMENT** GA NON-HSI \$104819421

FINDS

LUST

N/A

1006783834

N/A

South 770 ENGLISH AVE. 1/4-1/2 ATLANTA, GA 30318

0.428 mi. 2259 ft.

NON HSI: Relative:

Latitude: Not reported Lower Not reported

Lonaitude: Ground Water Pathway Score: 7.90

Actual: 939 ft. On-Site Pathway Score: 5.60

04/01/2000 Report Date: Additional Info: Not reported Contamination: chlordane

O65 RECYCLING IND OF ATL INC DBA CEN

SE 913 MARIETTA ST NW 1/4-1/2 ATLANTA, GA 30318

0.431 mi.

2275 ft. Site 1 of 2 in cluster O

FINDS: Relative:

Higher

110013532187 Registry ID:

Actual: 991 ft.

Environmental Interest/Information System

GEIMS (Geographic Environmental Information Management System) provides the EPA and Public a single point of access to core data for all facilities and sites regulated or monitored by the EPA and a single system for the reporting of all environmental data.

LUST:

Facility ID: 00601344

Leak ID:

Description: Confirmed Release Cleanup Status: NFA - No Further Action

02/22/2000 Date Received: Project Officer: Talley, Carla M

Direction Distance

Elevation Site Database(s) EPA ID Number

66 GUARDIAN CHEMICAL CO CERC-NFRAP 1000354736
SSE 694 JEFFERSON STREET NW RCRA NonGen / NLR GAD003264819
1/4-1/2 ATLANTA, GA 30318 US AIRS

1/4-1/2 ATLANTA, GA 30318 0.435 mi.

2296 ft.

Relative: CERC-NFRAP:

Lower Site ID: 0401305

Federal Facility: Not a Federal Facility

Actual: NPL Status: Not on the NPL

971 ft. Non NPL Status: NFRAP-Site does not qualify for the NPL based on existing information

CERCLIS-NFRAP Site Contact Details:

Contact Sequence ID: 4754225.00000
Person ID: 4000275.00000

Contact Sequence ID: 4779035.00000
Person ID: 13002428.00000

Contact Sequence ID: 4822759.00000
Person ID: 4272610.00000

CERCLIS-NFRAP Site Alias Name(s):

Alias Name: GUARDIAN CHEMICAL CO

Alias Address: Not reported FULTON, GA

CERCLIS-NFRAP Assessment History:

Action: DISCOVERY

Date Started: / /
Date Completed: 08/01/80
Priority Level: Not reported

Action: ARCHIVE SITE

Date Started: / /
Date Completed: 09/01/89
Priority Level: Not reported

Action: SITE INSPECTION

Date Started: // Date Completed: 09/01/89

Priority Level: NFRAP-Site does not qualify for the NPL based on existing information

Action: PRELIMINARY ASSESSMENT

Date Started: / /
Date Completed: 09/17/85

Priority Level: Low priority for further assessment

RCRA NonGen / NLR:

Date form received by agency: 08/18/1980

Facility name: GUARDIAN CHEMICAL CO Facility address: 694 JEFFERSON STREET NW

ATLANTA, GA 30318

EPA ID: GAD003264819
Mailing address: PO BOX 93667

ATLANTA, GA 30318

Contact: WILLIAM.K. FAWCETT.JR.

EDR ID Number

Direction Distance

EDR ID Number Elevation Site Database(s) **EPA ID Number**

GUARDIAN CHEMICAL CO (Continued)

1000354736

Contact address: PO BOX 93667

ATLANTA, GA 30318

US Contact country:

(404) 873-1692 Contact telephone: Contact email: Not reported

EPA Region: 04

Land type: Facility is not located on Indian land. Additional information is not known.

Classification: Non-Generator

Description: Handler: Non-Generators do not presently generate hazardous waste

Owner/Operator Summary:

Owner/operator name: Not reported OWNERSTREET Owner/operator address:

OWNERCITY, WY 99999

Owner/operator country: Not reported Owner/operator telephone: (404) 555-1212

Legal status: Private Owner/Operator Type: Owner Owner/Op start date: Not reported Owner/Op end date: Not reported

Owner/operator name: **OPERNAME** Owner/operator address: **OPERSTREET**

OPERCITY, WY 99999

Owner/operator country: Not reported Owner/operator telephone: (404) 555-1212 Legal status: Private

Owner/Operator Type: Operator Owner/Op start date: Not reported Owner/Op end date: Not reported

Handler Activities Summary:

U.S. importer of hazardous waste: No Mixed waste (haz. and radioactive): No Recycler of hazardous waste: No Transporter of hazardous waste: No Treater, storer or disposer of HW: No Underground injection activity: No On-site burner exemption: No No Furnace exemption: Used oil fuel burner: No Used oil processor: No User oil refiner: No Used oil fuel marketer to burner: No Used oil Specification marketer: No Used oil transfer facility: No Used oil transporter: No

D002 Waste code:

CORROSIVE WASTE Waste name:

U008 Waste code:

2-PROPENOIC ACID (I) (OR) ACRYLIC ACID (I) Waste name:

Waste code:

Waste name: METHANE, CHLORO- (I,T) (OR) METHYL CHLORIDE (I,T) Map ID MAP FINDINGS
Direction

Distance Elevation

Site Database(s) EPA ID Number

GUARDIAN CHEMICAL CO (Continued)

1000354736

EDR ID Number

. Waste code: U052

. Waste name: CRESOL (CRESYLIC ACID) (OR) PHENOL, METHYL-

. Waste code: U054
. Waste name: Not Defined

Waste code: U070

Waste name: BENZENE, 1,2-DICHLORO- (OR) O-DICHLOROBENZENE

. Waste code: U113

. Waste name: 2-PROPENOIC ACID, ETHYL ESTER (I) (OR) ETHYL ACRYLATE (I)

Waste code: U122

Waste name: FORMALDEHYDE

Waste code: U123

. Waste name: FORMIC ACID (C,T)

Waste code: U132

. Waste name: HEXACHLOROPHENE (OR) PHENOL, 2,2'-METHYLENEBIS[3,4,6-TRICHLORO-

Waste code: U140

. Waste name: 1-PROPANOL, 2-METHYL- (I,T) (OR) ISOBUTYL ALCOHOL (I,T)

Waste code: U154

. Waste name: METHANOL (I) (OR) METHYL ALCOHOL (I)

Waste code: U162

. Waste name: 2-PROPENOIC ACID, 2-METHYL-, METHYL ESTER (I,T) (OR) METHYL

METHACRYLATE (I,T)

. Waste code: U188 . Waste name: PHENOL

Waste code: U210

Waste name: ETHENE, TETRACHLORO- (OR) TETRACHLOROETHYLENE

Waste code: U220

Waste name: BENZENE, METHYL- (OR) TOLUENE

Waste code: U226

Waste name: ETHANE, 1,1,1-TRICHLORO- (OR) METHYL CHLOROFORM

Waste code: U239

Waste name: BENZENE, DIMETHYL- (I,T) (OR) XYLENE (I)

Violation Status: No violations found

Evaluation Action Summary:

Evaluation date: 05/13/1993

Evaluation: COMPLIANCE EVALUATION INSPECTION ON-SITE

Area of violation:

Date achieved compliance:

Evaluation lead agency:

Not reported

Not reported

State

AIRS (AFS):

Direction Distance

EDR ID Number Elevation Site Database(s) **EPA ID Number**

GUARDIAN CHEMICAL CO (Continued)

1000354736

Airs Minor Details:

110000357603 EPA plant ID:

GUARDIAN CHEMICAL CO Plant name: Plant address: 694 JEFFERSON ST ATLANTA, GA 30350

FULTON County:

Region code: 04

Dunn & Bradst #: 003264819 Air quality cntrl region: 056 Sic code: 3274 Sic code desc: LIME North Am. industrial classf: 327410

NAIC code description: Lime Manufacturing

IN COMPLIANCE - SHUT DOWN Default compliance status:

Default classification: POTENTIAL UNCONTROLLED EMISSIONS < 100 TONS/YEAR

Govt facility: ALL OTHER FACILITIES NOT OWNED OR OPERATED BY A FEDERAL, STATE, OR

LOCAL GOVERNMENT

Current HPV: Not reported

Historical Compliance Minor Sources:

State compliance status: IN COMPLIANCE - SHUT DOWN

Hist compliance date: 1403

SIP SOURCE Air prog code hist file:

State compliance status: IN COMPLIANCE - SHUT DOWN

Hist compliance date: 1402

SIP SOURCE Air prog code hist file:

IN COMPLIANCE - SHUT DOWN State compliance status:

Hist compliance date: 1401

Air prog code hist file: SIP SOURCE

IN COMPLIANCE - SHUT DOWN State compliance status:

Hist compliance date: 1304

Air prog code hist file: SIP SOURCE

IN COMPLIANCE - SHUT DOWN State compliance status:

Hist compliance date: 1303

SIP SOURCE Air prog code hist file:

State compliance status: IN COMPLIANCE - SHUT DOWN

Hist compliance date: 1302

Air prog code hist file: SIP SOURCE

State compliance status: IN COMPLIANCE - SHUT DOWN

Hist compliance date: 1301

SIP SOURCE Air prog code hist file:

IN COMPLIANCE - SHUT DOWN State compliance status:

Hist compliance date:

Air prog code hist file: SIP SOURCE

State compliance status: IN COMPLIANCE - SHUT DOWN

Hist compliance date: 1203

Air prog code hist file: SIP SOURCE

Direction Distance

EDR ID Number Elevation Site Database(s) **EPA ID Number**

GUARDIAN CHEMICAL CO (Continued)

1000354736

N/A

State compliance status: IN COMPLIANCE - SHUT DOWN

1202 Hist compliance date: Air prog code hist file: SIP SOURCE

State compliance status: IN COMPLIANCE - SHUT DOWN

Hist compliance date: 1201

Air prog code hist file: SIP SOURCE

State compliance status: IN COMPLIANCE - SHUT DOWN

Hist compliance date: 1104 SIP SOURCE Air prog code hist file:

Compliance & Violation Data by Minor Sources: Air program code: SIP SOURCE Plant air program pollutant: **OTHER**

Default pollutant classification: POTENTIAL UNCONTROLLED EMISSIONS < 100 TONS/YEAR

IN COMPLIANCE - SHUT DOWN Def. poll. compliance status:

Def. attainment/non attnmnt: ATTAINMENT AREA FOR GIVEN POLLUTANT

Repeat violator date: Not reported Turnover compliance: Not reported

067 **DAN WANG PROPERTY** GA NON-HSI \$106678170

907 MARIETTA STREET, NW & 832 NORTHSIDE DRIVE NW SE

1/4-1/2 ATLANTA, GA 30318

0.448 mi.

2366 ft. Site 2 of 2 in cluster O

NON HSI: Relative:

Latitude: 33.77694 Higher Lonaitude: 84.407778 Actual: Ground Water Pathway Score: 8.13 993 ft. On-Site Pathway Score: 9.25

Report Date: 05/04/2004 Additional Info: Not reported Contamination:

lead

P68 1006788399 **AUSTRIAN MOTORS LTD** LUST

627 FOURTEENTH STREET NE **UST** N/A 1/4-1/2 ATLANTA, GA 30318 **Financial Assurance**

0.449 mi.

2369 ft. Site 1 of 2 in cluster P

LUST: Relative:

Facility ID: 09060759 Lower

Leak ID:

Actual: Description: Confirmed Release 907 ft. Cleanup Status: NFA - No Further Action

> Date Received: 02/15/1999 Project Officer: Logan, William E.

Facility:

Facility Id: 9060759 Facility Status: Closed Facility Type: Other District: PIRT 5

Direction Distance

Elevation Site Database(s) EPA ID Number

AUSTRIAN MOTORS LTD (Continued)

Contact Id: 574

Owner Name: AUSTRIAN MOTORS LTD
Owner Address: 627 FOURTEENTH STREET

Owner City: ATLANTA
Owner State: GA
Owner Zip: 30318

Owner City,St,Zip: ATLANTA, GA 30318 Owner Telephone: 404-875-9256

Tanks:

Tank ID:

Status: Installed
Status Date: Not reported

Tank ID:

Status: Upgrade Repair Not Marked

Status Date: Not reported

Tank ID:

Status: Closed In Ground

Status Date: 12/01/1998

Tank ID: 1 Product1: Gas

Material: Not Marked/Unknown

Capacity: 8000
Pipe Material: Not Marked
Pipe Type: Not Marked
Overfill Protection: Not reported
Overfill Installed: Not reported
Tank Exempt From Spill: Not reported
Date Spill Device Installed: Not reported

GA Financial Assurance 1:

Region:

Facility ID: 9060759
Financial Responsibility: Not Marked

P69 AMOCO NE 608 14TH ST NW 1/4-1/2 ATLANTA, GA 30318

0.467 mi.

2466 ft. Site 2 of 2 in cluster P

Relative:

FINDS:

Lower

Registry ID: 110013527576

Actual: 906 ft.

Environmental Interest/Information System

GEIMS (Geographic Environmental Information Management System) provides the EPA and Public a single point of access to core data for all facilities and sites regulated or monitored by the EPA and a single system for the reporting of all environmental data.

LUST:

FINDS

LUST

1006783380

N/A

EDR ID Number

1006788399

Direction Distance

EDR ID Number Elevation Site Database(s) **EPA ID Number**

AMOCO (Continued) 1006783380

Facility ID: 00601179

Leak ID:

Description: Confirmed Release

Cleanup Status: NFA -Monitoring Only (MNA)

Date Received: 07/15/1992 Project Officer: Francis, Karleen

70 **GEORGIA STEEL SUPPLY COMPANY** GA NON-HSI S108782059 NNW

N/A

903 HUFF ROAD, NW 1/2-1 ATLANTA, GA 30318

0.541 mi. 2857 ft.

NON HSI: Relative:

33.78888 Lower Latitude: 84.416944 Longitude:

Actual: Ground Water Pathway Score: 8.13 967 ft. On-Site Pathway Score: 0.00

Report Date: 08/07/2007 Additional Info: Not reported Vinyl Chloride Contamination:

71 **GA NON-HSI BAKER DELIVERY SERVICE** U001491426

South 690 PAINES AVE NW LUST N/A 1/2-1 ATLANTA, GA 30318 **UST**

0.558 mi. **Financial Assurance** 2945 ft.

NON HSI: Relative:

Latitude: 33.77333 Lower Longitude: 84.414444

Actual: Ground Water Pathway Score: 6.50 973 ft. On-Site Pathway Score: 14.80 Report Date: 03/02/2002

Additional Info: Not reported

Contamination: dichloroethane; benzene

LUST:

Facility ID: 09060136

Leak ID:

Description: Confirmed Release

Cleanup Status: NFA -Monitoring Only (MNA)

Date Received: 02/09/2001 Project Officer: Wallace, Ronald J

Facility:

Facility Id: 9060136 Facility Status: Closed Facility Type: Truck/Transport

District: PIRT 5 Contact Id: 10184

Owner Name: BAKER DELIVERY SERVICE

Owner Address: 690 PAINES AVE NW

Owner City: **ATLANTA** Owner State: GΑ

Direction Distance

EDR ID Number Elevation Site Database(s) **EPA ID Number**

BAKER DELIVERY SERVICE (Continued)

U001491426

Owner Zip: 30318

ATLANTA, GA 30318 Owner City, St, Zip: Owner Telephone: 404-875-5655

Tanks:

Tank ID:

Upgrade Repair Not Marked Status:

Not reported Status Date:

Tank ID:

Status: Installed Not reported Status Date:

Tank ID:

Removed From Ground Status:

Status Date: 10/05/1987

Tank ID: 1 Product1: Gas Material: Bare Steel 3000 Capacity: Pipe Material: Unknown Not Marked Pipe Type: Overfill Protection: Not reported Overfill Installed: Not reported Tank Exempt From Spill: Not reported Date Spill Device Installed: Not reported

Tank ID:

Upgrade Repair Not Marked Status:

Not reported Status Date:

Tank ID:

Status: Installed Status Date: Not reported

Tank ID: 2

Status: **Removed From Ground**

Status Date: 10/05/1987

Tank ID: 2 Product1: Gas Material: Bare Steel Capacity: 5000 Pipe Material: Unknown Pipe Type: Not Marked Overfill Protection: Not reported Overfill Installed: Not reported Tank Exempt From Spill: Not reported Date Spill Device Installed: Not reported

GA Financial Assurance 1:

Region:

Facility ID: 9060136 Financial Responsiblity: Not Marked

Direction Distance

Distance Elevation Site EDR ID Number Database(s) EPA ID Number

72 698 ECHO STREET GA NON-HSI S108475714
SSE 698 ECHO STREET N/A

SSE 698 ECHO STREET 1/2-1 ATLANTA, GA 30318

0.570 mi. 3009 ft.

Relative: NON HSI:

Lower Latitude: 33.77277

Actual: Ground Water Pathway Score: 8.10
974 ft. On-Site Pathway Score: 0.00
Report Date: 03/07/2007

Additional Info: Not reported Contamination: Lead

Q73 LAUBMANN - REED & ASSOCIATES, INC. GA NON-HSI S104819420

East 505 10TH ST., NW, SUITE 200 N/A

1/2-1 ATLANTA, GA 30318

0.581 mi.

3070 ft. Site 1 of 2 in cluster Q

Relative: NON HSI:

Lower Latitude: 33.78160

Actual: Ground Water Pathway Score: 6.50
961 ft. On-Site Pathway Score: 19.75

Report Date: 01/01/1999
Additional Info: Not reported

Contamination: tetrachloroethene; trichloroethene

Q74 HOWARD WILLIAMS SITE GA NON-HSI S103908808

East 497 10TH ST

1/2-1 ATLANTA, GA 30318

0.595 mi.

3142 ft. Site 2 of 2 in cluster Q

Relative: NON HSI:

Lower Latitude: 33.78160

Longitude: 84.403100

Actual: Ground Water Pathway Score: 3.20

958 ft. On-Site Pathway Score: 19.80

Report Date: 03/01/1999
Additional Info: Not reported
Contamination: Not reported

R75 SEARS ROEBUCK & CO #6105 GA NON-HSI U003728281

SW 1033 JEFFERSON ST NW UST N/A
1/2-1 ATLANTA, GA 30318 INST CONTROL

1/2-1 ATLANTA, GA 30318 INST CONTROL BROWNFIELDS

3149 ft. Site 1 of 2 in cluster R TIER 2

Financial Assurance

Relative:

Lower NON HSI:

Actual: Latitude: Not reported Soft. Softward Pathway Score: Not reported Softward Pathway Score: 8.13

On-Site Pathway Score: 0

N/A

Direction Distance

Elevation Site Database(s) EPA ID Number

SEARS ROEBUCK & CO #6105 (Continued)

U003728281

EDR ID Number

Report Date: Not reported Additional Info: Not reported Contamination: silver

Facility:

Facility Id: 600587
Facility Status: Closed
Facility Type: Commercial
District: PIRT 5
Contact Id: 6825

Owner Name: SEARS ROEBUCK & COMPANY Owner Address: SEARS TOWER DEPT 731

Owner City: CHICAGO
Owner State: IL
Owner Zip: 60684

Owner City, St, Zip: CHICAGO, IL 60684 Owner Telephone: 312-875-8864

Tanks:

Tank ID:

Status: Upgrade Repair Not Marked

Status Date: Not reported

Tank ID:

Status: Removed From Ground

Status Date: 12/01/1990

Tank ID:

Status: Installed Status Date: 05/12/1965

 Tank ID:
 1

 Product1:
 Gas

 Material:
 Bare Steel

 Capacity:
 10000

Pipe Material: Galvanized Steel
Pipe Type: Not Marked
Overfill Protection: Not reported
Overfill Installed: Not reported
Tank Exempt From Spill: Not reported
Date Spill Device Installed: Not reported

Tank ID: 2

Status: Upgrade Repair Not Marked

Status Date: Not reported

Tank ID: 2

Status: Removed From Ground

Status Date: 12/01/1990

Tank ID: 2

Status: Installed Status Date: 05/12/1965

Tank ID: 2
Product1: Used Oil
Material: Bare Steel

Direction Distance

Elevation Site Database(s) EPA ID Number

SEARS ROEBUCK & CO #6105 (Continued)

Capacity: 500

Pipe Material: Galvanized Steel
Pipe Type: Not Marked
Overfill Protection: Yes
Overfill Installed: Not reported
Tank Exempt From Spill: Yes

Date Spill Device Installed: Not reported

Tank ID:

Status: Upgrade Repair Not Marked

Status Date: Not reported

Tank ID: 3

Status: Removed From Ground

Status Date: 12/01/1990

Tank ID: 3

Status: Installed Status Date: 05/12/1965

Tank ID: 3
Product1: Diesel
Material: Bare Steel
Capacity: 2000

Pipe Material: Galvanized Steel
Pipe Type: Not Marked
Overfill Protection: Not reported
Overfill Installed: Not reported
Tank Exempt From Spill: Not reported
Date Spill Device Installed: Not reported

Tank ID: 4

Status: Upgrade Repair Not Marked

Status Date: Not reported

Tank ID: 4

Status: Removed From Ground

Status Date: 12/01/1990

 Tank ID:
 4

 Status:
 Installed

 Status Date:
 05/12/1965

Tank ID: 4
Product1: Diesel
Material: Bare Steel
Capacity: 2000

Pipe Material: Galvanized Steel
Pipe Type: Not Marked
Overfill Protection: Not reported
Overfill Installed: Not reported
Tank Exempt From Spill: Not reported
Date Spill Device Installed: Not reported

INST CONTROL:

Risk: Non-Residential

EDR ID Number

U003728281

Direction Distance

EDR ID Number Elevation Site Database(s) **EPA ID Number**

SEARS ROEBUCK & CO #6105 (Continued)

U003728281

Restricted: Restricted

RRS Code: 3

BROWNFIELD:

Acreage: 31.4112 Non-Residential Risk: Restricted Restricted: RRS Code: Status: N-HSI Date PPCAP Approved: 08/18/2006 Date PPCSR Approved: 03/14/2007

GA TIER 2:

Reporting Year: 2010

FATR2010JD9QLE31294J Facility ID:

Facility Country: USA Company Name: Not reported Date Submitted: Not reported Filing Type: Not reported SIC Code: Not reported NAICS Code: Not reported Dun&Bradstreet Code: Not reported Not reported Chemicals Same as Last Year: 02/22/2011 Data Tier 2 Signed: Dikes/Saveguard Measures: Not reported Facility Department: Not reported Facility Date Modified: 02/22/2011 State Fees Total: Not reported

Mailing Address: 1033 JEFFERSON STREET

Mailing City, St, Zip: ATLANTA, GA 30318

Mailing Country: USA Latitude: 33.77569 Longitude: -84.42228

Lat/Long Location Desc: AB - Administrative Building

Lat/Long Method: G1 - GPS (Static)

Number Employees on Site: 2

Site Coordinate Abbrvtns Sbmttd: Not reported Not reported Fire District: Notes: Not reported Validity: Not reported

Inventory:

Facility Id: FATR2010JD9QLE31294J

Year: 2010

CVTR2010JD9QLE002C7 Chemical Inventory ID:

Acute Health Risks: Not reported 53040.0 Average Daily Amount: Average Daily Amount Code: 04

CB Record ID: Not reported Chemical Same as Last Year: Not reported Chronic Health Risk: True CAS Number: 7439921 EHS Substance: Not reported Last Modified: 02/16/2011 Days on Site: 365 Chemical Name: **LEAD** Fire Hazard: Not reported

Direction Distance

Elevation Site Database(s) EPA ID Number

SEARS ROEBUCK & CO #6105 (Continued)

U003728281

EDR ID Number

Gas: Not reported Not reported Liquid: Max Daily Amount: 53040.0 Max Daily Amount Code: 04 Max Amount in Largest Container: 172.0 Mixture Form: Not reported Sudden Release of Pressure Hazard: Not reported Pure Form: True Reactive Hazard: Not reported Solid: True

Not reported Facility Name: Contact Info: Not reported Contact Type: Not reported EMail: Not reported Phone1: Not reported Phone2: Not reported Phone3: Not reported Phone4: Not reported Phone5: Not reported

Hazardous 1 least hazardous/4 most hazardous:

Flammable 1 least flammable/4 most flammable:

Reactive 1 least reactive/4 very reactive:

Any characteristic over/above H F and R category:

Not reported

Not reported

Not reported

Year: 2010
Substance Amount: 53040.0
Units: pounds
Storage Type: R
Storage Pressure Code: 1
Storage Temprature Code: 4

Substance Location: INTERIOR U Substance Last Modified: 9/8/2011

GA Financial Assurance 1:

Region: 1
Facility ID: 600587
Financial Responsibility: Not Marked

METRO TECHNOLOGY CENTER OF ATLANTA ADJACENT TO 1033 JEFFERSON ST., NW

1/2-1 ATLANTA, GA 30318

0.596 mi.

R76

SW

3149 ft. Site 2 of 2 in cluster R

Relative: NON HSI:

 Lower
 Latitude:
 33.77694

 Longitude:
 84.420000

 Actual:
 Ground Water Pathway Score:
 5.15

 936 ft.
 On-Site Pathway Score:
 0.00

On-Site Pathway Score: 0.00
Report Date: 02/02/2002
Additional Info: Not reported
Contamination: benzo(a)pyrene

S105489072

N/A

GA NON-HSI

Direction Distance

Elevation Site Database(s) EPA ID Number

77 A&D BARREL & DRUM COMPANY SHWS S101558723
SSE 647 DONALD LEE HOLLOWELL PARKWAY INST CONTROL N/A
1/2-1 ATLANTA, GA 30318 BROWNFIELDS

1/2-1 0.634 mi. 3348 ft.

983 ft.

Relative: SHWS:
Higher Facility Id: 10170

Regulated Substances(RS): Arsenic-Soil;Benzene-GW;Benzo(a)pyrene-Soil;Benzo(k)fluoranthene-Soil;

Regulated Substances(RS):

Actual:

hlordane-Soil;Chrysene-Soil;Copper-Soil;Dieldrin-Soil;Heptach or-Soil;Lead-GW/Soil;Naphthalene-GW;PCBs-Soil;Toluene-GW;Zinc-Soil;Bar um-Soil;Benzo(a)anthracene-Soil;Benzo(b)fluoranthene-Soil;Cadmium-Soil Chlorobenzene-Soil;Cis-1,2-Dichloroethene-Soil;DDD-Soil;DDT-Soil;Ethyl

enzene-GW;Indeno(1,2,3-cd)pyrene-Soil;Mercury-Soil;Nickel-soil;Tetrach oroethene-Soil;Trichloroethene-Soil

RS Released/Threats to Health Env: This site has a known release of Lead in soil at levels exceeding the

reportable quantity. This site has limited access. The nearest resident individual is less than 300 feet from the area affected by

the release.

Status of Cleanup Activities: Hazardous Site Response Act cleanup levels have been met for source

materials and soil. Investigations are being conducted to determine

EDR ID Number

how much cleanup is necessary for groundwater.

GA EPD Dir Determination Re Correction Action: The Director has determined that this site requires corrective action.

Owner Name: Northside-Bankhead Storage, LLC
Owner Address: 4045 Orchard Road, Bldg 400

Owner City, St, Zip: Smyrna,, GA 30080

Last Known Property Owner NAME B: Not reported Not reported Last Known Property Owner ADDRESS B: Last Known Property Owner CITY B: Not reported Last Known Property Owner STATE B: Not reported Last Known Property Owner ZIP B: Not reported Last Known Property Owner NAME C: Not reported Last Known Property Owner ADDRESS C: Not reported Last Known Property Owner CITY C: Not reported Last Known Property Owner STATE C: Not reported Last Known Property Owner ZIP C: Not reported 33 46' 25 " N Latitude: 84 24 ' 30 " W Longitude:

INST CONTROL:

Risk: Non-Residential Restricted: Restricted RRS Code: 3-4

BROWNFIELD:

Acreage: 1.8

Risk: Non-Residential
Restricted: Restricted
RRS Code: 3-4
Status: HSI

Date PPCAP Approved: 06/05/2008 Date PPCSR Approved: 08/24/2010

Direction Distance

Distance Elevation Site EDR ID Number

EDR ID Number

EPA ID Number

78 878 DONALD LEE HOLLOWELL PARKWAY GA NON-HSI S106854552 SSW 878 DOLALD LEE HOLLOWELL PARKWAY N/A

1/2-1 ATLANTA, GA 30318

0.641 mi. 3385 ft.

3507 ft.

Relative: NON HSI:

Lower Latitude: 33.77388

Longitude: 84.415833

Actual: Ground Water Pathway Score: 1.00

972 ft. On-Site Pathway Score: 18.80

Report Date: 03/05/2005
Additional Info: Not reported
Contamination: chloroform

79 NOTTINGHAM CO RCRA-CESQG 1001218374
NNW 1303 BOYD AVE. FINDS GAR000007823

1/2-1 ATLANTA, GA 30318 0.664 mi.

Relative: RCRA-CESQG:

Lower Date form received by agency: 07/31/2009

Facility name: NOTTINGHAM COMPANY
Actual: Facility address: 1303 BOYD AVE NW

936 ft. ATLANTA, GA 30318

EPA ID: GAR000007823
Mailing address: BOYD AVE NW

ATLANTA, GA 30318
Contact: DONALD F JONES
Contact address: BOYD AVE NW

ATLANTA, GA 30318

Contact country: US

Contact telephone: (404) 351-3501

Telephone ext.: 124

Contact email: DONJ@PPIATLANTA.COM

EPA Region: 04 Land type: Private

Classification: Conditionally Exempt Small Quantity Generator

Description: Handler: generates 100 kg or less of hazardous waste per calendar

month, and accumulates 1000 kg or less of hazardous waste at any time; or generates 1 kg or less of acutely hazardous waste per calendar month, and accumulates at any time: 1 kg or less of acutely hazardous waste; or 100 kg or less of any residue or contaminated soil, waste or other debris resulting from the cleanup of a spill, into or on any land or water, of acutely hazardous waste; or generates 100 kg or less of any residue or contaminated soil, waste or other debris resulting from the cleanup of a spill, into or on any land or water, of acutely hazardous waste during any calendar month, and accumulates at any time: 1 kg or less of acutely hazardous waste; or 100 kg or less of any residue or contaminated soil, waste or other debris resulting from

the cleanup of a spill, into or on any land or water, of acutely

hazardous waste

Owner/Operator Summary:

Owner/operator name: PERFORMANCE PROCESS INC

Owner/operator address: Not reported

GA

Owner/operator country: US

GA NON-HSI

TIER 2 US AIRS

Direction Distance

Elevation Site Database(s) EPA ID Number

NOTTINGHAM CO (Continued)

1001218374

EDR ID Number

Owner/operator telephone: Not reported Legal status: Private
Owner/Operator Type: Operator
Owner/Op start date: 01/19/2000
Owner/Op end date: Not reported

Owner/operator name: PERFORMANCE PROCESS INC

Owner/operator address: 515 REIDEL DR

MUNDELEIN, IL 60060

Owner/operator country: US

Owner/operator telephone: (847) 949-4080

Legal status: Private
Owner/Operator Type: Owner
Owner/Op start date: 01/19/2000
Owner/Op end date: Not reported

Handler Activities Summary:

U.S. importer of hazardous waste: No Mixed waste (haz. and radioactive): No Recycler of hazardous waste: No Transporter of hazardous waste: Nο Treater, storer or disposer of HW: No Underground injection activity: No On-site burner exemption: No Furnace exemption: No Used oil fuel burner: No Used oil processor: No User oil refiner: No Used oil fuel marketer to burner: No Used oil Specification marketer: No Used oil transfer facility: Nο Used oil transporter: No

. Waste code: D001

Waste name: IGNITABLE WASTE

Waste code: D002

Waste name: CORROSIVE WASTE

Historical Generators:

Date form received by agency: 09/25/2001

Site name: NOTTINGHAM CO

Classification: Conditionally Exempt Small Quantity Generator

Waste code: D001

Waste name: IGNITABLE WASTE

Date form received by agency: 06/21/2000

Site name: NOTTINGHAM CO

Classification: Conditionally Exempt Small Quantity Generator

Violation Status: No violations found

Evaluation Action Summary:

Evaluation date: 06/29/1999

Evaluation: COMPLIANCE EVALUATION INSPECTION ON-SITE

Direction Distance Elevation

Site Database(s) EPA ID Number

NOTTINGHAM CO (Continued)

1001218374

EDR ID Number

Area of violation:

Date achieved compliance:

Evaluation lead agency:

Not reported

Not reported

State

FINDS:

Registry ID: 110038270830

Environmental Interest/Information System TSCA SUBMITTER

SSTS (Section Seven Tracking System) evolved from the FIFRA and TSCA Enforcement System (FATES). SSTS tracks the registration of all pesticide-producing establishments and tracks annually the types and amounts of pesticides, active ingredients, and related devices that are produced, sold, or distributed each year.

Registry ID: 110001751239

Environmental Interest/Information System

AFS (Aerometric Information Retrieval System (AIRS) Facility Subsystem) replaces the former Compliance Data System (CDS), the National Emission Data System (NEDS), and the Storage and Retrieval of Aerometric Data (SAROAD). AIRS is the national repository for information concerning airborne pollution in the United States. AFS is used to track emissions and compliance data from industrial plants. AFS data are utilized by states to prepare State Implementation Plans to comply with regulatory programs and by EPA as an input for the estimation of total national emissions. AFS is undergoing a major redesign to support facility operating permits required under Title V of the Clean Air Act.

TSCA SUBMITTER

US EPA TRIS (Toxics Release Inventory System) contains information from facilities on the amounts of over 300 listed toxic chemicals that these facilities release directly to air, water, land, or that are transported off-site.

RCRAInfo is a national information system that supports the Resource Conservation and Recovery Act (RCRA) program through the tracking of events and activities related to facilities that generate, transport, and treat, store, or dispose of hazardous waste. RCRAInfo allows RCRA program staff to track the notification, permit, compliance, and corrective action activities required under RCRA.

AIR MINOR

NON HSI:

Latitude: 33.79091
Longitude: 84.418667
Ground Water Pathway Score: 8.50
On-Site Pathway Score: 0.00
Report Date: 08/01/1999
Additional Info: Not reported
Contamination: Not reported

Distance Elevation

n Site Database(s) EPA ID Number

NOTTINGHAM CO (Continued)

1001218374

EDR ID Number

GA TIER 2:

Reporting Year: 2012
Facility ID: 4110668
Facility Country: Not reported

Company Name: Nottingham Company

Date Submitted: Not reported Not reported Filing Type: SIC Code: Not reported NAICS Code: Not reported Dun&Bradstreet Code: Not reported Chemicals Same as Last Year: Not reported 03/04/2013 Data Tier 2 Signed: Dikes/Saveguard Measures: Not reported Facility Department: Not reported Facility Date Modified: 03/08/2013 State Fees Total: Not reported Mailing Address: Not reported Mailing City, St, Zip: Not reported Mailing Country: Not reported 33.79024 Latitude: -84.41857 Longitude: Lat/Long Location Desc: Not reported Lat/Long Method: Not reported Number Employees on Site: Not reported Site Coordinate Abbrvtns Sbmttd: Not reported Fire District: Not reported Not reported Notes:

Validity:

Contact 1:

Contact Type 1:

Contact Email 1:

Contact 1 Telephone1:

Not reported

Jerome Cain Jr.

Emergency Contact
jeromejr@ppiatlanta.com
678-508-8207

Contact 1 Telephone2: 404-351-3501 Ext. 109

Contact 1 Phone3: Not reported
Contact Name 2: Jerome Cain Jr.

Contact Type 2: Other

Contact Email 2: jeromejr@ppiatlanta.com

Contact 2 Telephone1: 678-508-8207 404-351-3501 Ext. 109 Contact 2 Telephone2: Robert Scobell Contact Name 3: Owner / Operator Contact Type 3: Contact Email 3: n921w@ppiinc.com 847-308-2257 Contact 3 Telephone1: Contact 3 Telephone2: 847-949-4080 Contact 3 Telephone3: Not reported Contact Name 4: Pamela Grimes

Contact Type 4: Regulatory Point of Contact Contact Email 4: pamela.grimes@ppiatlanta.com

Contact 4 Telephone1: 404-351-7731

Contact 4 Telephone2: 404-351-3501 Ext. 111

Contact 3 Telephone3: Not reported
Contact Name 5: Not reported
Contact Type 5: Not reported
Contact Email 5: Not reported
Contact 5 Telephone1: Not reported
Contact 5 Telephone2: Not reported
Contact 5 Telephone3: Not reported

Direction Distance

Elevation Site Database(s) EPA ID Number

NOTTINGHAM CO (Continued)

1001218374

EDR ID Number

Inventory:

Fire Hazard:

4110668 Facility Id: Year: 2012 Chemical Inventory ID: Not reported Acute Health Risks: True Average Daily Amount: 26000.0 Average Daily Amount Code: Not reported CB Record ID: Not reported Chemical Same as Last Year: Not reported Chronic Health Risk: False CAS Number: 104767 EHS Substance: Not reported Not reported Last Modified: Days on Site: Not reported 2-ETHYLHEXANOL Chemical Name:

Gas: False Liquid: True Max Daily Amount: 48000.0 Max Daily Amount Code: Not reported Max Amount in Largest Container: Not reported Mixture Form: False Sudden Release of Pressure Hazard: False Pure Form: True Reactive Hazard: False Solid: False

Facility Name:

Contact Info:

Contact Type:

EMail:

Nottingham Company

Jerome Cain Jr.

Emergency Contact

jeromejr@ppiatlanta.com

True

Phone1: 678-508-8207

Phone2: 404-351-3501 Ext. 109

Phone4: Not reported
Phone5: Not reported
Hazardous 1 least hazardous/4 most hazardous: 2
Flammable 1 least flammable/4 most flammable: 2
Reactive 1 least reactive/4 very reactive: 0

Any characteristic over/above HF and R category:

AIRS (AFS):

Phone3:

Airs Minor Details:

EPA plant ID: 110001751239
Plant name: NOTTINGHAM CO
Plant address: 1303 BOYD AVE.,NW

ATLANTA, GA 30318

Not reported

County: FULTON
Region code: 04
Dunn & Bradst #: 003319548
Air quality cntrl region: 056
Sic code: 5169

Sic code desc: CHEMICALS AND ALLIED PRODUCTS, NEC (1987)

North Am. industrial classf: 325199

NAIC code description: All Other Basic Organic Chemical Manufacturing

Default compliance status: IN COMPLIANCE - CERTIFICATION

Direction Distance

EDR ID Number Elevation Site Database(s) **EPA ID Number**

NOTTINGHAM CO (Continued)

1001218374

POTENTIAL UNCONTROLLED EMISSIONS < 100 TONS/YEAR Default classification:

ALL OTHER FACILITIES NOT OWNED OR OPERATED BY A FEDERAL, STATE, OR Govt facility:

LOCAL GOVERNMENT

Current HPV: Not reported

Compliance and Enforcement Major Issues: SIP SOURCE Air program: National action type: Not reported Date achieved: 00000 Penalty amount: Not reported

Historical Compliance Minor Sources:

State compliance status: IN COMPLIANCE - CERTIFICATION

Hist compliance date: 1403

Air prog code hist file: SIP SOURCE

State compliance status: IN COMPLIANCE - CERTIFICATION

Hist compliance date: 1402

Air prog code hist file: SIP SOURCE

State compliance status: IN COMPLIANCE - CERTIFICATION

Hist compliance date: 1304

Air prog code hist file: SIP SOURCE

State compliance status: IN COMPLIANCE - CERTIFICATION

Hist compliance date: 1302

SIP SOURCE Air prog code hist file:

IN COMPLIANCE - CERTIFICATION State compliance status:

Hist compliance date: 1301

Air prog code hist file: SIP SOURCE

IN COMPLIANCE - CERTIFICATION State compliance status:

Hist compliance date: 1203

Air prog code hist file: SIP SOURCE

IN COMPLIANCE - CERTIFICATION State compliance status:

Hist compliance date: 1201

SIP SOURCE Air prog code hist file:

State compliance status: IN COMPLIANCE - CERTIFICATION

Hist compliance date: 1104

Air prog code hist file: SIP SOURCE

State compliance status: IN COMPLIANCE - CERTIFICATION

Hist compliance date: 1401

SIP SOURCE Air prog code hist file:

IN COMPLIANCE - CERTIFICATION State compliance status:

Hist compliance date:

Air prog code hist file: SIP SOURCE

State compliance status: IN COMPLIANCE - CERTIFICATION

Hist compliance date: 1204

Air prog code hist file: SIP SOURCE

Direction Distance

EDR ID Number Elevation Site **EPA ID Number** Database(s)

NOTTINGHAM CO (Continued) 1001218374

State compliance status: IN COMPLIANCE - CERTIFICATION

Hist compliance date: 1202 SIP SOURCE Air prog code hist file:

Compliance & Violation Data by Minor Sources: Air program code: SIP SOURCE

TOTAL HYDROCARBONS Plant air program pollutant:

Default pollutant classification: POTENTIAL UNCONTROLLED EMISSIONS < 100 TONS/YEAR

Def. poll. compliance status: IN COMPLIANCE - CERTIFICATION

Def. attainment/non attnmnt: ATTAINMENT AREA FOR GIVEN POLLUTANT Repeat violator date: Not reported

Turnover compliance: Not reported SIP SOURCE Air program code: Plant air program pollutant: **OTHER**

Default pollutant classification: POTENTIAL UNCONTROLLED EMISSIONS < 100 TONS/YEAR

Def. poll. compliance status: IN COMPLIANCE - INSPECTION

Def. attainment/non attnmnt: ATTAINMENT AREA FOR GIVEN POLLUTANT

Repeat violator date: Not reported Turnover compliance: Not reported

80 ATLANTA FISH WAREHOUSE (FORMER) SHWS 1001114845 N/A

10284

602 MEANS STREET SE 1/2-1 ATLANTA, GA 30318

0.674 mi. 3558 ft.

SHWS: Relative: Facility Id: Higher

Regulated Substances(RS): Lead-GW/Soil; Mercury-Soil

Actual:

1000 ft.

RS Released/Threats to Health Env: This site has a known release of Lead in soil at levels exceeding the

reportable quantity. This site has limited access. The nearest resident individual is between 301 and 1000 feet from the area

affected by the release.

Investigations are being conducted to determine how much cleanup is Status of Cleanup Activities:

necessary for source materials, soil, and groundwater.

GA EPD Dir Determination Re Correction Action: Pending

Owner Name: Bobby C. Crowe Owner Address: 325 14th Street Atlanta, GA 30318 Owner City, St, Zip: Last Known Property Owner NAME B: Not reported Last Known Property Owner ADDRESS B: Not reported Last Known Property Owner CITY B: Not reported Last Known Property Owner STATE B: Not reported Last Known Property Owner ZIP B: Not reported Last Known Property Owner NAME C: Not reported Last Known Property Owner ADDRESS C: Not reported Last Known Property Owner CITY C: Not reported Last Known Property Owner STATE C: Not reported Last Known Property Owner ZIP C: Not reported 33 46 , 26 " N Latitude: Longitude: 84 24 ' 26 " W

Direction Distance

Elevation Site Database(s) EPA ID Number

81 FORMER SIEMENS E&A SITE FINDS 1000413184
NNE 1299 NORTHSIDE DR DOOR 18 GA NON-HSI N/A

1/2-1 ATLANTA, GA 30318 LUST 0.720 mi. UST 3801 ft. BROWNFIELDS Financial Assurance

Relative:

Lower FINDS:

Actual: Registry ID: 110043631843 **961 ft.**

Environmental Interest/Information System

RCRAInfo is a national information system that supports the Resource Conservation and Recovery Act (RCRA) program through the tracking of events and activities related to facilities that generate, transport,

and treat, store, or dispose of hazardous waste. RCRAInfo allows RCRA

program staff to track the notification, permit, compliance, and

corrective action activities required under RCRA.

NON HSI:

Latitude: 33.79083
Longitude: 84.406944
Ground Water Pathway Score: 8.10
On-Site Pathway Score: 0.00
Report Date: 01/07/2008
Additional Info: Not reported
Contamination: Lead

LUST:

Facility ID: 00601341

Leak ID: 1

Description: Confirmed Release
Cleanup Status: NFA - No Further Action

Date Received: 04/30/1992 Project Officer: Miller, Mallory

Facility:

Facility Id: 601341
Facility Status: Closed
Facility Type: Industrial
District: PIRT 5
Contact Id: 4024

Owner Name: WESTINGHOUSE ELECTRIC CORPORATION

Owner Address: 11 STANWIX ST Owner City: PITTSBURGH

Owner State: PA Owner Zip: 15222

Owner City,St,Zip: PITTSBURGH, PA 15222

Owner Telephone: 412-642-3864

Tanks:

Tank ID:

Status: Upgrade Repair Not Marked

Status Date: 07/08/1994

Tank ID:

Status: Removed From Ground

EDR ID Number

Direction Distance

EDR ID Number Elevation Site Database(s) **EPA ID Number**

FORMER SIEMENS E&A SITE (Continued)

Status Date: 04/02/1992

Tank ID: 1

Status: Installed Status Date: 01/01/1987

Tank ID:

Product1: Used Oil

Material: Cathodically Protected Steel

Capacity: 275 Pipe Material: Not Marked Pipe Type: Not Marked Overfill Protection: Yes

Overfill Installed: Not reported

Tank Exempt From Spill: Yes

Date Spill Device Installed: Not reported

BROWNFIELD:

Acreage: 6.66 Risk: Residential Restricted: Not-Restricted

RRS Code: 1-2 N-HSI Status: Date PPCAP Approved: 08/16/2007 Date PPCSR Approved: 12/01/2009

GA Financial Assurance 1:

Region: Facility ID: 601341 Financial Responsiblity: Not Marked

S82 PPG INK PRODUCTS NW 1195 MENLO DRIVE NORTHWEST

1/2-1 ATLANTA, GA 30318 0.730 mi.

3857 ft. Site 1 of 2 in cluster S

Relative: RCRA NonGen / NLR: Lower

Contact:

Date form received by agency: 10/16/1998

PPG INDUSTRIES INC Actual: Facility name: 915 ft. Facility address: 1195 MENLO DR NW

ATLANTA, GA 30318

GAD057301947

EPA ID: Mailing address: MENLO DR NW

ATLANTA, GA 30318 STEPHEN ROBINSON Contact address: 1195 MENLO DR NW

ATLANTA, GA 30318

Contact country: US

Contact telephone: (404) 355-9890 Contact email: Not reported

EPA Region:

Land type: Facility is not located on Indian land. Additional information is not known.

Classification: Non-Generator

Handler: Non-Generators do not presently generate hazardous waste Description:

1000119514

GAD057301947

RCRA NonGen / NLR

Financial Assurance

FINDS

LUST

UST

GA NON-HSI

1000413184

Distance Elevation Site EDR ID Number

Database(s) EPA ID Number

PPG INK PRODUCTS (Continued)

1000119514

Owner/Operator Summary:

Owner/operator name: Not reported
Owner/operator address: OWNERSTREET

OWNERCITY, WY 99999

Owner/operator country: Not reported
Owner/operator telephone: (404) 555-1212

Legal status: Private
Owner/Operator Type: Owner
Owner/Op start date: Not reported
Owner/Op end date: Not reported

Owner/operator name: OPERNAME
Owner/operator address: OPERSTREET

OPERCITY, WY 99999

Owner/operator country:

Owner/operator telephone:

Legal status:

Owner/Operator Type:

Owner/Op start date:

Owner/Op end date:

Not reported

Not reported

Not reported

Handler Activities Summary:

U.S. importer of hazardous waste: No Mixed waste (haz. and radioactive): No Recycler of hazardous waste: No Transporter of hazardous waste: Nο Treater, storer or disposer of HW: No Underground injection activity: No On-site burner exemption: No Furnace exemption: No Used oil fuel burner: No Used oil processor: No User oil refiner: No Used oil fuel marketer to burner: No Used oil Specification marketer: No Used oil transfer facility: No Used oil transporter: No

Waste code: D001

. Waste name: IGNITABLE WASTE

Waste code: K086

Waste name: SOLVENT WASHES AND SLUDGES, CAUSTIC WASHES AND SLUDGES, OR WATER

WASHES AND SLUDGES FROM CLEANING TUBS AND EQUIPMENT USED IN THE FORMULATION OF INK FROM PIGMENTS, DRIERS, SOAPS, AND STABILIZERS

CONTAINING CHROMIUM AND LEAD.

Historical Generators:

Date form received by agency: 07/29/1997

Site name: PPG INDUSTRIES INC Classification: Not a generator, verified

. Waste code: NONE None

Date form received by agency: 02/14/1990

Direction Distance

Elevation Site Database(s) EPA ID Number

PPG INK PRODUCTS (Continued)

1000119514

EDR ID Number

Site name: PPG INDUSTRIES INC - ATLANTA

Classification: Large Quantity Generator

Facility Has Received Notices of Violations:
Regulation violated:
Area of violation:
Date violation determined:
Date achieved compliance:
Violation lead agency:
Violations:
Violation Violation Violations:
Violation Violations:
Violati

Enforcement action: WRITTEN INFORMAL

Enforcement action date: 01/03/1991
Enf. disposition status: Not reported
Enf. disp. status date: Not reported
Enforcement lead agency: State
Proposed penalty amount: Not reported
Final penalty amount: Not reported
Paid penalty amount: Not reported

Regulation violated: Not reported
Area of violation: Generators - General

Date violation determined: 12/05/1990
Date achieved compliance: 01/18/1991
Violation lead agency: State

Enforcement action: WRITTEN INFORMAL

Enforcement action date: 01/03/1991
Enf. disposition status: Not reported
Enf. disp. status date: Not reported
Enforcement lead agency: State
Proposed penalty amount: Not reported
Final penalty amount: Not reported
Paid penalty amount: Not reported

Evaluation Action Summary:

Evaluation date: 09/03/2009

Evaluation: FOCUSED COMPLIANCE INSPECTION

Area of violation:

Date achieved compliance:

Evaluation lead agency:

Not reported

State

Evaluation date: 05/02/1995

Evaluation: COMPLIANCE EVALUATION INSPECTION ON-SITE

Area of violation:

Date achieved compliance:

Evaluation lead agency:

Not reported

Not reported

State

Evaluation date: 12/05/1990

Evaluation: FOCUSED COMPLIANCE INSPECTION

Area of violation: Generators - General

Date achieved compliance: 01/18/1991 Evaluation lead agency: State

Evaluation date: 12/05/1990

Evaluation: FOCUSED COMPLIANCE INSPECTION

Area of violation: LDR - General Date achieved compliance: 01/18/1991 Evaluation lead agency: State

Direction Distance Elevation

vation Site Database(s) EPA ID Number

PPG INK PRODUCTS (Continued)

1000119514

EDR ID Number

Evaluation date: 08/21/1990

Evaluation: NON-FINANCIAL RECORD REVIEW

Area of violation:

Date achieved compliance:

Evaluation lead agency:

Not reported

Not reported

State

Evaluation date: 03/18/1988

Evaluation: NON-FINANCIAL RECORD REVIEW

Area of violation:

Date achieved compliance:

Evaluation lead agency:

Not reported

Not reported

State

Evaluation date: 07/08/1986

Evaluation: NON-FINANCIAL RECORD REVIEW

Area of violation:

Date achieved compliance:

Evaluation lead agency:

Not reported

Not reported

State

FINDS:

Registry ID: 110001421621

Environmental Interest/Information System

AFS (Aerometric Information Retrieval System (AIRS) Facility Subsystem) replaces the former Compliance Data System (CDS), the National Emission Data System (NEDS), and the Storage and Retrieval of Aerometric Data (SAROAD). AIRS is the national repository for information concerning airborne pollution in the United States. AFS is used to track emissions and compliance data from industrial plants. AFS data are utilized by states to prepare State Implementation Plans to comply with regulatory programs and by EPA as an input for the estimation of total national emissions. AFS is undergoing a major redesign to support facility operating permits required under Title V of the Clean Air Act.

US EPA TRIS (Toxics Release Inventory System) contains information from facilities on the amounts of over 300 listed toxic chemicals that these facilities release directly to air, water, land, or that are transported off-site.

RCRAInfo is a national information system that supports the Resource Conservation and Recovery Act (RCRA) program through the tracking of events and activities related to facilities that generate, transport, and treat, store, or dispose of hazardous waste. RCRAInfo allows RCRA program staff to track the notification, permit, compliance, and corrective action activities required under RCRA.

AIR MINOR

NON HSI:

Latitude: 33.78810
Longitude: 84.423700
Ground Water Pathway Score: 3.78
On-Site Pathway Score: 13.33
Report Date: 01/01/1999
Additional Info: Not reported

Direction Distance

EDR ID Number Elevation Site Database(s) **EPA ID Number**

PPG INK PRODUCTS (Continued)

1000119514

Contamination: Not reported

LUST:

Facility ID: 09060129

Leak ID:

Confirmed Release Description: Cleanup Status: Transferred Date Received: 10/18/1991 Project Officer: Logan, William E.

Facility:

Facility Id: 9060129 Facility Status: Closed Facility Type: Industrial District: PIRT 5 Contact Id: 10172

Owner Name: PPG IND INC/C&R ENVIRONMENTAL E

Owner Address: PO BOX 2009 ALLISON PARK Owner City:

Owner State: PΑ Owner Zip: 15101

Owner City, St, Zip: ALLISON PARK, PA 15101

Owner Telephone: 412-492-5478

Tanks:

Tank ID:

Status: **Upgrade Repair Not Marked**

Status Date: Not reported

Tank ID: 1

Status: **Removed From Ground**

Status Date: 11/20/1991

Tank ID:

Status: Installed 01/01/1976 Status Date:

Tank ID:

Product1: Hazardous Substance

Material: Bare Steel 6000 Capacity: Pipe Material: **Bare Steel** Pipe Type: Not Marked Overfill Protection: Not reported Overfill Installed: Not reported Tank Exempt From Spill: Not reported Date Spill Device Installed: Not reported

Tank ID:

Status: **Upgrade Repair Not Marked**

Status Date: Not reported

Tank ID:

Status: Removed From Ground

11/20/1991 Status Date:

Tank ID: 2

Direction Distance

EDR ID Number Elevation Site Database(s) **EPA ID Number**

PPG INK PRODUCTS (Continued)

1000119514

1001481521

GAR000017285

RCRA NonGen / NLR

GA NON-HSI

Status: Installed 01/01/1976 Status Date:

Tank ID:

Product1: Hazardous Substance

Bare Steel Material: 6000 Capacity: Pipe Material: Bare Steel Pipe Type: Not Marked Overfill Protection: Not reported Overfill Installed: Not reported Tank Exempt From Spill: Not reported Date Spill Device Installed: Not reported

GA Financial Assurance 1:

Region:

Facility ID: 9060129 Financial Responsiblity: Not Marked

S83 STANDARD PRESS NW **1210 MENLO DR** ATLANTA, GA 30318

1/2-1 0.745 mi.

3935 ft. Site 2 of 2 in cluster S

RCRA NonGen / NLR: Relative:

Date form received by agency: 03/28/2001 Lower

STANDARD PRESS Facility name: Actual: Facility address: 1210 MENLO DR

914 ft. ATLANTA, GA 30318

EPA ID: GAR000017285 BARBARA NEVILLE Contact:

Contact address: Not reported Not reported

Contact country: US

(404) 351-6780 Contact telephone:

Not reported Contact email: EPA Region: 04 Land type: Private Classification: Non-Generator

Description: Handler: Non-Generators do not presently generate hazardous waste

Owner/Operator Summary:

ESTATE OF HARVEY SULMAN Owner/operator name:

Owner/operator address: 1210 MENLO DR

ATLANTA, GA 30318 Not reported

Owner/operator country: Owner/operator telephone: (404) 351-6780 Legal status: Private Owner/Operator Type: Owner Owner/Op start date: Not reported Owner/Op end date: Not reported

Handler Activities Summary:

U.S. importer of hazardous waste: No

Direction Distance

Elevation Site Database(s) EPA ID Number

STANDARD PRESS (Continued)

1001481521

EDR ID Number

Mixed waste (haz. and radioactive): No Recycler of hazardous waste: No Transporter of hazardous waste: No Treater, storer or disposer of HW: No Underground injection activity: No On-site burner exemption: No Furnace exemption: No Used oil fuel burner: Nο Used oil processor: No User oil refiner: No Used oil fuel marketer to burner: No Used oil Specification marketer: No Used oil transfer facility: No Used oil transporter: No

Historical Generators:

Date form received by agency: 03/06/2000

Site name: STANDARD PRESS
Classification: Not a generator, verified

Date form received by agency: 03/02/2000

Site name: STANDARD PRESS
Classification: Not a generator, verified

. Waste code: D005
. Waste name: BARIUM

Waste code: D006
Waste name: CADMIUM

Waste code: D007

Waste name: CHROMIUM

Waste code: F003

. Waste name: THE FOLLOWING SPENT NONHALOGENATED SOLVENTS: XYLENE, ACETONE, ETHYL

ACETATE, ETHYL BENZENE, ETHYL ETHER, METHYL ISOBUTYL KETONE, N-BUTYL

ALCOHOL, CYCLOHEXANONE, AND METHANOL; ALL SPENT SOLVENT MIXTURES/BLENDS CONTAINING, BEFORE USE, ONLY THE ABOVE SPENT NONHALOGENATED SOLVENTS; AND ALL SPENT SOLVENT MIXTURES/BLENDS CONTAINING, BEFORE USE, ONE OR MORE OF THE ABOVE NONHALOGENATED SOLVENTS, AND A TOTAL OF TEN PERCENT OR MORE (BY VOLUME) OF ONE OR MORE OF THOSE SOLVENTS LISTED IN F001, F002, F004, AND F005; AND STILL BOTTOMS FROM THE RECOVERY OF THESE SPENT SOLVENTS AND SPENT SOLVENT

MIXTURES.

Violation Status: No violations found

Evaluation Action Summary:

Evaluation date: 02/23/2000

Evaluation: COMPLIANCE EVALUATION INSPECTION ON-SITE

Area of violation:

Date achieved compliance:

Evaluation lead agency:

Not reported

Not reported

State

NON HSI:

Latitude: 33.78840 Longitude: 84.424700

Direction Distance

EDR ID Number Elevation Site Database(s) **EPA ID Number**

STANDARD PRESS (Continued)

1001481521

Ground Water Pathway Score: 3.25 On-Site Pathway Score: 16.11 Report Date: 04/01/1999 Additional Info: Not reported Contamination: Not reported

84 **GRINNELL SUPPLY SALES CO GA NON-HSI** U001629246

SSE 645 NORTHSIDE DR **LUST** N/A 1/2-1 ATLANTA, GA 30318 UST

0.788 mi. **Financial Assurance** 4159 ft.

NON HSI: Relative:

Latitude: Not reported Higher Longitude: Not reported Actual: Ground Water Pathway Score: 8.13

981 ft. On-Site Pathway Score:

Report Date: Not reported Additional Info: Not reported Contamination: Not reported

LUST:

Facility ID: 09060317

Leak ID: 1

Description: Confirmed Release Cleanup Status: NFA - No Further Action

Date Received: 11/18/1993 Project Officer: Heard, Tracey

Facility:

9060317 Facility Id: Facility Status: Closed Facility Type: Commercial District: PIRT 5 Contact Id: 10373

GRINNELL SUPPLY SALES COMPANY Owner Name:

645 NORTHSIDE DR Owner Address:

Owner City: ATLANTA Owner State: GΑ Owner Zip: 30302

Owner City, St, Zip: ATLANTA, GA 30302 404-524-6201

Owner Telephone:

Tanks:

Tank ID:

Upgrade Repair Not Marked Status:

Status Date: Not reported

Tank ID:

Status: **Removed From Ground**

11/15/1993 Status Date:

Tank ID:

Status: Installed Status Date: 01/01/1976

Tank ID: 1

Direction Distance

EDR ID Number Elevation Site Database(s) **EPA ID Number**

GRINNELL SUPPLY SALES CO (Continued)

U001629246

Product1: Gas Bare Steel Material: Capacity: 2000 Pipe Material: Bare Steel Pipe Type: Not Marked Overfill Protection: Not reported Overfill Installed: Not reported Tank Exempt From Spill: Not reported Date Spill Device Installed: Not reported

GA Financial Assurance 1:

Region:

Facility ID: 9060317 Financial Responsiblity: Not Marked

MIDTOWN MISSION CHURCH 85

GA NON-HSI S106678173 **ENE 380 14TH STREET**

N/A

S103439810

N/A

GA NON-HSI

1/2-1 ATLANTA, GA 30318

0.853 mi. 4505 ft.

NON HSI: Relative:

Latitude: 33.78583 Lower 84.398889 Longitude: Actual: Ground Water Pathway Score: 1.00

928 ft. On-Site Pathway Score: 0.00 Report Date: 03/04/2004 Additional Info: Not reported

> Contamination: bromodichloromethane

86 **HEMPHILL WATER TREATMENT COMPLEX NNE** TRABERT ST. @ HOWELL MILL & NORTHSIDE

1/2-1 ATLANTA, GA 30318

0.861 mi. 4544 ft.

NON HSI: Relative:

Latitude: 33.794 Lower

Longitude: -84.41 Ground Water Pathway Score: Actual: 8.13 924 ft. On-Site Pathway Score:

Report Date: Not reported Additional Info: Not reported Contamination: Not reported

Direction Distance

EDR ID Number Elevation Site Database(s) **EPA ID Number**

87 **ENGLISH STREET, BUILDING C** GA NON-HSI S111277735 NNW

1385 ENGLISH STREET, BUILDING C N/A

1/2-1 ATLANTA, GA 30318

0.882 mi. 4659 ft.

NON HSI: Relative:

Lower Latitude: 33.79277

Longitude: 84.420000 Actual: Ground Water Pathway Score: 2.44 885 ft. On-Site Pathway Score: 0.00

Report Date: 07/14/2011 Additional Info: Not reported

Contamination: H2O trichloroethene; OS tetrachloroethene

NATIONAL SMELTING AND REFINING CO. 88 GA NON-HSI \$104819435 N/A

NE 451 BISHOP ST.

ATLANTA, GA 30381 1/2-1

0.890 mi. 4698 ft.

NON HSI: Relative:

Latitude: Not reported Lower Longitude: Not reported

Actual: Ground Water Pathway Score: 2.2

946 ft. On-Site Pathway Score:

Report Date: Not reported Additional Info: Not reported

Contamination: benzo(a)pyrene; lead; benzo(a)anthracene; benzo(b)fluoranthene;

benzo(k)fluoranthene; acenaphthene; chrysene; fluoranthene; pyrene;

naphthalene; phenanthrene; benzene; ethylbenzene

1465 HOWELL MILL ROAD PROPERTY GA NON-HSI S108782045 89 N/A

North 1465 HOWELL MILL ROAD 1/2-1 ATLANTA, GA 30318

0.914 mi. 4824 ft.

NON HSI: Relative:

33.79583 Latitude: Lower Longitude: 84.415000

Actual: Ground Water Pathway Score: 4.90 915 ft. On-Site Pathway Score: 4.20

Report Date: 10/07/2007 Additional Info: Not reported Contamination: Trichloroethene

Direction Distance

EDR ID Number Elevation Site **EPA ID Number** Database(s)

T90 ATLANTIC STEEL INDUSTRIES, INC. GA NON-HSI S104819361 **ENE**

1300 MECASLIN ST. N/A

1/2-1 ATLANTA, GA 30318

0.914 mi.

4825 ft. Site 1 of 2 in cluster T

NON HSI: Relative:

Latitude: 33.4707 Lower

Longitude: -84.2355 Ground Water Pathway Score: 8

Actual: 909 ft. On-Site Pathway Score: 15

> Report Date: Not reported Additional Info: Not reported Contamination: Not reported

ATLANTIC STEEL CO T91 **RCRA-TSDF** 1000153595 **ENE** 1365 MECASLIN ST NW **CERC-NFRAP** GAD003326477

1/2-1 ATLANTA, GA 30318 **CORRACTS**

0.914 mi. RCRA NonGen / NLR

Site 2 of 2 in cluster T **FINDS** 4825 ft. **LUST** Relative: UST Lower **SPILLS**

Financial Assurance Actual:

909 ft. RCRA-TSDF:

Date form received by agency: 08/26/2003

ATLANTIC STEEL CO Facility name: Facility address: 1365 MECASLIN ST NW

ATLANTA, GA 30318

EPA ID: GAD003326477 Mailing address: 14TH ST STE B ATLANTA, GA 30318

Contact: **NEIL HARMON** Contact address: 14TH ST STE B ATLANTA, GA 30318

Contact country: US

Contact telephone: (404) 897-4626 Contact email: Not reported

EPA Region: 04 Private Land type: **TSDF** Classification:

Description: Handler is engaged in the treatment, storage or disposal of hazardous

Classification: Non-Generator

Description: Handler: Non-Generators do not presently generate hazardous waste

Owner/Operator Summary:

Owner/operator name: JACOBY DEVELOPMENT INC 1000 ABERNATHY RD NE Owner/operator address: ATLANTA, GA 30328

Owner/operator country: Not reported Owner/operator telephone: (404) 897-4626

Private Legal status: Owner/Operator Type: Owner Owner/Op start date: 10/25/2001 Owner/Op end date: Not reported

ATLANTIC STEEL COMPANY Owner/operator name:

Distance Elevation Site

Site Database(s) EPA ID Number

ATLANTIC STEEL CO (Continued)

1000153595

EDR ID Number

Owner/operator address: PO BOX 1714

ATLANTA, GA 30301

Owner/operator country: Not reported Owner/operator telephone: (404) 875-3441

Legal status: Private
Owner/Operator Type: Owner
Owner/Op start date: Not reported
Owner/Op end date: Not reported

Owner/operator name: UNKNOWN
Owner/operator address: Not reported

Not reported

Owner/operator country:

Owner/operator telephone:

Legal status:

Owner/Operator Type:

Owner/Op start date:

Owner/Op end date:

Not reported

Not reported

Operator

Operator

Othor/Op end date:

Not reported

Handler Activities Summary:

U.S. importer of hazardous waste: Nο Mixed waste (haz. and radioactive): No Recycler of hazardous waste: No Transporter of hazardous waste: No Treater, storer or disposer of HW: No Underground injection activity: No On-site burner exemption: No Furnace exemption: No Used oil fuel burner: No Used oil processor: No User oil refiner: No Used oil fuel marketer to burner: No Used oil Specification marketer: No Used oil transfer facility: No Used oil transporter: No

Historical Generators:

Date form received by agency: 03/04/2002

Site name: ATLANTIC STEEL CO
Classification: Large Quantity Generator

. Waste code: D001

Waste name: IGNITABLE WASTE

Waste code: D002

Waste name: CORROSIVE WASTE

Waste code: K061

. Waste name: EMISSION CONTROL DUST/SLUDGE FROM THE PRIMARY PRODUCTION OF STEEL IN

ELECTRIC FURNACES.

Date form received by agency: 12/10/1998

Site name: ATLANTIC STEEL INDUSTRIES, INC.

Classification: Large Quantity Generator

Date form received by agency: 02/24/1994

Direction Distance

Elevation Site Database(s) EPA ID Number

ATLANTIC STEEL CO (Continued)

1000153595

EDR ID Number

Site name: ATLANTIC STEEL INDUSTRIES INC

Classification: Large Quantity Generator

Date form received by agency: 08/16/1993

Site name: ATLANTIC STEEL CO
Classification: Large Quantity Generator

Date form received by agency: 08/16/1993

Site name: ATLANTIC STEEL CO
Classification: Not a generator, verified

. Waste code: F001

. Waste name: THE FOLLOWING SPENT HALOGENATED SOLVENTS USED IN DEGREASING:

TETRACHLOROETHYLENE, TRICHLORETHYLENE, METHYLENE CHLORIDE, 1,1,1-TRICHLOROETHANE, CARBON TETRACHLORIDE AND CHLORINATED

FLUOROCARBONS; ALL SPENT SOLVENT MIXTURES/BLENDS USED IN DEGREASING CONTAINING, BEFORE USE, A TOTAL OF TEN PERCENT OR MORE (BY VOLUME) OF ONE OR MORE OF THE ABOVE HALOGENATED SOLVENTS OR THOSE SOLVENTS LISTED

IN F002, F004, AND F005; AND STILL BOTTOMS FROM THE RECOVERY OF THESE

SPENT SOLVENTS AND SPENT SOLVENT MIXTURES.

Waste code: K061

. Waste name: EMISSION CONTROL DUST/SLUDGE FROM THE PRIMARY PRODUCTION OF STEEL IN

ELECTRIC FURNACES.

Date form received by agency: 02/24/1992

Site name: ATLANTIC STEEL CO
Classification: Large Quantity Generator

Date form received by agency: 02/14/1990

Site name: ATLANTIC STEEL CO
Classification: Large Quantity Generator

Date form received by agency: 11/19/1980

Site name: ATLANTIC STEEL CO
Classification: Large Quantity Generator

Corrective Action Summary:

Event date: 08/28/1986
Event: RFA Completed

Event date: 12/30/1986 Event: RFA Completed

Event date: 06/29/1987 Event: RFI Imposition

Event date: 09/25/1987

Event: RFI Workplan Approved

Event date: 11/08/1991

Event: CA Prioritization, Facility or area was assigned a low corrective

action priority.

Event date: 03/03/1992 Event: CA102

Direction Distance Elevation

stance EDR ID Number
evation Site Database(s) EPA ID Number

ATLANTIC STEEL CO (Continued)

1000153595

Event date: 03/26/1992 Event: CA931

Event date: 05/26/1992

Event: Stabilization Measures Evaluation, This facility is not amenable to

stabilization activity at the present time for reasons other than 1it appears to be technically infeasible or inappropriate (NF) or 2there is a lack of technical information (IN). Reasons for this conclusion may be the status of closure at the facility, the degree of risk, timing considerations, the status of corrective action work at

the facility, or other administrative considerations.

Event date: 09/08/1992 Event: CA931

Event date: 10/29/1992 Event: CA107

Event date: 12/14/1992 Event: CA108

Event date: 12/14/1992 Event: CA105

Event date: 03/09/1993 Event: CA931

Event date: 08/23/1993 Event: CA931

Event date: 03/28/1994 Event: CA931

Event date: 09/06/1994 Event: CA931

Event date: 11/28/1995 Event: CA931

Event date: 02/15/1996 Event: CA931

Event date: 08/19/1996 Event: CA931

Event date: 09/30/1996

Event: Igration of Contaminated Groundwater under Control, Unacceptable

migration of contaminated groundwater is observed or expected.

Event date: 09/30/1996

Event: Current Human Exposures under Control, Current human exposures are NOT

under control.

Event date: 02/26/1997 Event: CA931

Event date: 08/12/1997

Distance Elevation Site EDR ID Number

Database(s) EPA ID Number

ATLANTIC STEEL CO (Continued)

1000153595

Event: CA931

Event date: 05/20/1998 Event: CA931

Event date: 07/29/1998 Event: CA931

Event date: 08/03/1998 Event: CA932

Event date: 09/30/1998

Event: CA Prioritization, Facility or area was assigned a low corrective

action priority.

Event date: 01/06/1999

Event: RFI Report Received

Event date: 01/25/1999 Event: CA931

Event date: 02/10/1999 Event: CA932

Event date: 07/23/1999
Event: CA931

Event date: 08/03/1999 Event: CA932

Event date: 09/21/1999

Event: RFI Report Received

Event date: 12/10/1999

Event: RFI Workplan Approved

Event date: 02/17/2000 Event: CA931

Event date: 02/24/2000 Event: CA932

Event date: 08/01/2000 Event: CA931

Event date: 08/03/2000 Event: CA932

Event date: 09/07/2001

Event: Igration of Contaminated Groundwater under Control, Yes, Migration of

Contaminated Groundwater Under Control has been verified. Based on a review of information contained in the EI determination, it has been determined that migration of contaminated groundwater is under control at the facility. Specifically, this determination indicates that the migration of contaminated groundwater is under control, and that monitoring will be conducted to confirm that contaminated groundwater remains within the existing area of contaminated groundwater. This

Direction Distance

Elevation Site Database(s) EPA ID Number

ATLANTIC STEEL CO (Continued)

1000153595

EDR ID Number

determination will be re-evaluated when the Agency becomes aware of

significant changes at the facility.

Event date: 09/07/2001

Event: Current Human Exposures under Control, Yes, Current Human Exposures

Under Control has been verified. Based on a review of information contained in the EI determination, current human exposures are expected to be under control at the facility under current and reasonably expected conditions. This determination will be re-evaluated when the Agency/State becomes aware of significant

changes at the facility.

Facility Has Received Notices of Violations:

Regulation violated: SR - PERMIT II.H.2(d)

Area of violation: TSD IS-Ground-Water Monitoring

Date violation determined: 09/06/1994 Date achieved compliance: 03/30/1995 Violation lead agency: State

Enforcement action: WRITTEN INFORMAL

Enforcement action date: 01/19/1995
Enf. disposition status: Not reported
Enf. disp. status date: Not reported
Enforcement lead agency: State
Proposed penalty amount: Not reported
Final penalty amount: Not reported
Paid penalty amount: Not reported

Regulation violated: SR - II.H.2

Area of violation: TSD IS-Ground-Water Monitoring

Date violation determined: 09/06/1994
Date achieved compliance: 04/24/1995
Violation lead agency: State

Enforcement action: WRITTEN INFORMAL

Enforcement action date: 10/18/1994
Enf. disposition status: Not reported
Enf. disp. status date: Not reported
Enforcement lead agency: State

Proposed penalty amount: Not reported Final penalty amount: Not reported Paid penalty amount: Not reported

Regulation violated: SR - 270.11(a)(b)(d)
Area of violation: TSD - Closure/Post-Closure

Date violation determined: 09/06/1994
Date achieved compliance: 02/20/1995
Violation lead agency: State

Enforcement action: WRITTEN INFORMAL

Enforcement action date: 01/19/1995
Enf. disposition status: Not reported
Enf. disp. status date: Not reported
Enforcement lead agency: State
Proposed penalty amount: Not reported
Paid penalty amount: Not reported
Paid penalty amount: Not reported

Regulation violated: SR - II.H.1 (a)

Area of violation: TSD IS-Ground-Water Monitoring

Direction

Elevation Site Database(s) EPA ID Number

ATLANTIC STEEL CO (Continued)

1000153595

EDR ID Number

Date violation determined: 09/06/1994
Date achieved compliance: 03/07/1995
Violation lead agency: State

Enforcement action: WRITTEN INFORMAL

Enforcement action date: 01/19/1995
Enf. disposition status: Not reported
Enf. disp. status date: Not reported
Enforcement lead agency: State
Proposed penalty amount: Not reported
Final penalty amount: Not reported
Paid penalty amount: Not reported

Regulation violated: SR - 270.11(a)(b)(d)
Area of violation: TSD - Closure/Post-Closure

Date violation determined: 09/06/1994
Date achieved compliance: 02/20/1995
Violation lead agency: State

Enforcement action: WRITTEN INFORMAL

Enforcement action date: 10/18/1994
Enf. disposition status: Not reported
Enf. disp. status date: Not reported
Enforcement lead agency: State

Proposed penalty amount: Not reported Final penalty amount: Not reported Paid penalty amount: Not reported

Regulation violated: SR - II.H.2

Area of violation: TSD IS-Ground-Water Monitoring

Date violation determined: 09/06/1994
Date achieved compliance: 04/24/1995
Violation lead agency: State

Enforcement action: WRITTEN INFORMAL

Enforcement action date: 01/19/1995
Enf. disposition status: Not reported
Enf. disp. status date: Not reported
Enforcement lead agency: State
Proposed penalty amount: Not reported
Final penalty amount: Not reported
Paid penalty amount: Not reported

Regulation violated: SR - PERMIT II.H.2(d)

Area of violation: TSD IS-Ground-Water Monitoring

Date violation determined: 09/06/1994
Date achieved compliance: 03/30/1995
Violation lead agency: State

Enforcement action: WRITTEN INFORMAL

Enforcement action date: 10/18/1994
Enf. disposition status: Not reported
Enf. disp. status date: Not reported
Enforcement lead agency: State
Proposed penalty amount: Not reported

Proposed penalty amount: Not reported Final penalty amount: Not reported Not reported Not reported

Regulation violated: SR - II.H.1 (a)

Area of violation: TSD IS-Ground-Water Monitoring

Date violation determined: 09/06/1994

Direction Distance Elevation

evation Site Database(s) EPA ID Number

ATLANTIC STEEL CO (Continued)

1000153595

EDR ID Number

Date achieved compliance: 03/07/1995 Violation lead agency: State

Enforcement action: WRITTEN INFORMAL

Enforcement action date:

Enf. disposition status:

Enf. disp. status date:

Enforcement lead agency:

Proposed penalty amount:

Final penalty amount:

Paid penalty amount:

Not reported

Not reported

Not reported

Not reported

Regulation violated: SR - PERMIT COND. I.B.5.
Area of violation: TSD - Closure/Post-Closure

Date violation determined: 03/16/1994
Date achieved compliance: 05/16/1994
Violation lead agency: State

Enforcement action: WRITTEN INFORMAL

Enforcement action date: 04/04/1994
Enf. disposition status: Not reported
Enf. disp. status date: Not reported
Enforcement lead agency: State

Proposed penalty amount: Not reported Final penalty amount: Not reported Paid penalty amount: Not reported

Regulation violated: SR - permit cond. II.H.1.(a)
Area of violation: TSD - Closure/Post-Closure

Date violation determined: 03/16/1994
Date achieved compliance: 05/16/1994
Violation lead agency: State

Enforcement action: WRITTEN INFORMAL

Enforcement action date: 04/04/1994
Enf. disposition status: Not reported
Enf. disp. status date: Not reported
Enforcement lead agency: State
Proposed penalty amount: Not reported
Final penalty amount: Not reported
Paid penalty amount: Not reported

Regulation violated: SR - PREMIT COND. II.I.2.
Area of violation: TSD - Closure/Post-Closure

Date violation determined: 03/16/1994
Date achieved compliance: 05/16/1994
Violation lead agency: State

Enforcement action: WRITTEN INFORMAL

Enforcement action date: 04/04/1994
Enf. disposition status: Not reported
Enf. disp. status date: Not reported
Enforcement lead agency: State
Proposed penalty amount: Not reported
Final penalty amount: Not reported
Paid penalty amount: Not reported

Regulation violated: SR - PERMIT COND. I.F.2.
Area of violation: TSD - General Facility Standards

Date violation determined: 03/16/1994 Date achieved compliance: 05/16/1994

Direction Distance

Elevation Site Database(s) EPA ID Number

ATLANTIC STEEL CO (Continued)

1000153595

EDR ID Number

Violation lead agency: State

Enforcement action: WRITTEN INFORMAL

Enforcement action date: 04/04/1994
Enf. disposition status: Not reported
Enf. disp. status date: Not reported
Enforcement lead agency: State
Proposed penalty amount: Not reported
Final penalty amount: Not reported
Paid penalty amount: Not reported

Regulation violated: SR - 270.11
Area of violation: TSD - General
Date violation determined: 08/27/1993
Date achieved compliance: Violation lead agency: State

Enforcement action: WRITTEN INFORMAL

Enforcement action date: 08/27/1993
Enf. disposition status: Not reported
Enf. disp. status date: Not reported
Enforcement lead agency: State

Proposed penalty amount: Not reported Final penalty amount: Not reported Paid penalty amount: Not reported

Regulation violated: SR - PERMIT COND.

Area of violation: TSD - Financial Requirements

Date violation determined: 04/14/1993
Date achieved compliance: 07/08/1993
Violation lead agency: State

Enforcement action: FINAL 3008(A) COMPLIANCE ORDER

Enforcement action date: 09/28/1993
Enf. disposition status: Not reported
Enf. disp. status date: Not reported
Enforcement lead agency: State
Proposed penalty amount: 8000
Paid penalty amount: 8000

Regulation violated: SR - 264.143(g)

Area of violation: TSD - Financial Requirements

Date violation determined: 12/07/1992
Date achieved compliance: 09/27/1993
Violation lead agency: State

Enforcement action: WRITTEN INFORMAL

Enforcement action date: 01/15/1993
Enf. disposition status: Not reported
Enf. disp. status date: Not reported
Enforcement lead agency: State
Proposed penalty amount: Not reported
Final penalty amount: Not reported
Paid penalty amount: Not reported

Regulation violated: SR - 264.143(d)5

Area of violation: TSD - Financial Requirements

Date violation determined: 12/07/1992
Date achieved compliance: 09/27/1993
Violation lead agency: State

Direction Distance Elevation

vation Site Database(s) EPA ID Number

ATLANTIC STEEL CO (Continued)

1000153595

EDR ID Number

Enforcement action: WRITTEN INFORMAL

Enforcement action date: 01/29/1993
Enf. disposition status: Not reported
Enf. disp. status date: Not reported
Enforcement lead agency: State
Proposed penalty amount: Not reported
Final penalty amount: Not reported
Paid penalty amount: Not reported

Regulation violated: SR - 264.143(d)5

Area of violation: TSD - Financial Requirements

Date violation determined: 12/07/1992
Date achieved compliance: 09/27/1993
Violation lead agency: State

Enforcement action: WRITTEN INFORMAL

Enforcement action date: 12/08/1992
Enf. disposition status: Not reported
Enf. disp. status date: Not reported
Enforcement lead agency: State
Proposed penalty amount: Not reported

Proposed penalty amount: Not reported Final penalty amount: Not reported Paid penalty amount: Not reported

Regulation violated: SR - 264.143(g)

Area of violation: TSD - Financial Requirements

Date violation determined: 12/07/1992
Date achieved compliance: 09/27/1993
Violation lead agency: State

Enforcement action: VERBAL INFORMAL

Enforcement action date: 06/10/1993
Enf. disposition status: Not reported
Enf. disp. status date: Not reported
Enforcement lead agency: State
Proposed penalty amount: Not reported
Final penalty amount: Not reported
Paid penalty amount: Not reported

Regulation violated: SR - 264.143(d)5

Area of violation: TSD - Financial Requirements

Date violation determined: 12/07/1992
Date achieved compliance: 09/27/1993
Violation lead agency: State

Enforcement action: WRITTEN INFORMAL

Enforcement action date: 01/15/1993
Enf. disposition status: Not reported
Enf. disp. status date: Not reported
Enforcement action date: 01/15/1993
Not reported
State

Proposed penalty amount: Not reported Final penalty amount: Not reported Paid penalty amount: Not reported

Regulation violated: SR - 264.143(d),264.151(d)
Area of violation: TSD - Financial Requirements

Date violation determined: 12/07/1992
Date achieved compliance: 09/27/1993
Violation lead agency: State

Enforcement action: WRITTEN INFORMAL

Direction Distance Elevation

vation Site Database(s) EPA ID Number

ATLANTIC STEEL CO (Continued)

1000153595

EDR ID Number

Enforcement action date: 01/29/1993
Enf. disposition status: Not reported
Enf. disp. status date: Not reported
Enforcement lead agency: State
Proposed penalty amount: Not reported
Final penalty amount: Not reported
Paid penalty amount: Not reported

Regulation violated: SR - 264.143(g)

Area of violation: TSD - Financial Requirements

Date violation determined: 12/07/1992
Date achieved compliance: 09/27/1993
Violation lead agency: State

Enforcement action: WRITTEN INFORMAL

Enforcement action date: 01/29/1993
Enf. disposition status: Not reported
Enf. disp. status date: Not reported
Enforcement lead agency: State
Proposed penalty amount: Not reported
Final penalty amount: Not reported
Paid penalty amount: Not reported

Regulation violated: SR - 264.143(d),264.151(d)
Area of violation: TSD - Financial Requirements

Date violation determined: 12/07/1992
Date achieved compliance: 09/27/1993
Violation lead agency: State

Enforcement action: WRITTEN INFORMAL

Enforcement action date: 01/15/1993
Enf. disposition status: Not reported
Enf. disp. status date: Not reported
Enforcement lead agency: State
Proposed penalty amount: Not reported

Final penalty amount: Not reported Not reported Paid penalty amount: Not reported Not reported

Regulation violated: SR - 264.143(d),264.151(d)
Area of violation: TSD - Financial Requirements

Date violation determined: 12/07/1992
Date achieved compliance: 09/27/1993
Violation lead agency: State

Enforcement action: VERBAL INFORMAL

Enforcement action date: 06/10/1993
Enf. disposition status: Not reported
Enf. disp. status date: Not reported
Enforcement lead agency: State

Proposed penalty amount: Not reported Final penalty amount: Not reported Paid penalty amount: Not reported Not reported

Regulation violated: SR - 264.143(g)

Area of violation: TSD - Financial Requirements

Date violation determined: 12/07/1992
Date achieved compliance: 09/27/1993
Violation lead agency: State

Enforcement action: WRITTEN INFORMAL

Enforcement action date: 12/08/1992

Direction Distance

Elevation Site Database(s) EPA ID Number

ATLANTIC STEEL CO (Continued)

1000153595

EDR ID Number

Enf. disposition status: Not reported Enf. disp. status date: Not reported Enforcement lead agency: State Proposed penalty amount: Not reported Final penalty amount: Not reported Paid penalty amount: Not reported

Regulation violated: SR - 264.143(d),264.151(d)
Area of violation: TSD - Financial Requirements

Date violation determined: 12/07/1992
Date achieved compliance: 09/27/1993
Violation lead agency: State

Enforcement action: WRITTEN INFORMAL

Enforcement action date: 12/08/1992
Enf. disposition status: Not reported
Enf. disp. status date: Not reported
Enforcement lead agency: State
Proposed penalty amount: Not reported
Final penalty amount: Not reported
Paid penalty amount: Not reported

Regulation violated: SR - 264.143(d)5

Area of violation: TSD - Financial Requirements

Date violation determined: 12/07/1992
Date achieved compliance: 09/27/1993
Violation lead agency: State

Enforcement action: VERBAL INFORMAL

Enforcement action date: 06/10/1993
Enf. disposition status: Not reported
Enf. disp. status date: Not reported
Enforcement lead agency: State
Proposed penalty amount: Not reported
Final penalty amount: Not reported
Paid penalty amount: Not reported

Regulation violated: SR - 264.310(b)(1)

Area of violation: TSD - Closure/Post-Closure

Date violation determined: 03/12/1992
Date achieved compliance: 04/24/1992
Violation lead agency: State

Enforcement action: WRITTEN INFORMAL

Enforcement action date: 03/17/1992
Enf. disposition status: Not reported
Enf. disp. status date: Not reported
Enforcement lead agency: State

Proposed penalty amount: Not reported Final penalty amount: Not reported Paid penalty amount: Not reported

Regulation violated: SR - PERMIT COND II.H.1
Area of violation: TSD IS-Ground-Water Monitoring

Date violation determined: 03/21/1991
Date achieved compliance: 05/21/1991
Violation lead agency: State

Enforcement action: WRITTEN INFORMAL

Enforcement action date: 04/15/1991 Enf. disposition status: Not reported

Direction Distance

Elevation Site Database(s) EPA ID Number

ATLANTIC STEEL CO (Continued)

1000153595

EDR ID Number

Enf. disp. status date: Not reported Enforcement lead agency: State
Proposed penalty amount: Not reported Final penalty amount: Not reported Paid penalty amount: Not reported

Regulation violated: SR - PERMIT COND II.J.1
Area of violation: TSD IS-Ground-Water Monitoring

Date violation determined: 03/21/1991
Date achieved compliance: 05/21/1991
Violation lead agency: State

Enforcement action: WRITTEN INFORMAL

Enforcement action date: 04/15/1991
Enf. disposition status: Not reported
Enf. disp. status date: Not reported
Enforcement lead agency: State
Proposed penalty amount: Not reported
Paid penalty amount: Not reported
Paid penalty amount: Not reported

Regulation violated: SR - PERMIT COND II.I.2
Area of violation: TSD IS-Ground-Water Monitoring

Date violation determined: 02/26/1991
Date achieved compliance: 05/21/1991
Violation lead agency: State

Enforcement action: WRITTEN INFORMAL

Enforcement action date: 04/15/1991
Enf. disposition status: Not reported
Enf. disp. status date: Not reported
Enforcement lead agency: State
Proposed penalty amount: Not reported
Final penalty amount: Not reported
Paid penalty amount: Not reported

Regulation violated: SR - PERMIT COND I.B.5
Area of violation: TSD IS-Ground-Water Monitoring

Date violation determined: 02/26/1991
Date achieved compliance: 05/21/1991
Violation lead agency: State

Enforcement action: WRITTEN INFORMAL

Enforcement action date: 04/15/1991
Enf. disposition status: Not reported
Enf. disp. status date: Not reported
Enforcement lead agency: State
Proposed penalty amount: Not reported

Proposed penalty amount: Not reported Final penalty amount: Not reported Paid penalty amount: Not reported

Regulation violated: Not reported

Area of violation: TSD IS-Ground-Water Monitoring

Date violation determined: 03/27/1990
Date achieved compliance: 07/01/1990
Violation lead agency: State

Enforcement action: WRITTEN INFORMAL

Enforcement action date: 05/21/1990 Enf. disposition status: Not reported Enf. disp. status date: Not reported

Distance Elevation

ion Site Database(s) EPA ID Number

ATLANTIC STEEL CO (Continued)

1000153595

EDR ID Number

Enforcement lead agency: State
Proposed penalty amount: Not reported
Final penalty amount: Not reported
Paid penalty amount: Not reported

Regulation violated: Not reported TSD - General Date violation determined: 07/28/1986 Date achieved compliance: Violation lead agency: Not reported TSD - General 07/28/1986 10/13/1986 State

Enforcement action: WRITTEN INFORMAL

Enforcement action date: 08/07/1986
Enf. disposition status: Not reported
Enf. disp. status date: Not reported
Enforcement lead agency: State
Proposed penalty amount: Not reported
Final penalty amount: Not reported
Paid penalty amount: Not reported

Regulation violated: Not reported
Area of violation: TSD - General
Date violation determined: 12/20/1985
Date achieved compliance: 01/15/1986
Violation lead agency: State

Enforcement action: WRITTEN INFORMAL

Enforcement action date: 12/23/1985
Enf. disposition status: Not reported
Enf. disp. status date: Not reported
Enforcement lead agency: State
Proposed penalty amount: Not reported
Final penalty amount: Not reported
Paid penalty amount: Not reported

Regulation violated: Not reported Area of violation: TSD - General Date violation determined: 05/24/1985 Date achieved compliance: Violation lead agency: State

Enforcement action: WRITTEN INFORMAL

Enforcement action date: 05/24/1985
Enf. disposition status: Not reported
Enf. disp. status date: Not reported
Enforcement lead agency: State
Proposed penalty amount: Not reported
Final penalty amount: Not reported
Paid penalty amount: Not reported

Regulation violated: Not reported Area of violation: TSD - General Date violation determined: 03/05/1985
Date achieved compliance: Violation lead agency: State

Enforcement action: WRITTEN INFORMAL

Enforcement action date: 04/10/1985
Enf. disposition status: Not reported
Enf. disp. status date: Not reported
Enforcement lead agency: State

Distance Elevation S

on Site Database(s) EPA ID Number

ATLANTIC STEEL CO (Continued)

1000153595

EDR ID Number

Proposed penalty amount: Not reported Final penalty amount: Not reported Paid penalty amount: Not reported

Regulation violated:
Area of violation:
Date violation determined:
Date achieved compliance:
Violation lead agency:

Not reported
TSD - General
05/19/1981
08/12/1983
State

Enforcement action: WRITTEN INFORMAL

Enforcement action date: 06/07/1983
Enf. disposition status: Not reported
Enf. disp. status date: Not reported
Enforcement lead agency: State
Proposed penalty amount: Not reported
Final penalty amount: Not reported
Paid penalty amount: Not reported

Regulation violated: Not reported

Area of violation: TSD - Financial Requirements

Date violation determined: 05/19/1981
Date achieved compliance: 08/04/1983
Violation lead agency: State

Enforcement action: WRITTEN INFORMAL

Enforcement action date:

Enf. disposition status:

Enf. disposition status:

Enf. disp. status date:

Enforcement lead agency:

Proposed penalty amount:

Final penalty amount:

Paid penalty amount:

Not reported

Not reported

Not reported

Regulation violated: Not reported

Area of violation: TSD - Closure/Post-Closure

Date violation determined: 05/19/1981
Date achieved compliance: 11/08/1985
Violation lead agency: State

Enforcement action date:

Enforcement action: WRITTEN INFORMAL

06/07/1983

Enf. disposition status:

Enf. disp. status date:

Enforcement lead agency:

Proposed penalty amount:

Final penalty amount:

Paid penalty amount:

Not reported

Not reported

Not reported

Not reported

Not reported

Regulation violated: Not reported
Area of violation: TSD - General
Date violation determined: 05/19/1981
Date achieved compliance: 08/12/1983
Violation lead agency: State

Enforcement action: WRITTEN INFORMAL

Enforcement action date: 10/21/1982
Enf. disposition status: Not reported
Enf. disp. status date: Not reported
Enforcement lead agency: State
Proposed penalty amount: Not reported

Direction Distance

Elevation Site Database(s) EPA ID Number

ATLANTIC STEEL CO (Continued)

1000153595

EDR ID Number

Final penalty amount: Not reported Paid penalty amount: Not reported

Regulation violated: Not reported
Area of violation: TSD - General
Date violation determined: 05/19/1981
Date achieved compliance: 08/12/1983
Violation lead agency: State

Enforcement action: WRITTEN INFORMAL

Enforcement action date:

Enf. disposition status:

Enf. disp. status date:

Enforcement lead agency:

Proposed penalty amount:

Final penalty amount:

Paid penalty amount:

Enforcement lead agency:

State

Not reported

Not reported

Not reported

Not reported

Evaluation Action Summary:

Evaluation date: 11/03/2011

Evaluation: NON-FINANCIAL RECORD REVIEW

Area of violation:

Date achieved compliance:

Evaluation lead agency:

Not reported

Not reported

State

Evaluation date: 07/19/2000

Evaluation: COMPLIANCE SCHEDULE EVALUATION

Area of violation:

Date achieved compliance:

Evaluation lead agency:

Not reported

Not reported

State

Evaluation date: 10/20/1999

Evaluation: CORRECTIVE ACTION COMPLIANCE EVALUATION

Area of violation:

Date achieved compliance:
Evaluation lead agency:

Not reported
Not reported
State

Evaluation date: 10/20/1999

Evaluation: OPERATION AND MAINTENANCE INSPECTION

Area of violation:

Date achieved compliance:

Evaluation lead agency:

Not reported

Not reported

State

Evaluation date: 10/20/1999

Evaluation: COMPLIANCE EVALUATION INSPECTION ON-SITE

Area of violation:
Date achieved compliance:
Evaluation lead agency:
Not reported
State

Evaluation date: 07/15/1999

Evaluation: NON-FINANCIAL RECORD REVIEW

Area of violation:
Date achieved compliance:
Evaluation lead agency:

Not reported
Not reported
State

Evaluation date: 01/14/1999

Evaluation: NON-FINANCIAL RECORD REVIEW

Area of violation: Not reported

Direction Distance

Elevation Site Database(s) EPA ID Number

ATLANTIC STEEL CO (Continued)

1000153595

EDR ID Number

Date achieved compliance: Not reported Evaluation lead agency: State

Evaluation date: 12/10/1998

Evaluation: COMPLIANCE EVALUATION INSPECTION ON-SITE

Area of violation:
Date achieved compliance:
Evaluation lead agency:
Not reported
State

Evaluation date: 10/30/1998

Evaluation: CORRECTIVE ACTION COMPLIANCE EVALUATION

Area of violation:

Date achieved compliance:

Evaluation lead agency:

Not reported

Not reported

State

Evaluation date: 10/30/1998

Evaluation: OPERATION AND MAINTENANCE INSPECTION

Area of violation:

Date achieved compliance:

Evaluation lead agency:

Not reported

Not reported

State

Evaluation date: 04/03/1998

Evaluation: NON-FINANCIAL RECORD REVIEW

Area of violation:

Date achieved compliance:

Evaluation lead agency:

Not reported

Not reported

State

Evaluation date: 12/23/1997

Evaluation: COMPLIANCE EVALUATION INSPECTION ON-SITE

Area of violation:

Date achieved compliance:

Evaluation lead agency:

Not reported

Not reported

State

Evaluation date: 11/04/1997

Evaluation: OPERATION AND MAINTENANCE INSPECTION

Area of violation:
Date achieved compliance:
Evaluation lead agency:
Not reported
State

Evaluation date: 04/09/1997

Evaluation: COMPLIANCE EVALUATION INSPECTION ON-SITE

Area of violation:

Date achieved compliance:

Evaluation lead agency:

Not reported
Not reported
State

Evaluation date: 08/22/1996

Evaluation: FINANCIAL RECORD REVIEW

Area of violation:

Date achieved compliance:

Evaluation lead agency:

Not reported
Not reported
State

Evaluation date: 05/30/1996

Evaluation: COMPLIANCE EVALUATION INSPECTION ON-SITE

Area of violation:

Date achieved compliance:

Evaluation lead agency:

Not reported

Not reported

State

Direction Distance

Elevation Site Database(s) EPA ID Number

ATLANTIC STEEL CO (Continued)

1000153595

EDR ID Number

Evaluation date: 05/29/1996

Evaluation: OPERATION AND MAINTENANCE INSPECTION

Area of violation:

Date achieved compliance:

Evaluation lead agency:

Not reported
Not reported
State

Evaluation date: 09/26/1995

Evaluation: COMPLIANCE EVALUATION INSPECTION ON-SITE

Area of violation:

Date achieved compliance:

Evaluation lead agency:

Not reported
Not reported
State

Evaluation date: 09/06/1994

Evaluation: FOCUSED COMPLIANCE INSPECTION

Area of violation: TSD - Closure/Post-Closure

Date achieved compliance: 02/20/1995 Evaluation lead agency: State

Evaluation date: 09/06/1994

Evaluation: FOCUSED COMPLIANCE INSPECTION Area of violation: TSD IS-Ground-Water Monitoring

Date achieved compliance: 03/07/1995 Evaluation lead agency: State

Evaluation date: 09/06/1994

Evaluation: FOCUSED COMPLIANCE INSPECTION Area of violation: TSD IS-Ground-Water Monitoring

Date achieved compliance: 04/24/1995

Evaluation lead agency: State

Evaluation date: 09/06/1994

Evaluation: FOCUSED COMPLIANCE INSPECTION
Area of violation: TSD IS-Ground-Water Monitoring

Date achieved compliance: 03/30/1995 Evaluation lead agency: State

Evaluation date: 03/16/1994

Evaluation: COMPLIANCE EVALUATION INSPECTION ON-SITE

Area of violation: TSD - General Facility Standards

Date achieved compliance: 05/16/1994 Evaluation lead agency: State

Evaluation date: 03/16/1994

Evaluation: COMPLIANCE EVALUATION INSPECTION ON-SITE

Area of violation: TSD - Closure/Post-Closure

Date achieved compliance: 05/16/1994 Evaluation lead agency: State

Evaluation date: 09/28/1993

Evaluation: FINANCIAL RECORD REVIEW

Area of violation:

Date achieved compliance:

Evaluation lead agency:

Not reported

Not reported

State

Evaluation date: 08/27/1993

Evaluation: NON-FINANCIAL RECORD REVIEW

Area of violation: TSD - General

Direction Distance

Elevation Site Database(s) EPA ID Number

ATLANTIC STEEL CO (Continued)

1000153595

EDR ID Number

Date achieved compliance: 10/11/1993 Evaluation lead agency: State

Evaluation date: 07/08/1993

Evaluation: NOT A SIGNIFICANT NON-COMPLIER

Area of violation:
Date achieved compliance:
Evaluation lead agency:
Not reported
State

Evaluation date: 04/14/1993

Evaluation: SIGNIFICANT NON-COMPLIER

Area of violation:
Date achieved compliance:
Evaluation lead agency:
Not reported
State

Evaluation date: 04/06/1993

Evaluation: FINANCIAL RECORD REVIEW
Area of violation: TSD - Financial Requirements

Date achieved compliance: 07/08/1993 Evaluation lead agency: State

Evaluation date: 03/22/1993

Evaluation: COMPLIANCE EVALUATION INSPECTION ON-SITE

Area of violation:

Date achieved compliance:

Evaluation lead agency:

Not reported

Not reported

State

Evaluation date: 01/29/1993

Evaluation: FINANCIAL RECORD REVIEW Area of violation: TSD - Financial Requirements

Date achieved compliance: 09/27/1993 Evaluation lead agency: State

Evaluation date: 12/07/1992

Evaluation: FINANCIAL RECORD REVIEW Area of violation: TSD - Financial Requirements

Date achieved compliance: 09/27/1993 Evaluation lead agency: State

Evaluation date: 11/03/1992

Evaluation: OPERATION AND MAINTENANCE INSPECTION

Area of violation:

Date achieved compliance:

Evaluation lead agency:

Not reported
Not reported
State

Evaluation date: 08/30/1992

Evaluation: NON-FINANCIAL RECORD REVIEW

Area of violation:

Date achieved compliance:

Evaluation lead agency:

Not reported

Not reported

State

Evaluation date: 06/28/1992

Evaluation: NON-FINANCIAL RECORD REVIEW

Area of violation: Not reported
Date achieved compliance: Not reported
Evaluation lead agency: State

Direction Distance

Elevation Site Database(s) EPA ID Number

ATLANTIC STEEL CO (Continued)

1000153595

EDR ID Number

Evaluation date: 03/12/1992

Evaluation: COMPLIANCE EVALUATION INSPECTION ON-SITE

Area of violation: TSD - Closure/Post-Closure

Date achieved compliance: 04/24/1992 Evaluation lead agency: State

Evaluation date: 02/27/1991

Evaluation: GROUNDWATER MONITORING EVALUATION

Area of violation: TSD IS-Ground-Water Monitoring

Date achieved compliance: 05/21/1991 Evaluation lead agency: State

Evaluation date: 02/26/1991

Evaluation: COMPLIANCE EVALUATION INSPECTION ON-SITE

Area of violation: TSD IS-Ground-Water Monitoring

Date achieved compliance: 05/21/1991

Evaluation lead agency: EPA-Initiated Oversight/Observation/Training Actions

Evaluation date: 02/26/1991

Evaluation: COMPLIANCE EVALUATION INSPECTION ON-SITE

Area of violation: TSD - Financial Requirements

Date achieved compliance: 05/21/1991

Evaluation lead agency: EPA-Initiated Oversight/Observation/Training Actions

Evaluation date: 02/26/1991

Evaluation: COMPLIANCE EVALUATION INSPECTION ON-SITE

Area of violation: TSD IS-Ground-Water Monitoring

Date achieved compliance: 05/21/1991 Evaluation lead agency: State

Evaluation date: 03/27/1990

Evaluation: COMPLIANCE EVALUATION INSPECTION ON-SITE

Area of violation: TSD IS-Ground-Water Monitoring

Date achieved compliance: 07/01/1990 Evaluation lead agency: State

Evaluation date: 08/28/1989

Evaluation: NON-FINANCIAL RECORD REVIEW

Area of violation:

Date achieved compliance:

Evaluation lead agency:

Not reported

Not reported

State

Evaluation date: 08/16/1989

Evaluation: FOCUSED COMPLIANCE INSPECTION

Area of violation:

Date achieved compliance:

Evaluation lead agency:

Not reported
Not reported
State

Evaluation date: 05/05/1989

Evaluation: NON-FINANCIAL RECORD REVIEW

Area of violation:

Date achieved compliance:

Evaluation lead agency:

Not reported

Not reported

State

Evaluation date: 03/13/1989

Evaluation: COMPLIANCE EVALUATION INSPECTION ON-SITE

Area of violation: Not reported

Direction Distance

Elevation Site Database(s) EPA ID Number

ATLANTIC STEEL CO (Continued)

1000153595

EDR ID Number

Date achieved compliance: Not reported Evaluation lead agency: State

Evaluation date: 03/13/1989

Evaluation: OPERATION AND MAINTENANCE INSPECTION

Area of violation:
Date achieved compliance:
Evaluation lead agency:
Not reported
State

Evaluation date: 03/13/1989

Evaluation: GROUNDWATER MONITORING EVALUATION

Area of violation:
Date achieved compliance:
Evaluation lead agency:
Not reported
Not reported
State

Evaluation date: 03/07/1989

Evaluation: NON-FINANCIAL RECORD REVIEW

Area of violation:
Date achieved compliance:
Evaluation lead agency:
Not reported
State

Evaluation date: 01/23/1989

Evaluation: NON-FINANCIAL RECORD REVIEW

Area of violation:

Date achieved compliance:

Evaluation lead agency:

Not reported

Not reported

State

Evaluation date: 01/25/1988

Evaluation: NON-FINANCIAL RECORD REVIEW

Area of violation:

Date achieved compliance:

Evaluation lead agency:

Not reported

Not reported

State

Evaluation date: 11/19/1987

Evaluation: COMPLIANCE EVALUATION INSPECTION ON-SITE

Area of violation:

Date achieved compliance:

Evaluation lead agency:

Not reported

Not reported

State

Evaluation date: 10/13/1987

Evaluation: FINANCIAL RECORD REVIEW

Area of violation:
Date achieved compliance:
Evaluation lead agency:
Not reported
State

Evaluation date: 07/29/1987

Evaluation: FINANCIAL RECORD REVIEW

Area of violation:
Date achieved compliance:
Evaluation lead agency:
Not reported
Not reported
State

Evaluation date: 01/26/1987

Evaluation: FOCUSED COMPLIANCE INSPECTION

Area of violation:

Date achieved compliance:

Evaluation lead agency:

Not reported

Not reported

State

Direction Distance

Elevation Site Database(s) EPA ID Number

ATLANTIC STEEL CO (Continued)

1000153595

EDR ID Number

Evaluation date: 12/09/1986

Evaluation: GROUNDWATER MONITORING EVALUATION

Area of violation:

Date achieved compliance:

Evaluation lead agency:

Not reported

Not reported

State

Evaluation date: 10/14/1986

Evaluation: NON-FINANCIAL RECORD REVIEW

Area of violation:
Date achieved compliance:
Evaluation lead agency:

Not reported
Not reported
State

Evaluation date: 10/09/1986

Evaluation: COMPLIANCE SCHEDULE EVALUATION

Area of violation:

Date achieved compliance:

Evaluation lead agency:

Not reported

Not reported

State

Evaluation date: 10/09/1986

Evaluation: COMPLIANCE EVALUATION INSPECTION ON-SITE

Area of violation:

Date achieved compliance:

Evaluation lead agency:

Not reported

Not reported

State

Evaluation date: 07/28/1986

Evaluation: COMPLIANCE EVALUATION INSPECTION ON-SITE

Area of violation: TSD - General Date achieved compliance: 10/13/1986 Evaluation lead agency: State

Evaluation date: 02/19/1986

Evaluation: COMPLIANCE SCHEDULE EVALUATION

Area of violation:

Date achieved compliance:

Evaluation lead agency:

Not reported

Not reported

State

Evaluation date: 02/19/1986

Evaluation: COMPLIANCE EVALUATION INSPECTION ON-SITE

Area of violation:
Date achieved compliance:
Evaluation lead agency:
Not reported
State

Evaluation date: 01/10/1986

Evaluation: NON-FINANCIAL RECORD REVIEW

Area of violation: Not reported Date achieved compliance: Not reported Evaluation lead agency: State

Evaluation date: 12/20/1985

Evaluation: FOCUSED COMPLIANCE INSPECTION

Area of violation: TSD - General Date achieved compliance: 01/15/1986 Evaluation lead agency: State

Evaluation date: 07/05/1985

Evaluation: FINANCIAL RECORD REVIEW

Area of violation: Not reported

Direction Distance

Elevation Site Database(s) EPA ID Number

ATLANTIC STEEL CO (Continued)

1000153595

EDR ID Number

Date achieved compliance: Not reported Evaluation lead agency: State

Evaluation date: 05/24/1985

Evaluation: NON-FINANCIAL RECORD REVIEW

Area of violation: TSD - General Date achieved compliance: 10/25/1985 Evaluation lead agency: State

Evaluation date: 03/18/1985

Evaluation: FOCUSED COMPLIANCE INSPECTION

Area of violation:
Date achieved compliance:
Evaluation lead agency:
Not reported
State

Evaluation date: 03/15/1985

Evaluation: COMPLIANCE EVALUATION INSPECTION ON-SITE

Area of violation: Not reported Date achieved compliance: Not reported

Evaluation lead agency: EPA-Initiated Oversight/Observation/Training Actions

Evaluation date: 03/14/1985

Evaluation: COMPLIANCE SCHEDULE EVALUATION

Area of violation: Not reported Date achieved compliance: Not reported

Evaluation lead agency: EPA-Initiated Oversight/Observation/Training Actions

Evaluation date: 03/05/1985

Evaluation: COMPLIANCE EVALUATION INSPECTION ON-SITE

Area of violation: TSD - General Date achieved compliance: 11/08/1985 Evaluation lead agency: State

Evaluation date: 12/18/1984

Evaluation: NON-FINANCIAL RECORD REVIEW

Area of violation:

Date achieved compliance:

Evaluation lead agency:

Not reported

Not reported

State

Evaluation date: 11/16/1984

Evaluation: FINANCIAL RECORD REVIEW

Area of violation: Not reported Date achieved compliance: Not reported Evaluation lead agency: State

Evaluation date: 05/19/1981

Evaluation: COMPLIANCE EVALUATION INSPECTION ON-SITE

Area of violation: TSD - Financial Requirements

Date achieved compliance: 08/04/1983 Evaluation lead agency: State

Evaluation date: 05/19/1981

Evaluation: COMPLIANCE EVALUATION INSPECTION ON-SITE

Area of violation: TSD - Closure/Post-Closure

Date achieved compliance: 11/08/1985 Evaluation lead agency: State

Direction Distance

Elevation Site Database(s) EPA ID Number

ATLANTIC STEEL CO (Continued)

1000153595

EDR ID Number

Evaluation date: 05/19/1981

Evaluation: COMPLIANCE EVALUATION INSPECTION ON-SITE

Area of violation: TSD - General Date achieved compliance: 08/12/1983
Evaluation lead agency: State

CERC-NFRAP:

Site ID: 0401379

Federal Facility: Not a Federal Facility NPL Status: Not on the NPL

Non NPL Status: NFRAP-Site does not qualify for the NPL based on existing information

CERCLIS-NFRAP Site Contact Details:

Contact Sequence ID: 4752046.00000
Person ID: 4000275.00000

Contact Sequence ID: 4777166.00000
Person ID: 13002428.00000

Contact Sequence ID: 4822251.00000
Person ID: 4272610.00000

CERCLIS-NFRAP Site Alias Name(s):

Alias Name: ATLANTIC STEEL CO

Alias Address: Not reported

FULTON, GA

CERCLIS-NFRAP Assessment History:

Action: DISCOVERY Date Started: //

Date Completed: 08/01/80
Priority Level: Not reported

Action: PRELIMINARY ASSESSMENT

Date Started: / /
Date Completed: 03/01/85

Priority Level: NFRAP-Site does not qualify for the NPL based on existing information

Action: ARCHIVE SITE

Date Started: / /
Date Completed: 12/19/96
Priority Level: Not reported

CORRACTS:

EPA ID: GAD003326477

EPA Region: 04

Area Name: REGULATED UNIT - WASTE PILE

Actual Date: 20000801 Action: CA931 NAICS Code(s): 11111

Soybean Farming

Not reported

Original schedule date: Not reported Schedule end date: Not reported

Distance

Elevation Site Database(s) EPA ID Number

ATLANTIC STEEL CO (Continued)

EPA ID: GAD003326477

EPA Region: 04

Area Name: REGULATED UNIT - WASTE PILE

Actual Date: 20000803 Action: CA932 NAICS Code(s): 11111

Soybean Farming

Original schedule date: Not reported Schedule end date: Not reported

EPA ID: GAD003326477

EPA Region: 04

Area Name: REGULATED UNIT - WASTE PILE

Actual Date: 19980803 Action: CA932 NAICS Code(s): 11111

Soybean Farming

Original schedule date: Not reported Schedule end date: Not reported

EPA ID: GAD003326477

EPA Region: 04

Area Name: REGULATED UNIT - WASTE PILE

Actual Date: 19990803 Action: CA932 NAICS Code(s): 11111

Soybean Farming

Original schedule date: Not reported Schedule end date: Not reported

EPA ID: GAD003326477

EPA Region: 04

Area Name: MW-1 (ABANDONED)

Actual Date: 19920303
Action: CA102
NAICS Code(s): 11111

Soybean Farming

Original schedule date: Not reported Schedule end date: Not reported

EPA ID: GAD003326477

EPA Region: 04

Area Name: ENTIRE FACILITY

Actual Date: 19990106

Action: CA190 - RFI Report Received

NAICS Code(s): 11111

Soybean Farming

Original schedule date: Not reported Schedule end date: Not reported

EPA ID: GAD003326477

EPA Region: 04

Area Name: ENTIRE FACILITY
Actual Date: 19940906
Action: CA931

NAICS Code(s): CA931

Soybean Farming

EDR ID Number

1000153595

Direction Distance

Elevation Site Database(s) EPA ID Number

ATLANTIC STEEL CO (Continued)

1000153595

EDR ID Number

Original schedule date: Not reported Schedule end date: Not reported

EPA ID: GAD003326477

EPA Region: 04

Area Name: ENTIRE FACILITY

Actual Date: 20010907

Action: CA725YE - Current Human Exposures Under Control, Yes, Current Human

Exposures Under Control has been verified

NAICS Code(s): 11111

Soybean Farming

Original schedule date: 20010930 Schedule end date: Not reported

EPA ID: GAD003326477

EPA Region: 04

Area Name: ENTIRE FACILITY

Actual Date: 20010907

Action: CA750YE - Migration of Contaminated Groundwater under Control, Yes,

Migration of Contaminated Groundwater Under Control has been verified

NAICS Code(s): 11111

Soybean Farming

Original schedule date: 20010930 Schedule end date: Not reported

EPA ID: GAD003326477

EPA Region: 04

Area Name: ENTIRE FACILITY

Actual Date: 19911108

Action: CA075LO - CA Prioritization, Facility or area was assigned a low

corrective action priority

NAICS Code(s): 11111

Soybean Farming

Original schedule date: Not reported Schedule end date: Not reported

EPA ID: GAD003326477

EPA Region: 04

Area Name: REGULATED UNIT - WASTE PILE

Actual Date: 19920908
Action: CA931
NAICS Code(s): 11111

Soybean Farming

Original schedule date: Not reported Schedule end date: Not reported

EPA ID: GAD003326477

EPA Region: 04

Area Name: REGULATED UNIT - WASTE PILE

Actual Date: 19930309 Action: CA931 NAICS Code(s): 11111

Soybean Farming

Original schedule date: Not reported Schedule end date: Not reported

EPA ID: GAD003326477

Direction Distance

Elevation Site Database(s) EPA ID Number

ATLANTIC STEEL CO (Continued)

EPA Region: 04

Area Name: ENTIRE FACILITY

Actual Date: 19991210

Action: CA150 - RFI Workplan Approved

NAICS Code(s): 11111

Soybean Farming
Original schedule date: Not reported
Schedule end date: Not reported

EPA ID: GAD003326477

EPA Region: 04

Area Name: REGULATED UNIT - WASTE PILE

Actual Date: 19990210
Action: CA932
NAICS Code(s): 11111

Soybean Farming

Original schedule date: 19990210 Schedule end date: Not reported

EPA ID: GAD003326477

EPA Region: 04

Area Name: REGULATED UNIT - WASTE PILE

Actual Date: 19970812 Action: CA931 NAICS Code(s): 11111

Soybean Farming

Original schedule date: Not reported Schedule end date: Not reported

EPA ID: GAD003326477

EPA Region: 04

Area Name: MW-1 (ABANDONED)

Actual Date: 19921214 Action: CA108 NAICS Code(s): 11111

Soybean Farming

Original schedule date: Not reported Schedule end date: Not reported

EPA ID: GAD003326477

EPA Region: 04

Area Name: MW-1 (ABANDONED)

Actual Date: 19921214 Action: CA105 NAICS Code(s): 11111

Soybean Farming

Original schedule date: Not reported Schedule end date: Not reported

EPA ID: GAD003326477

EPA Region: 04

Area Name: REGULATED UNIT - WASTE PILE

Actual Date: 19960215
Action: CA931
NAICS Code(s): 11111

Soybean Farming

Original schedule date: Not reported

EDR ID Number

1000153595

Distance

Elevation Site Database(s) EPA ID Number

ATLANTIC STEEL CO (Continued)

1000153595

EDR ID Number

Schedule end date: Not reported

EPA ID: GAD003326477

EPA Region: 04

Area Name: REGULATED UNIT - WASTE PILE

Actual Date: 20000217 Action: CA931 NAICS Code(s): 11111

Soybean Farming

Original schedule date: Not reported Schedule end date: Not reported

EPA ID: GAD003326477

EPA Region: 04

Area Name: REGULATED UNIT - WASTE PILE

Actual Date: 19960819
Action: CA931
NAICS Code(s): 11111

Soybean Farming

Original schedule date: Not reported Schedule end date: Not reported

EPA ID: GAD003326477

EPA Region: 04

Area Name: REGULATED UNIT - WASTE PILE

Actual Date: 19980520 Action: CA931 NAICS Code(s): 11111

Soybean Farming

Original schedule date: Not reported Schedule end date: Not reported

EPA ID: GAD003326477

EPA Region: 04

Area Name: ENTIRE FACILITY

Actual Date: 19990921

Action: CA190 - RFI Report Received

NAICS Code(s): 11111

Soybean Farming

Original schedule date: Not reported Schedule end date: Not reported

EPA ID: GAD003326477

EPA Region: 04

Area Name: REGULATED UNIT - WASTE PILE

Actual Date: 19930823 Action: CA931 NAICS Code(s): 11111

Soybean Farming
Original schedule date: Not reported
Schedule end date: Not reported

EPA ID: GAD003326477

EPA Region: 04

Area Name: REGULATED UNIT - WASTE PILE

Actual Date: 19990723 Action: CA931

Direction Distance

Elevation Site Database(s) EPA ID Number

ATLANTIC STEEL CO (Continued)

1000153595

EDR ID Number

NAICS Code(s): 11111

Soybean Farming
Original schedule date: Not reported
Schedule end date: Not reported

EPA ID: GAD003326477

EPA Region: 04

Area Name: REGULATED UNIT - WASTE PILE

 Actual Date:
 20000224

 Action:
 CA932

 NAICS Code(s):
 11111

Soybean Farming

Original schedule date: Not reported Schedule end date: Not reported

EPA ID: GAD003326477

EPA Region: 04

Area Name: REGULATED UNIT - WASTE PILE

Actual Date: 19990125 Action: CA931 NAICS Code(s): 11111

Soybean Farming

Original schedule date: Not reported Schedule end date: Not reported

EPA ID: GAD003326477

EPA Region: 04

Area Name: ENTIRE FACILITY

Actual Date: 19870925

Action: CA150 - RFI Workplan Approved

NAICS Code(s): 11111

Soybean Farming

Original schedule date: Not reported Schedule end date: Not reported

EPA ID: GAD003326477

EPA Region: 04

Area Name: ENTIRE FACILITY

Actual Date: 19970226 Action: CA931 NAICS Code(s): 11111

Soybean Farming

Original schedule date: Not reported Schedule end date: Not reported

EPA ID: GAD003326477

EPA Region: 04

Area Name: REGULATED UNIT - WASTE PILE

Actual Date: 19920326 Action: CA931 NAICS Code(s): 11111

Soybean Farming

Original schedule date: Not reported Schedule end date: Not reported

EPA ID: GAD003326477

EPA Region: 04

Direction Distance Elevation

vation Site Database(s) EPA ID Number

ATLANTIC STEEL CO (Continued)

1000153595

EDR ID Number

Area Name: ENTIRE FACILITY

Actual Date: 19920526

Action: CA225NR - Stabilization Measures Evaluation, This facility is, not

amenable to stabilization activity at the, present time for reasons

other than (1) it appears to be technically, infeasible or

inappropriate (NF) or (2) there is a lack of technical, information (IN). Reasons for this conclusion may be the status of, closure at the facility, the degree of risk, timing considerations, the status of corrective action work at the facility, or other, administrative

considerations

NAICS Code(s): 11111

Soybean Farming

Original schedule date: Not reported Schedule end date: Not reported

EPA ID: GAD003326477

EPA Region: 04

Area Name: ENTIRE FACILITY

Actual Date: 19860828

Action: CA050 - RFA Completed

NAICS Code(s): 11111

Soybean Farming

Original schedule date: Not reported Schedule end date: Not reported

EPA ID: GAD003326477

EPA Region: 04

Area Name: ENTIRE FACILITY

Actual Date: 19940328
Action: CA931
NAICS Code(s): 11111

Soybean Farming

Original schedule date: Not reported Schedule end date: Not reported

EPA ID: GAD003326477

EPA Region: 04

Area Name: ENTIRE FACILITY

Actual Date: 19951128
Action: CA931
NAICS Code(s): 11111

Soybean Farming

Original schedule date: Not reported Schedule end date: Not reported

EPA ID: GAD003326477

EPA Region: 04

Area Name: REGULATED UNIT - WASTE PILE

Actual Date: 19980729
Action: CA931
NAICS Code(s): 11111

Soybean Farming
Original schedule date: Not reported
Schedule end date: Not reported

EPA ID: GAD003326477

EPA Region: 04

Direction Distance

Elevation Site Database(s) EPA ID Number

ATLANTIC STEEL CO (Continued)

1000153595

EDR ID Number

Area Name: ENTIRE FACILITY

Actual Date: 19870629

Action: CA100 - RFI Imposition

NAICS Code(s): 11111

Soybean Farming

Original schedule date: Not reported Schedule end date: Not reported

EPA ID: GAD003326477

EPA Region: 04

Area Name: MW-1 (ABANDONED)

Actual Date: 19921029
Action: CA107
NAICS Code(s): 11111

Soybean Farming

Original schedule date: Not reported Schedule end date: Not reported

EPA ID: GAD003326477

EPA Region: 04

Area Name: ENTIRE FACILITY

Actual Date: 19861230

Action: CA050 - RFA Completed

NAICS Code(s): 11111

Soybean Farming
Original schedule date: Not reported
Schedule end date: Not reported

EPA ID: GAD003326477

EPA Region: 04

Area Name: ENTIRE FACILITY

Actual Date: 19960930

Action: CA750NO - Migration of Contaminated Groundwater under Control,

Unacceptable migration of contaminated groundwater is observed or

expected

NAICS Code(s): 11111

Soybean Farming

Original schedule date: Not reported Schedule end date: Not reported

EPA ID: GAD003326477

EPA Region: 04

Area Name: ENTIRE FACILITY

Actual Date: 19960930

Action: CA725NO - Current Human Exposures Under Control, Current human

exposures are NOT under control

NAICS Code(s): 11111

Soybean Farming
Original schedule date: Not reported
Schedule end date: Not reported

EPA ID: GAD003326477

EPA Region: 04

Area Name: ENTIRE FACILITY
Actual Date: 19980930

Action: CA075LO - CA Prioritization, Facility or area was assigned a low

corrective action priority

Direction Distance

Elevation Site Database(s) EPA ID Number

ATLANTIC STEEL CO (Continued)

1000153595

EDR ID Number

NAICS Code(s): 11111

Soybean Farming
Original schedule date: Not reported
Schedule end date: Not reported

FINDS:

Registry ID: 110000611641

Environmental Interest/Information System

US EPA TRIS (Toxics Release Inventory System) contains information from facilities on the amounts of over 300 listed toxic chemicals that these facilities release directly to air, water, land, or that are transported off-site.

RCRAInfo is a national information system that supports the Resource Conservation and Recovery Act (RCRA) program through the tracking of events and activities related to facilities that generate, transport, and treat, store, or dispose of hazardous waste. RCRAInfo allows RCRA program staff to track the notification, permit, compliance, and corrective action activities required under RCRA.

LUST:

Facility ID: 00600289

Leak ID: 2

Description: Confirmed Release
Cleanup Status: NFA - No Further Action

Date Received: 01/05/1993
Project Officer: Talley,Carla M

Facility:

Facility Id: 600289
Facility Status: Closed
Facility Type: Industrial
District: PIRT 5
Contact Id: 6560

Owner Name: ATLANTIC STEEL COMPANY

Owner Address: P O BOX 1714
Owner City: ATLANTA
Owner State: GA
Owner Zip: 30301

Owner City,St,Zip: ATLANTA, GA 30301

Owner Telephone: 404-897-4641

Tanks:

Tank ID:

Status: Upgrade Repair Not Marked

Status Date: Not reported

Tank ID:

Status: Removed From Ground

Status Date: 08/12/1992

Tank ID: 1

Status: Installed

MAP FINDINGS Map ID

Direction Distance

EDR ID Number Elevation Site Database(s) **EPA ID Number**

ATLANTIC STEEL CO (Continued)

1000153595

Status Date: 05/15/1956

Tank ID: 1 Product1: Gas Material: Bare Steel 8100 Capacity: Pipe Material: Bare Steel Pipe Type: Not Marked Overfill Protection: Not reported Overfill Installed: Not reported Tank Exempt From Spill: Not reported Date Spill Device Installed: Not reported

Tank ID:

Upgrade Repair Not Marked Status:

Status Date: Not reported

Tank ID: 2

Removed From Ground Status:

Status Date: 07/07/1989

Tank ID: 2

Status: Installed Status Date: 05/15/1956

Tank ID: 2 Product1: Gas Material: Bare Steel 3000 Capacity: Pipe Material: Bare Steel Not Marked Pipe Type: Overfill Protection: Not reported Overfill Installed: Not reported Tank Exempt From Spill: Not reported Date Spill Device Installed: Not reported

Tank ID:

Upgrade Repair Not Marked Status:

Status Date: Not reported

Tank ID: 3

Status: **Removed From Ground**

Status Date: 04/16/1991

Tank ID: 3

Status: Installed Status Date: 05/15/1956

Tank ID: 3 Product1: Diesel Material: Bare Steel Capacity: 10000 Pipe Material: Bare Steel Pipe Type: Not Marked Overfill Protection: Not reported Overfill Installed: Not reported Tank Exempt From Spill: Not reported

Direction Distance Elevation

Site Database(s) EPA ID Number

ATLANTIC STEEL CO (Continued)

1000153595

EDR ID Number

Date Spill Device Installed: Not reported

SPILLS:

CTS Number: Not reported

Spill Number: 04

UN Number: Not reported UN Number2: Not reported Report Number: Not reported Report Date: Not reported Report Time: Not reported Spill Date: 09/06/2000 Spill Time: Not reported Incident Type: Not reported

Material Involved: pcb

Quantity: Not reported Phase: Not reported Radioactive: Not reported

Waterway Impctd: N

Evacuation: Not reported Not reported Caller: Organization: Not reported Org Phone: Not reported Primary Concern: Not reported Not reported Associate Name: Investigation Date: Not reported Not reported Resolved: Closure Date: Not reported Ten Days Follow Up: Not reported Not reported Transferred Record: **Emergency Units:** Not reported Responsible Prty: Not reported RP Contact: Not reported RP Address: Not reported RP Phone: Not reported RP City: Not reported Action Code: Not reported Action: Not reported Not reported Investigator: **EOC Operator**: Not reported Time EOC Notifd: Not reported Time Dispatched: Not reported Complaint Code: Not reported Complaint ID: Not reported **Cmplaint Referred:** Not reported Report Sum: Not reported At: Not reported DDO: Not reported Date Recieved: Not reported Referred: Not reported Substance: Not reported Location: Not reported Not reported Source: Not reported Details:

Not reported

Not reported

Not reported

Additional Info:

Incident Type:

Incident:

MAP FINDINGS Map ID

Direction Distance

EDR ID Number Elevation Site Database(s) **EPA ID Number**

ATLANTIC STEEL CO (Continued)

1000153595

1015733336

GA Financial Assurance 1:

Region:

Facility ID: 600289

Financial Responsiblity: G.U.S.T. Trust Fund

92 TRI CHEM CORPORATION **ENE** 1269 MECASLIN STREET NW 1/2-1

0.914 mi. 4827 ft.

ATLANTA, GA 30318

RCRA-TSDF CERC-NFRAP GAD082830803 **CORRACTS** RCRA NonGen / NLR

RCRA-TSDF: Relative:

Date form received by agency: 05/31/2005 Lower

Facility name: TRI CHEM CORPORATION Facility address: 1269 MECASLIN STREET NW

Actual: 907 ft.

ATLANTA, GA 30318

EPA ID: GAD082830803

MECASLIN STREET N W Mailing address:

ATLANTA, GA 30318

Contact: Not reported Contact address: Not reported

Not reported

Contact country: US

Contact telephone: Not reported Contact email: Not reported

EPA Region: 04

Land type: Facility is not located on Indian land. Additional information is not known.

TSDF Classification:

Description: Handler is engaged in the treatment, storage or disposal of hazardous

waste

Classification: Non-Generator

Description: Handler: Non-Generators do not presently generate hazardous waste

Handler Activities Summary:

U.S. importer of hazardous waste: No Mixed waste (haz. and radioactive): No Recycler of hazardous waste: No Transporter of hazardous waste: No Treater, storer or disposer of HW: No Underground injection activity: No On-site burner exemption: No Furnace exemption: No Used oil fuel burner: Nο Used oil processor: No User oil refiner: No Used oil fuel marketer to burner: No Used oil Specification marketer: No Used oil transfer facility: No Used oil transporter: No

Historical Generators:

Date form received by agency: 12/10/1998

TRI CHEM COMPANY Site name: Classification: Large Quantity Generator

Date form received by agency: 02/23/1996

Direction Distance

Elevation Site Database(s) EPA ID Number

TRI CHEM CORPORATION (Continued)

1015733336

EDR ID Number

Site name: TRI CHEM COMPANY
Classification: Not a generator, verified

Date form received by agency: 02/10/1994

Site name: TRI CHEM COMPANY
Classification: Not a generator, verified

Date form received by agency: 03/12/1992

Site name: TRI CHEM CORPORATION
Classification: Not a generator, verified

Date form received by agency: 02/25/1992

Site name: TRI CHEM COMPANY
Classification: Not a generator, verified

Date form received by agency: 03/01/1990

Site name: TRI CHEM CORPORATION
Classification: Large Quantity Generator

Date form received by agency: 11/19/1980

Site name: TRI CHEM CORPORATION
Classification: Not a generator, verified

Date form received by agency: 08/18/1980

Site name: TRI CHEM CORPORATION
Classification: Not a generator, verified

. Waste code: K061

. Waste name: EMISSION CONTROL DUST/SLUDGE FROM THE PRIMARY PRODUCTION OF STEEL IN

ELECTRIC FURNACES.

Corrective Action Summary:

Event date: 06/24/1993

Event: CA Prioritization, Facility or area was assigned a low corrective

action priority.

Event date: 12/19/1994
Event: RFA Initiation

Event date: 03/24/1995
Event: RFA Completed

Event date: 03/24/1995

Event: RFA Determination Of Need For An RFI, RFI is Necessary;

Event date: 05/22/1995 Event: CA700

Event date: 09/22/1995 Event: RFI Imposition

Facility Has Received Notices of Violations:

Regulation violated: SR - PERMIT II.D.2

Area of violation: TSD - Tank System Standards

Date violation determined: 10/16/1996
Date achieved compliance: 06/30/1997

Distance

Elevation Site Database(s) EPA ID Number

TRI CHEM CORPORATION (Continued)

1015733336

EDR ID Number

Violation lead agency: State Not reported Enforcement action: Enforcement action date: Not reported Not reported Enf. disposition status: Enf. disp. status date: Not reported Enforcement lead agency: Not reported Proposed penalty amount: Not reported Final penalty amount: Not reported Paid penalty amount: Not reported

Regulation violated: SR - PERMIT I.F.2

Area of violation: TSD - General Facility Standards

Date violation determined: 10/16/1996 Date achieved compliance: 11/16/1996 Violation lead agency: State Enforcement action: Not reported Enforcement action date: Not reported Enf. disposition status: Not reported Enf. disp. status date: Not reported Enforcement lead agency: Not reported Not reported Proposed penalty amount: Final penalty amount: Not reported Paid penalty amount: Not reported

Regulation violated: SR - PERMIT II.D.1

Area of violation: TSD - Tank System Standards

Date violation determined: 10/16/1996 Date achieved compliance: 06/30/1997 Violation lead agency: State Enforcement action: Not reported Enforcement action date: Not reported Enf. disposition status: Not reported Enf. disp. status date: Not reported Enforcement lead agency: Not reported Proposed penalty amount: Not reported Final penalty amount: Not reported Paid penalty amount: Not reported

Regulation violated: SR - PERMIT I.F.2

Area of violation: TSD - Manifest/Records/Reporting Date violation determined: 10/16/1996

Date achieved compliance: 11/16/1996 Violation lead agency: State Enforcement action: Not reported Not reported Enforcement action date: Enf. disposition status: Not reported Enf. disp. status date: Not reported Enforcement lead agency: Not reported Proposed penalty amount: Not reported Final penalty amount: Not reported Paid penalty amount: Not reported

Regulation violated: SR - 391-3-11-.11(4)(b)
Area of violation: TSD - Financial Requirements

Date violation determined: 07/26/1995
Date achieved compliance: 08/21/1995
Violation lead agency: State

Distance

Elevation Site Database(s) EPA ID Number

TRI CHEM CORPORATION (Continued)

1015733336

EDR ID Number

Enforcement action: WRITTEN INFORMAL

Enforcement action date: 07/26/1995
Enf. disposition status: Not reported
Enf. disp. status date: Not reported
Enforcement lead agency: State
Proposed penalty amount: Not reported
Final penalty amount: Not reported
Paid penalty amount: Not reported

Regulation violated: SR - 264.147(a)

Area of violation: TSD - Financial Requirements

Date violation determined: 07/26/1995
Date achieved compliance: 09/18/1995
Violation lead agency: State

Enforcement action: WRITTEN INFORMAL

Enforcement action date: 07/26/1995
Enf. disposition status: Not reported
Enf. disp. status date: Not reported
Enforcement lead agency: State
Proposed penalty amount: Not reported

Proposed penalty amount: Not reported Not reported Not reported Not reported Not reported Not reported Not reported

Regulation violated: SR - 264.1

Area of violation: TSD - General Facility Standards

Date violation determined: 05/10/1995
Date achieved compliance: 06/07/1995
Violation lead agency: State

Enforcement action: INITIAL 3008(A) COMPLIANCE

Enforcement action date: 05/10/1995
Enf. disposition status: Not reported
Enf. disp. status date: Not reported
Enforcement lead agency: State
Proposed penalty amount: Not reported
Final penalty amount: Not reported
Paid penalty amount: Not reported

Regulation violated: SR - 264.1

Area of violation: TSD - General Facility Standards

Date violation determined: 05/10/1995
Date achieved compliance: 06/07/1995
Violation lead agency: State

Enforcement action: FINAL 3008(A) COMPLIANCE ORDER

Enforcement action date: 06/07/1995
Enf. disposition status: Not reported
Enf. disp. status date: Not reported
Enforcement lead agency: State

Proposed penalty amount: Not reported Final penalty amount: Not reported Paid penalty amount: Not reported

Regulation violated: SR - 264.71(a)

Area of violation: TSD - Manifest/Records/Reporting

Date violation determined: 03/17/1995
Date achieved compliance: 04/07/1995
Violation lead agency: State

Enforcement action: WRITTEN INFORMAL

Distance

Elevation Site Database(s) EPA ID Number

TRI CHEM CORPORATION (Continued)

Paid penalty amount:

1015733336

EDR ID Number

Enforcement action date: 03/22/1995
Enf. disposition status: Not reported
Enf. disp. status date: Not reported
Enforcement lead agency: State
Proposed penalty amount: Not reported
Final penalty amount: Not reported

Regulation violated: SR - 262.11

Area of violation: Generators - General

Not reported

Date violation determined: 03/17/1995
Date achieved compliance: 04/07/1995
Violation lead agency: State

Enforcement action: WRITTEN INFORMAL

Enforcement action date: 03/22/1995
Enf. disposition status: Not reported
Enf. disp. status date: Not reported
Enforcement lead agency: State
Proposed penalty amount: Not reported
Paid penalty amount: Not reported
Not reported

Regulation violated: SR - .08 (262.34(a)(3))

Area of violation: TSD - Tank System Standards

Date violation determined: 03/21/1994
Date achieved compliance: 04/08/1994
Violation lead agency: State

Enforcement action: WRITTEN INFORMAL

Enforcement action date: 03/22/1995
Enf. disposition status: Not reported
Enf. disp. status date: Not reported
Enforcement lead agency: State
Proposed penalty amount: Not reported

Proposed penalty amount: Not reported Final penalty amount: Not reported Not reported Not reported Not reported

Regulation violated: Not reported

Area of violation: TSD - Manifest/Records/Reporting

Date violation determined: 04/02/1991
Date achieved compliance: 04/30/1991
Violation lead agency: State

Enforcement action: WRITTEN INFORMAL

Enforcement action date: 04/29/1991
Enf. disposition status: Not reported
Enf. disp. status date: Not reported
Enforcement lead agency: State

Proposed penalty amount: Not reported Final penalty amount: Not reported Paid penalty amount: Not reported

Regulation violated: Not reported
Area of violation: TSD - General
Date violation determined: 06/29/1990
Date achieved compliance: 10/25/1990
Violation lead agency: State

Enforcement action: WRITTEN INFORMAL

Enforcement action date: 07/20/1990

Distance

EDR ID Number Elevation Site Database(s) **EPA ID Number**

TRI CHEM CORPORATION (Continued)

1015733336

Enf. disposition status: Not reported Enf. disp. status date: Not reported State Enforcement lead agency: Proposed penalty amount: Not reported Final penalty amount: Not reported Paid penalty amount: Not reported

Regulation violated: Not reported TSD - General Area of violation: Date violation determined: 03/29/1989 Date achieved compliance: 05/06/1989 Violation lead agency: State

WRITTEN INFORMAL Enforcement action:

Enforcement action date: 04/17/1989 Enf. disposition status: Not reported Enf. disp. status date: Not reported Enforcement lead agency: State Proposed penalty amount: Not reported Final penalty amount: Not reported

Paid penalty amount: Not reported Regulation violated: Not reported TSD - General Area of violation:

Date achieved compliance: 06/15/1988 Violation lead agency: State

Date violation determined:

Enforcement action: WRITTEN INFORMAL

03/15/1988

Enforcement action date: 04/11/1988 Enf. disposition status: Not reported Enf. disp. status date: Not reported Enforcement lead agency: State Proposed penalty amount: Not reported Final penalty amount: Not reported Paid penalty amount: Not reported

Regulation violated: Not reported TSD - General Area of violation: Date violation determined: 05/03/1984 Date achieved compliance: 06/18/1985 Violation lead agency: State

WRITTEN INFORMAL Enforcement action:

05/03/1984 Enforcement action date: Enf. disposition status: Not reported Enf. disp. status date: Not reported Enforcement lead agency: State

Proposed penalty amount: Not reported Final penalty amount: Not reported Paid penalty amount: Not reported

Regulation violated: Not reported Area of violation: TSD - General Date violation determined: 05/03/1984 Date achieved compliance: 06/18/1985 Violation lead agency: State

Enforcement action: WRITTEN INFORMAL

10/24/1984 Enforcement action date: Enf. disposition status: Not reported

Distance

Elevation Site Database(s) EPA ID Number

TRI CHEM CORPORATION (Continued)

1015733336

EDR ID Number

Enf. disp. status date: Not reported Enforcement lead agency: State
Proposed penalty amount: Not reported Final penalty amount: Not reported Paid penalty amount: Not reported

Regulation violated: Not reported

Area of violation: TSD - Closure/Post-Closure

Date violation determined: 04/13/1983
Date achieved compliance: 06/18/1985
Violation lead agency: State

Enforcement action: WRITTEN INFORMAL

Enforcement action date:

Enf. disposition status:

Enf. disp. status date:

Enforcement lead agency:

Proposed penalty amount:

Final penalty amount:

Paid penalty amount:

Not reported

Not reported

Not reported

Not reported

Not reported

Regulation violated: Not reported

Area of violation: TSD - Financial Requirements

Date violation determined: 04/13/1983
Date achieved compliance: 12/13/1984
Violation lead agency: State

Enforcement action: WRITTEN INFORMAL

Enforcement action date: 11/02/1984
Enf. disposition status: Not reported
Enf. disp. status date: Not reported
Enforcement lead agency: State
Proposed penalty amount: Not reported
Paid penalty amount: Not reported
Not reported

Regulation violated: Not reported

Area of violation: TSD - Financial Requirements

Date violation determined: 04/13/1983
Date achieved compliance: 12/13/1984
Violation lead agency: State

Enforcement action: WRITTEN INFORMAL

Enforcement action date: 07/23/1984
Enf. disposition status: Not reported
Enf. disp. status date: Not reported
Enforcement lead agency: State
Proposed penalty amount: Not reported
Final penalty amount: Not reported

Proposed penalty amount: Not reported Final penalty amount: Not reported Not reported Not reported

Regulation violated: Not reported

Area of violation: TSD - Financial Requirements

Date violation determined: 04/13/1983
Date achieved compliance: 12/13/1984
Violation lead agency: State

Enforcement action: WRITTEN INFORMAL

Enforcement action date: 06/02/1983
Enf. disposition status: Not reported
Enf. disp. status date: Not reported

Direction Distance

Elevation Site Database(s) EPA ID Number

TRI CHEM CORPORATION (Continued)

1015733336

EDR ID Number

Enforcement lead agency: State
Proposed penalty amount: Not reported
Final penalty amount: Not reported
Paid penalty amount: Not reported

Regulation violated:
Area of violation:

Date violation determined:
Date achieved compliance:
Violation lead agency:

Not reported
TSD - General
04/13/1983
07/16/1985
State

Enforcement action: WRITTEN INFORMAL

Enforcement action date: 11/02/1984
Enf. disposition status: Not reported
Enf. disp. status date: Not reported
Enforcement lead agency: State
Proposed penalty amount: Not reported
Final penalty amount: Not reported
Paid penalty amount: Not reported

Regulation violated: Not reported
Area of violation: TSD - General
Date violation determined: 04/13/1983
Date achieved compliance: 07/16/1985
Violation lead agency: State

Enforcement action: WRITTEN INFORMAL

Enforcement action date: 05/04/1983
Enf. disposition status: Not reported
Enf. disp. status date: Not reported
Enforcement lead agency: State
Proposed penalty amount: Not reported
Final penalty amount: Not reported
Paid penalty amount: Not reported

Evaluation Action Summary:

Evaluation date: 08/09/1999

Evaluation: COMPLIANCE EVALUATION INSPECTION ON-SITE

Area of violation:

Date achieved compliance:

Evaluation lead agency:

Not reported

Not reported

EPA

Evaluation date: 03/12/1998

Evaluation: NON-FINANCIAL RECORD REVIEW

Area of violation:

Date achieved compliance:

Evaluation lead agency:

Not reported

Not reported

State

Evaluation date: 08/20/1997

Evaluation: FOCUSED COMPLIANCE INSPECTION

Area of violation:

Date achieved compliance:

Evaluation lead agency:

Not reported

Not reported

State

Evaluation date: 08/20/1997

Evaluation: COMPLIANCE EVALUATION INSPECTION ON-SITE

Area of violation:

Date achieved compliance:

Evaluation lead agency:

Not reported

Not reported

State

Direction Distance

Elevation Site Database(s) EPA ID Number

TRI CHEM CORPORATION (Continued)

1015733336

EDR ID Number

Evaluation date: 07/11/1996

Evaluation: FINANCIAL RECORD REVIEW

Area of violation:

Date achieved compliance:

Evaluation lead agency:

Not reported

Not reported

State

Evaluation date: 04/01/1996

Evaluation: NON-FINANCIAL RECORD REVIEW

Area of violation:
Date achieved compliance:
Evaluation lead agency:

Not reported
Not reported
State

Evaluation date: 03/27/1996

Evaluation: COMPLIANCE EVALUATION INSPECTION ON-SITE

Area of violation: TSD - Manifest/Records/Reporting

Date achieved compliance: 11/16/1996 Evaluation lead agency: State

Evaluation date: 03/27/1996

Evaluation: COMPLIANCE EVALUATION INSPECTION ON-SITE

Area of violation: TSD - General Facility Standards

Date achieved compliance: 11/16/1996 Evaluation lead agency: State

Evaluation date: 03/27/1996

Evaluation: COMPLIANCE EVALUATION INSPECTION ON-SITE

Area of violation: TSD - Tank System Standards

Date achieved compliance: 06/30/1997 Evaluation lead agency: State

Evaluation date: 07/26/1995

Evaluation: FINANCIAL RECORD REVIEW Area of violation: TSD - Financial Requirements

Date achieved compliance: 08/21/1995 Evaluation lead agency: State

Evaluation date: 07/26/1995

Evaluation: FINANCIAL RECORD REVIEW Area of violation: TSD - Financial Requirements

Date achieved compliance: 09/18/1995 Evaluation lead agency: State

Evaluation date: 06/29/1995

Evaluation: FINANCIAL RECORD REVIEW

Area of violation:
Date achieved compliance:
Evaluation lead agency:

Not reported
State

Evaluation date: 06/07/1995

Evaluation: NOT A SIGNIFICANT NON-COMPLIER

Area of violation:

Date achieved compliance:

Evaluation lead agency:

Not reported

Not reported

State

Evaluation date: 05/10/1995

Evaluation: NON-FINANCIAL RECORD REVIEW Area of violation: TSD - General Facility Standards

Direction Distance

Elevation Site Database(s) EPA ID Number

TRI CHEM CORPORATION (Continued)

1015733336

EDR ID Number

Date achieved compliance: 06/07/1995 Evaluation lead agency: State

Evaluation date: 05/10/1995

Evaluation: SIGNIFICANT NON-COMPLIER

Area of violation:
Date achieved compliance:
Evaluation lead agency:
Not reported
Not reported
State

Evaluation date: 03/13/1995

Evaluation: COMPLIANCE EVALUATION INSPECTION ON-SITE

Area of violation: TSD - Manifest/Records/Reporting

Date achieved compliance: 04/07/1995 Evaluation lead agency: State

Evaluation date: 03/13/1995

Evaluation: COMPLIANCE EVALUATION INSPECTION ON-SITE

Area of violation: Generators - General

Date achieved compliance: 04/07/1995 Evaluation lead agency: State

Evaluation date: 03/17/1994

Evaluation: COMPLIANCE EVALUATION INSPECTION ON-SITE

Area of violation: TSD - Tank System Standards

Date achieved compliance: 04/08/1994 Evaluation lead agency: State

Evaluation date: 03/17/1993

Evaluation: COMPLIANCE EVALUATION INSPECTION ON-SITE

Area of violation:

Date achieved compliance:

Evaluation lead agency:

Not reported

Not reported

State

Evaluation date: 08/30/1992

Evaluation: NON-FINANCIAL RECORD REVIEW

Area of violation:

Date achieved compliance:

Evaluation lead agency:

Not reported

Not reported

State

Evaluation date: 06/28/1992

Evaluation: NON-FINANCIAL RECORD REVIEW

Area of violation:
Date achieved compliance:
Evaluation lead agency:
Not reported
State

Evaluation date: 01/17/1992

Evaluation: COMPLIANCE EVALUATION INSPECTION ON-SITE

Area of violation:

Date achieved compliance:

Evaluation lead agency:

Not reported

Not reported

State

Evaluation date: 04/02/1991

Evaluation: COMPLIANCE EVALUATION INSPECTION ON-SITE

Area of violation: TSD - Manifest/Records/Reporting

Date achieved compliance: 04/30/1991 Evaluation lead agency: State

Direction Distance

Elevation Site Database(s) EPA ID Number

TRI CHEM CORPORATION (Continued)

1015733336

EDR ID Number

Evaluation date: 06/29/1990

Evaluation: COMPLIANCE EVALUATION INSPECTION ON-SITE

Area of violation: TSD - General Date achieved compliance: 10/25/1990 Evaluation lead agency: State

Evaluation date: 03/29/1989

Evaluation: COMPLIANCE EVALUATION INSPECTION ON-SITE

Area of violation: TSD - General Date achieved compliance: 05/06/1989 Evaluation lead agency: State

Evaluation date: 03/15/1988

Evaluation: COMPLIANCE EVALUATION INSPECTION ON-SITE

Area of violation: TSD - General Date achieved compliance: 06/15/1988 Evaluation lead agency: State

Evaluation date: 12/11/1986

Evaluation: COMPLIANCE EVALUATION INSPECTION ON-SITE

Area of violation:

Date achieved compliance:

Evaluation lead agency:

Not reported

Not reported

State

Evaluation date: 10/17/1986

Evaluation: FINANCIAL RECORD REVIEW

Area of violation:
Date achieved compliance:
Evaluation lead agency:
Not reported
State

Evaluation date: 03/28/1986

Evaluation: COMPLIANCE EVALUATION INSPECTION ON-SITE

Area of violation:
Date achieved compliance:
Evaluation lead agency:
Not reported
State

Evaluation date: 07/16/1985

Evaluation: NON-FINANCIAL RECORD REVIEW

Area of violation:

Date achieved compliance:

Evaluation lead agency:

Not reported

Not reported

State

Evaluation date: 07/01/1985

Evaluation: COMPLIANCE EVALUATION INSPECTION ON-SITE

Area of violation:

Date achieved compliance:

Evaluation lead agency:

Not reported

Not reported

State

Evaluation date: 06/18/1985

Evaluation: NON-FINANCIAL RECORD REVIEW

Area of violation: Not reported Date achieved compliance: Not reported Evaluation lead agency: State

Evaluation date: 12/13/1984

Evaluation: FINANCIAL RECORD REVIEW

Area of violation: Not reported

Direction Distance

Elevation Site Database(s) EPA ID Number

TRI CHEM CORPORATION (Continued)

1015733336

EDR ID Number

Date achieved compliance: Not reported Evaluation lead agency: State

Evaluation date: 11/02/1984

Evaluation: FINANCIAL RECORD REVIEW

Area of violation:
Date achieved compliance:
Evaluation lead agency:
Not reported
State

Evaluation date: 10/24/1984

Evaluation: NON-FINANCIAL RECORD REVIEW

Area of violation:

Date achieved compliance:

Evaluation lead agency:

Not reported
Not reported
State

Evaluation date: 07/23/1984

Evaluation: FINANCIAL RECORD REVIEW

Area of violation:
Date achieved compliance:
Evaluation lead agency:
Not reported
State

Evaluation date: 06/14/1984

Evaluation: COMPLIANCE EVALUATION INSPECTION ON-SITE

Area of violation:
Date achieved compliance:
Evaluation lead agency:
Not reported
State

Evaluation date: 05/03/1984

Evaluation: NON-FINANCIAL RECORD REVIEW

Area of violation: TSD - General Date achieved compliance: 06/18/1985 Evaluation lead agency: State

Evaluation date: 06/02/1983

Evaluation: FINANCIAL RECORD REVIEW

Area of violation:

Date achieved compliance:

Evaluation lead agency:

Not reported

Not reported

State

Evaluation date: 04/13/1983

Evaluation: COMPLIANCE EVALUATION INSPECTION ON-SITE

Area of violation: TSD - General Date achieved compliance: 07/16/1985 Evaluation lead agency: State

Evaluation date: 04/13/1983

Evaluation: COMPLIANCE EVALUATION INSPECTION ON-SITE

Area of violation: TSD - Financial Requirements

Date achieved compliance: 12/13/1984 Evaluation lead agency: State

Evaluation date: 04/13/1983

Evaluation: COMPLIANCE EVALUATION INSPECTION ON-SITE

Area of violation: TSD - Closure/Post-Closure

Date achieved compliance: 06/18/1985 Evaluation lead agency: State

Direction Distance

Elevation Site Database(s) EPA ID Number

TRI CHEM CORPORATION (Continued)

1015733336

EDR ID Number

CERC-NFRAP:

Site ID: 0401588

Federal Facility: Not a Federal Facility NPL Status: Not on the NPL

Non NPL Status: NFRAP-Site does not qualify for the NPL based on existing information

CERCLIS-NFRAP Site Contact Details:

Contact Sequence ID: 4757407.00000
Person ID: 4000275.00000

Contact Sequence ID: 4781618.00000 Person ID: 13002428.00000

Contact Sequence ID: 4822508.00000
Person ID: 4272610.00000

CERCLIS-NFRAP Site Alias Name(s):

Alias Name: TRI CHEMICAL CORP

Alias Address: Not reported

FULTON, GA

CERCLIS-NFRAP Assessment History:

Action: DISCOVERY

Date Started: / /

Date Completed: 08/01/80
Priority Level: Not reported

Action: ARCHIVE SITE

Date Started: / /
Date Completed: 01/01/97
Priority Level: Not reported

Action: PRELIMINARY ASSESSMENT

Date Started: / /
Date Completed: 09/17/85

Priority Level: NFRAP-Site does not qualify for the NPL based on existing information

Action: SITE INSPECTION

Date Started: / /
Date Completed: 09/30/89

Priority Level: NFRAP-Site does not qualify for the NPL based on existing information

CORRACTS:

EPA ID: GAD082830803

EPA Region: 04

Area Name: ENTIRE FACILITY

Actual Date: 19941219

Action: CA010 - RFA Initiation

NAICS Code(s): Not reported Original schedule date: Not reported Schedule end date: Not reported

EPA ID: GAD082830803

MAP FINDINGS Map ID

Direction Distance

EDR ID Number Elevation Site Database(s) **EPA ID Number**

TRI CHEM CORPORATION (Continued)

EPA Region: 04

ENTIRE FACILITY Area Name:

Actual Date: 19950922

Action: CA100 - RFI Imposition

NAICS Code(s): Not reported Original schedule date: Not reported Not reported Schedule end date:

EPA ID: GAD082830803

EPA Region: 04

ENTIRE FACILITY Area Name:

19930624 Actual Date:

Action: CA075LO - CA Prioritization, Facility or area was assigned a low

corrective action priority

NAICS Code(s): Not reported Original schedule date: Not reported Schedule end date: Not reported

EPA ID: GAD082830803

EPA Region: 04

Area Name: **ENTIRE FACILITY**

Actual Date: 19950324

CA050 - RFA Completed Action:

NAICS Code(s): Not reported Original schedule date: Not reported Schedule end date: Not reported

EPA ID: GAD082830803

EPA Region: 04

ENTIRE FACILITY Area Name:

19950324 Actual Date:

Action: CA070YE - RFA Determination Of Need For An RFI, RFI is Necessary

NAICS Code(s): Not reported Original schedule date: Not reported Schedule end date: Not reported

3043 XIV FOURTEENTH STREET GA NON-HSI 93 **ENE 349 14TH STREET** TIER 2

1/2-1 ATLANTA, GA 30318

0.914 mi. 4828 ft.

NON HSI: Relative: Latitude: Lower

33.78694 84.397778 Longitude:

Actual: Ground Water Pathway Score: 7.32 912 ft. On-Site Pathway Score: 0.00

Report Date: 05/29/2012 Additional Info: Not reported Contamination: anthracene

GA TIER 2:

Reporting Year: 2012 Facility ID: 4015664 Facility Country: Not reported CROWN CASTLE Company Name: Date Submitted: Not reported

S109697070

N/A

1015733336

Direction Distance Elevation

nce EDR ID Number tition Site Database(s) EPA ID Number

3043 XIV FOURTEENTH STREET (Continued)

S109697070

Filing Type: Not reported Not reported SIC Code: NAICS Code: Not reported Dun&Bradstreet Code: Not reported Chemicals Same as Last Year: Not reported 01/02/2013 Data Tier 2 Signed: Dikes/Saveguard Measures: Not reported Facility Department: Not reported Facility Date Modified: 01/02/2013 State Fees Total: Not reported Mailing Address: Not reported Mailing City, St, Zip: Not reported Mailing Country: Not reported Latitude: 33.78619 Longitude: -84.39849 Lat/Long Location Desc: Not reported Not reported Lat/Long Method: Number Employees on Site: Not reported Site Coordinate Abbrvtns Sbmttd: Not reported Fire District: Not reported Notes: Not reported Validity: Not reported

Contact 1: **Network Operating Center** Contact Type 1: **Emergency Contact** Contact Email 1: Not reported Contact 1 Telephone1: 18007887011 Contact 1 Telephone2: Not reported Contact 1 Phone3: Not reported Contact Name 2: **CROWN CASTLE** Contact Type 2: Owner / Operator

Contact Email 2: REGULATORY.DEPARTMENT@CROWNCASTLE.COM

Contact 2 Telephone1: 800-788-7011 Contact 2 Telephone2: Not reported Contact Name 3: Not reported Contact Type 3: Not reported Not reported Contact Email 3: Not reported Contact 3 Telephone1: Contact 3 Telephone2: Not reported Contact 3 Telephone3: Not reported Contact Name 4: Not reported Contact Type 4: Not reported Not reported Contact Email 4: Contact 4 Telephone1: Not reported Contact 4 Telephone2: Not reported Contact 3 Telephone3: Not reported Contact Name 5: Not reported Contact Type 5: Not reported Contact Email 5: Not reported Contact 5 Telephone1: Not reported Contact 5 Telephone2: Not reported Contact 5 Telephone3: Not reported

Inventory:

Facility Id: 4015664
Year: 2012
Chemical Inventory ID: Not reported
Acute Health Risks: True
Average Daily Amount: 737.0

Direction Distance Elevation

e EDR ID Number on Site Database(s) EPA ID Number

Not reported

3043 XIV FOURTEENTH STREET (Continued)

Average Daily Amount Code:

S109697070

CB Record ID: Not reported Chemical Same as Last Year: Not reported Chronic Health Risk: True CAS Number: 7664939 EHS Substance: Not reported Last Modified: Not reported Days on Site: Not reported Chemical Name: Sulfuric Acid Fire Hazard: True False Gas: Liquid: True Max Daily Amount: 737.0 Max Daily Amount Code: Not reported Max Amount in Largest Container: Not reported Mixture Form: False Sudden Release of Pressure Hazard: False Pure Form: True Reactive Hazard: True Solid: False

Facility Name: 813192 XIV ATL427 Contact Info: **Network Operating Center** Contact Type: **Emergency Contact** EMail: Not reported 18007887011 Phone1: Phone2: Not reported Phone3: Not reported Phone4: Not reported Phone5: Not reported Hazardous 1 least hazardous/4 most hazardous: 3 Flammable 1 least flammable/4 most flammable: 0 Reactive 1 least reactive/4 very reactive:

Any characteristic over/above H F and R category: Water reactive material, will release heat and pressure when in

contact with water

Inventory:

Facility Id: 4015664 Year: 2012 Chemical Inventory ID: Not reported Acute Health Risks: True Average Daily Amount: 737.0 Average Daily Amount Code: Not reported CB Record ID: Not reported Chemical Same as Last Year: Not reported Chronic Health Risk: True CAS Number: 7664939 EHS Substance: Not reported Last Modified: Not reported Days on Site: Not reported Chemical Name: Sulfuric Acid Fire Hazard: True Gas: False Liquid: True Max Daily Amount: 737.0 Max Daily Amount Code: Not reported Max Amount in Largest Container: Not reported Mixture Form: False Sudden Release of Pressure Hazard: False

MAP FINDINGS Map ID

Direction Distance

EDR ID Number Elevation Site Database(s) **EPA ID Number**

3043 XIV FOURTEENTH STREET (Continued)

S109697070

Pure Form: True Reactive Hazard: True False Solid:

Facility Name: 813192 XIV ATL427 Contact Info: **Network Operating Center** Contact Type: **Emergency Contact** EMail: Not reported 18007887011 Phone1: Phone2: Not reported Phone3: Not reported Phone4: Not reported Not reported Phone5: Hazardous 1 least hazardous/4 most hazardous: 3 Flammable 1 least flammable/4 most flammable: 0 Reactive 1 least reactive/4 very reactive:

Any characteristic over/above HF and R category: Water reactive material, will release heat and pressure when in

contact with water

Inventory:

Solid:

Facility Id: 4015664 Year: 2012 Chemical Inventory ID: Not reported Acute Health Risks: True Average Daily Amount: 737.0 Average Daily Amount Code: Not reported CB Record ID: Not reported Chemical Same as Last Year: Not reported Chronic Health Risk: True CAS Number: 7664939 EHS Substance: Not reported Last Modified: Not reported Not reported Days on Site: Chemical Name: Sulfuric Acid Fire Hazard: True Gas: False Liquid: True Max Daily Amount: 737.0 Max Daily Amount Code: Not reported Max Amount in Largest Container: Not reported Mixture Form: False Sudden Release of Pressure Hazard: False Pure Form: True Reactive Hazard: True

Facility Name: 813192 XIV ATL427 Contact Info: **Network Operating Center**

False

Contact Type: **Emergency Contact** EMail: Not reported 18007887011 Phone1: Phone2: Not reported Phone3: Not reported Phone4: Not reported Phone5: Not reported

Hazardous 1 least hazardous/4 most hazardous: 3 0 Flammable 1 least flammable/4 most flammable: Reactive 1 least reactive/4 very reactive:

Any characteristic over/above HF and R category: Water reactive material, will release heat and pressure when in

contact with water

Direction Distance Elevation

n Site Database(s) EPA ID Number

3043 XIV FOURTEENTH STREET (Continued)

S109697070

EDR ID Number

Inventory:

4015664 Facility Id: Year: 2012 Chemical Inventory ID: Not reported Acute Health Risks: True Average Daily Amount: 737.0 Average Daily Amount Code: Not reported CB Record ID: Not reported Chemical Same as Last Year: Not reported Chronic Health Risk: True CAS Number: 7664939 EHS Substance: Not reported Not reported Last Modified: Days on Site: Not reported Chemical Name: Sulfuric Acid Fire Hazard: True Gas: False Liquid: True Max Daily Amount: 737.0 Max Daily Amount Code: Not reported Max Amount in Largest Container: Not reported Mixture Form: False Sudden Release of Pressure Hazard: False Pure Form: True Reactive Hazard: True

Facility Name: 813192 XIV ATL427
Contact Info: Network Operating Center
Contact Type: Emergency Contact

False

EMail: Not reported
Phone1: 18007887011
Phone2: Not reported
Phone3: Not reported
Phone4: Not reported
Phone5: Not reported
Hazardous 1 least hazardous/4 most hazardous:

Hazardous 1 least hazardous/4 most hazardous: 3
Flammable 1 least flammable/4 most flammable: 0
Reactive 1 least reactive/4 very reactive: 2

Any characteristic over/above H F and R category: Water reactive material, will release heat and pressure when in

contact with water

Inventory:

Solid:

Facility Id: 4015664
Year: 2012
Chemical Inventory ID: Not reported
Acute Health Risks: True
Average Daily Amount: 737.0
Average Daily Amount Code: Not reported

CB Record ID: Not reported Chemical Same as Last Year: Not reported Chronic Health Risk: True CAS Number: 7664939 Not reported **EHS Substance:** Last Modified: Not reported Days on Site: Not reported Chemical Name: Sulfuric Acid Fire Hazard: True

Direction Distance

EDR ID Number Elevation Site Database(s) **EPA ID Number**

3043 XIV FOURTEENTH STREET (Continued)

S109697070

Gas: False Liquid: True Max Daily Amount: 737.0 Max Daily Amount Code: Not reported Max Amount in Largest Container: Not reported Mixture Form: False Sudden Release of Pressure Hazard: False Pure Form: True Reactive Hazard: True Solid: False

813192 XIV ATL427 Facility Name: Contact Info: **Network Operating Center** Contact Type: **Emergency Contact**

EMail: Not reported 18007887011 Phone1: Phone2: Not reported Phone3: Not reported Phone4: Not reported Phone5: Not reported

3 Hazardous 1 least hazardous/4 most hazardous: 0 Flammable 1 least flammable/4 most flammable: Reactive 1 least reactive/4 very reactive: 2

Any characteristic over/above HF and R category: Water reactive material, will release heat and pressure when in

contact with water

Inventory:

Pure Form:

Reactive Hazard:

Facility Id: 4015664 Year: 2012 Chemical Inventory ID: Not reported Acute Health Risks: True Average Daily Amount: 737.0 Average Daily Amount Code: Not reported CB Record ID: Not reported Chemical Same as Last Year: Not reported Chronic Health Risk: True CAS Number: 7664939 EHS Substance: Not reported Last Modified: Not reported Days on Site: Not reported Chemical Name: Sulfuric Acid Fire Hazard: True False Gas: Liquid: True Max Daily Amount: 737.0 Max Daily Amount Code: Not reported Max Amount in Largest Container: Not reported Mixture Form: False Sudden Release of Pressure Hazard: False

Solid: False Facility Name: 813192 XIV ATL427 Contact Info: **Network Operating Center** Contact Type: **Emergency Contact**

True

True

EMail: Not reported 18007887011 Phone1: Phone2: Not reported Phone3: Not reported

Direction Distance

EDR ID Number Elevation Site Database(s) **EPA ID Number**

3043 XIV FOURTEENTH STREET (Continued)

S109697070

Phone4: Not reported Phone5: Not reported Hazardous 1 least hazardous/4 most hazardous: 3 Flammable 1 least flammable/4 most flammable: 0 Reactive 1 least reactive/4 very reactive: 2

Any characteristic over/above HF and R category: Water reactive material, will release heat and pressure when in

contact with water

Inventory:

Reactive Hazard:

Solid:

Facility Id: 4015664 Year: 2012 Not reported Chemical Inventory ID: Acute Health Risks: True 737.0 Average Daily Amount: Average Daily Amount Code: Not reported CB Record ID: Not reported Chemical Same as Last Year: Not reported Chronic Health Risk: True CAS Number: 7664939 EHS Substance: Not reported Last Modified: Not reported Not reported Days on Site: Chemical Name: Sulfuric Acid Fire Hazard: True Gas: False Liquid: True Max Daily Amount: 737.0 Max Daily Amount Code: Not reported Max Amount in Largest Container: Not reported Mixture Form: False Sudden Release of Pressure Hazard: False Pure Form: True

813192 XIV ATL427 Facility Name: Contact Info: **Network Operating Center** Contact Type: **Emergency Contact** EMail: Not reported Phone1: 18007887011 Phone2: Not reported Not reported Phone3: Phone4: Not reported Phone5: Not reported Hazardous 1 least hazardous/4 most hazardous: 0 Flammable 1 least flammable/4 most flammable: Reactive 1 least reactive/4 very reactive: 2

True

False

Any characteristic over/above HF and R category: Water reactive material, will release heat and pressure when in

contact with water

Reporting Year: 2011 Facility ID: 2899331 Facility Country: Not reported Company Name: Not reported Date Submitted: Not reported Not reported Filing Type: SIC Code: Not reported NAICS Code: Not reported Dun&Bradstreet Code: Not reported

Distance Elevation Site EDR ID Number

Database(s) EPA ID Number

3043 XIV FOURTEENTH STREET (Continued)

S109697070

Chemicals Same as Last Year: Not reported 01/25/2012 Data Tier 2 Signed: Dikes/Saveguard Measures: Not reported Facility Department: Not reported Facility Date Modified: 01/25/2012 State Fees Total: Not reported Mailing Address: Not reported Mailing City,St,Zip: Not reported Mailing Country: Not reported Latitude: 33.78619 -84.39849 Longitude: Lat/Long Location Desc: Not reported Lat/Long Method: Not reported Number Employees on Site: Not reported Site Coordinate Abbrvtns Sbmttd: Not reported Fire District: Not reported Not reported Notes: Validity: Not reported Contact 1: Not reported Contact Type 1: Not reported Contact Email 1: Not reported Contact 1 Telephone1: Not reported Contact 1 Telephone2: Not reported Contact 1 Phone3: Not reported Contact Name 2: Not reported Contact Type 2: Not reported Contact Email 2: Not reported Contact 2 Telephone1: Not reported Contact 2 Telephone2: Not reported Not reported Contact Name 3: Contact Type 3: Not reported Contact Email 3: Not reported Contact 3 Telephone1: Not reported Contact 3 Telephone2: Not reported Contact 3 Telephone3: Not reported Not reported Contact Name 4: Not reported Contact Type 4: Contact Email 4: Not reported Contact 4 Telephone1: Not reported Contact 4 Telephone2: Not reported Contact 3 Telephone3: Not reported Not reported Contact Name 5: Contact Type 5: Not reported Contact Email 5: Not reported Not reported Contact 5 Telephone1: Contact 5 Telephone2: Not reported Contact 5 Telephone3: Not reported

Inventory:

Facility Id: 2899331 Year: 2011 Chemical Inventory ID: Not reported Acute Health Risks: True 764.0 Average Daily Amount: Average Daily Amount Code: Not reported CB Record ID: Not reported Chemical Same as Last Year: Not reported Chronic Health Risk: True

Direction
Distance
Elevation

vation Site Database(s) EPA ID Number

3043 XIV FOURTEENTH STREET (Continued)

S109697070

EDR ID Number

CAS Number: 7664939
EHS Substance: Not reported
Last Modified: Not reported
Days on Site: Not reported
Chemical Name: SULFURIC ACID

Fire Hazard: False Gas: False Liquid: True Max Daily Amount: 764.0 Max Daily Amount Code: Not reported Max Amount in Largest Container: Not reported Mixture Form: False Sudden Release of Pressure Hazard: False Pure Form: True Reactive Hazard: True Solid: False Facility Name: Not reported Not reported Contact Info: Contact Type: Not reported Not reported EMail: Phone1: Not reported Phone2: Not reported Phone3: Not reported Phone4: Not reported Phone5: Not reported

Hazardous 1 least hazardous/4 most hazardous:

Flammable 1 least flammable/4 most flammable:

Reactive 1 least reactive/4 very reactive:

Any characteristic over/above H F and R category:

Not reported

Not reported

Not reported

Inventory:

Facility Id: 2899331
Year: 2011
Chemical Inventory ID: Not reported
Acute Health Risks: True
Average Daily Amount: 764.0
Average Daily Amount Code: Not reported

CB Record ID: Not reported Chemical Same as Last Year: Not reported Chronic Health Risk: True CAS Number: 7664939 EHS Substance: Not reported Last Modified: Not reported Days on Site: Not reported SULFURIC ACID Chemical Name:

Fire Hazard: False Gas: False Liquid: True Max Daily Amount: 764.0 Max Daily Amount Code: Not reported Max Amount in Largest Container: Not reported Mixture Form: False Sudden Release of Pressure Hazard: False Pure Form: True Reactive Hazard: True Solid: False Facility Name: Not reported Contact Info: Not reported

Direction Distance Elevation

vation Site Database(s) EPA ID Number

3043 XIV FOURTEENTH STREET (Continued)

S109697070

EDR ID Number

Contact Type: Not reported EMail: Not reported Phone1: Not reported Phone2: Not reported Phone3: Not reported Phone4: Not reported Phone5: Not reported Phone5: Not reported

Hazardous 1 least hazardous/4 most hazardous:

Flammable 1 least flammable/4 most flammable:

Reactive 1 least reactive/4 very reactive:

Any characteristic over/above H F and R category:

Not reported

Not reported

Not reported

False

Inventory:

Fire Hazard:

2899331 Facility Id: Year: 2011 Chemical Inventory ID: Not reported Acute Health Risks: True 764.0 Average Daily Amount: Average Daily Amount Code: Not reported CB Record ID: Not reported Not reported Chemical Same as Last Year: Chronic Health Risk: True CAS Number: 7664939 EHS Substance: Not reported Last Modified: Not reported Days on Site: Not reported Chemical Name: SULFURIC ACID

Gas: False Liquid: True Max Daily Amount: 764.0 Max Daily Amount Code: Not reported Max Amount in Largest Container: Not reported Mixture Form: False Sudden Release of Pressure Hazard: False Pure Form: True Reactive Hazard: True Solid: False Facility Name: Not reported Contact Info: Not reported Not reported Contact Type: Not reported EMail: Phone1: Not reported Phone2: Not reported Phone3: Not reported Phone4: Not reported Phone5: Not reported

Hazardous 1 least hazardous/4 most hazardous:

Flammable 1 least flammable/4 most flammable:

Reactive 1 least reactive/4 very reactive:

Any characteristic over/above H F and R category:

Not reported

Not reported

Not reported

Inventory:

Facility Id: 2899331
Year: 2011
Chemical Inventory ID: Not reported
Acute Health Risks: True
Average Daily Amount: 764.0

Direction Distance Elevation

Site Database(s) **EPA ID Number**

3043 XIV FOURTEENTH STREET (Continued)

S109697070

EDR ID Number

Average Daily Amount Code: Not reported CB Record ID: Not reported Chemical Same as Last Year: Not reported Chronic Health Risk: True CAS Number: 7664939 Not reported EHS Substance: Last Modified: Not reported Days on Site: Not reported Chemical Name: SULFURIC ACID Fire Hazard: False

False Gas: Liquid: True Max Daily Amount: 764.0 Max Daily Amount Code: Not reported Max Amount in Largest Container: Not reported Mixture Form: False Sudden Release of Pressure Hazard: False Pure Form: True Reactive Hazard: True Solid: False Facility Name: Not reported Contact Info: Not reported Contact Type: Not reported EMail: Not reported Phone1: Not reported Phone2: Not reported Phone3: Not reported Phone4: Not reported Phone5: Not reported

Hazardous 1 least hazardous/4 most hazardous: Not reported Flammable 1 least flammable/4 most flammable: Not reported Reactive 1 least reactive/4 very reactive: Not reported Any characteristic over/above HF and R category: Not reported

Inventory:

Chemical Name:

Facility Id: 2899331 Year: 2011 Chemical Inventory ID: Not reported Acute Health Risks: True 764.0 Average Daily Amount: Average Daily Amount Code: Not reported CB Record ID: Not reported Chemical Same as Last Year: Not reported Chronic Health Risk: True CAS Number: 7664939 EHS Substance: Not reported Last Modified: Not reported Days on Site: Not reported SULFURIC ACID

Fire Hazard: False Gas: False Liquid: True Max Daily Amount: 764.0 Max Daily Amount Code: Not reported Max Amount in Largest Container: Not reported Mixture Form: False Sudden Release of Pressure Hazard: False Pure Form: True

Direction Distance Elevation

nce EDR ID Number ation Site Database(s) EPA ID Number

3043 XIV FOURTEENTH STREET (Continued)

S109697070

Reactive Hazard: True Solid: False Facility Name: Not reported Contact Info: Not reported Contact Type: Not reported Not reported EMail: Phone1: Not reported Phone2: Not reported Phone3: Not reported Phone4: Not reported Phone5: Not reported

Hazardous 1 least hazardous/4 most hazardous:

Flammable 1 least flammable/4 most flammable:

Reactive 1 least reactive/4 very reactive:

Any characteristic over/above H F and R category:

Not reported

Not reported

Not reported

False

Inventory:

Fire Hazard:

Facility Id: 2899331 Year: 2011 Chemical Inventory ID: Not reported Acute Health Risks: True Average Daily Amount: 764.0 Average Daily Amount Code: Not reported CB Record ID: Not reported Chemical Same as Last Year: Not reported Chronic Health Risk: True CAS Number: 7664939 Not reported EHS Substance: Last Modified: Not reported Days on Site: Not reported SULFURIC ACID Chemical Name:

Gas: False Liquid: True Max Daily Amount: 764.0 Max Daily Amount Code: Not reported Max Amount in Largest Container: Not reported Mixture Form: False Sudden Release of Pressure Hazard: False Pure Form: True Reactive Hazard: True Solid: False Facility Name: Not reported Contact Info: Not reported Contact Type: Not reported EMail: Not reported Phone1: Not reported Phone2: Not reported Not reported Phone3: Not reported Phone4: Phone5: Not reported

Hazardous 1 least hazardous/4 most hazardous:

Flammable 1 least flammable/4 most flammable:

Reactive 1 least reactive/4 very reactive:

Any characteristic over/above H F and R category:

Not reported

Not reported

Not reported

Inventory:

Facility Id: 2899331

Distance Elevation Site

Database(s)

3043 XIV FOURTEENTH STREET (Continued)

S109697070

EDR ID Number

EPA ID Number

Year: 2011 Not reported Chemical Inventory ID: Acute Health Risks: True Average Daily Amount: 764.0 Average Daily Amount Code: Not reported CB Record ID: Not reported Chemical Same as Last Year: Not reported Chronic Health Risk: True CAS Number: 7664939 EHS Substance: Not reported Last Modified: Not reported Not reported Days on Site: SULFURIC ACID Chemical Name:

Fire Hazard: False Gas: False Liquid: True 764.0 Max Daily Amount: Max Daily Amount Code: Not reported Max Amount in Largest Container: Not reported Mixture Form: False Sudden Release of Pressure Hazard: False Pure Form: True Reactive Hazard: True Solid: False Facility Name: Not reported Not reported Contact Info: Contact Type: Not reported EMail: Not reported Not reported Phone1: Phone2: Not reported Not reported Phone3: Phone4: Not reported Phone5: Not reported

Hazardous 1 least hazardous/4 most hazardous:

Flammable 1 least flammable/4 most flammable:

Reactive 1 least reactive/4 very reactive:

Any characteristic over/above H F and R category:

Not reported

Not reported

Not reported

Reporting Year: 2011 Facility ID: 2878056 Facility Country: Not reported Company Name: Not reported Date Submitted: Not reported Filing Type: Not reported SIC Code: Not reported NAICS Code: Not reported Dun&Bradstreet Code: Not reported Chemicals Same as Last Year: Not reported Data Tier 2 Signed: 01/31/2012 Dikes/Saveguard Measures: Not reported Facility Department: Not reported Facility Date Modified: 01/31/2012 State Fees Total: Not reported Mailing Address: Not reported Mailing City, St, Zip: Not reported Mailing Country: Not reported Latitude: 33.78619

Direction Distance Elevation

Site Database(s) EPA ID Number

3043 XIV FOURTEENTH STREET (Continued)

S109697070

EDR ID Number

Longitude: -84.39849 Not reported Lat/Long Location Desc: Lat/Long Method: Not reported Number Employees on Site: Not reported Site Coordinate Abbrvtns Sbmttd: Not reported Fire District: Not reported Notes: Not reported Validity: Not reported Contact 1: Not reported Contact Type 1: Not reported Contact Email 1: Not reported Contact 1 Telephone1: Not reported Contact 1 Telephone2: Not reported Contact 1 Phone3: Not reported Contact Name 2: Not reported Contact Type 2: Not reported Not reported Contact Email 2: Contact 2 Telephone1: Not reported Contact 2 Telephone2: Not reported Contact Name 3: Not reported Contact Type 3: Not reported Contact Email 3: Not reported Contact 3 Telephone1: Not reported Contact 3 Telephone2: Not reported Contact 3 Telephone3: Not reported Contact Name 4: Not reported Contact Type 4: Not reported Contact Email 4: Not reported Contact 4 Telephone1: Not reported Contact 4 Telephone2: Not reported Contact 3 Telephone3: Not reported Contact Name 5: Not reported Contact Type 5: Not reported Contact Email 5: Not reported Contact 5 Telephone1: Not reported Contact 5 Telephone2: Not reported Contact 5 Telephone3: Not reported

Inventory:

2878056 Facility Id: Year: 2011 Chemical Inventory ID: Not reported Acute Health Risks: True Average Daily Amount: 737.0 Average Daily Amount Code: Not reported CB Record ID: Not reported Chemical Same as Last Year: Not reported Chronic Health Risk: True 7664939 CAS Number: Not reported EHS Substance: Last Modified: Not reported Days on Site: Not reported Chemical Name: Sulfuric Acid Fire Hazard: True False Gas: Liquid: True Max Daily Amount: 737.0 Max Daily Amount Code: Not reported

Direction Distance Elevation

Site Database(s) EPA ID Number

3043 XIV FOURTEENTH STREET (Continued)

S109697070

EDR ID Number

Max Amount in Largest Container: Not reported Mixture Form: False Sudden Release of Pressure Hazard: False Pure Form: True Reactive Hazard: True Solid: False Facility Name: Not reported Contact Info: Not reported Contact Type: Not reported EMail: Not reported Phone1: Not reported Phone2: Not reported Phone3: Not reported Phone4: Not reported Phone5: Not reported

Hazardous 1 least hazardous/4 most hazardous:

Flammable 1 least flammable/4 most flammable:

Reactive 1 least reactive/4 very reactive:

Any characteristic over/above H F and R category:

Not reported

Not reported

Not reported

Inventory:

Phone5:

2878056 Facility Id: Year: 2011 Chemical Inventory ID: Not reported Acute Health Risks: True Average Daily Amount: 737.0 Average Daily Amount Code: Not reported CB Record ID: Not reported Chemical Same as Last Year: Not reported Chronic Health Risk: True 7664939 CAS Number: EHS Substance: Not reported Last Modified: Not reported Days on Site: Not reported Chemical Name: Sulfuric Acid Fire Hazard: True Gas: False Liquid: True Max Daily Amount: 737.0 Max Daily Amount Code: Not reported Max Amount in Largest Container: Not reported Mixture Form: False Sudden Release of Pressure Hazard: False Pure Form: True Reactive Hazard: True Solid: False Facility Name: Not reported Contact Info: Not reported Not reported Contact Type: Not reported EMail: Phone1: Not reported Phone2: Not reported Phone3: Not reported Phone4: Not reported

Hazardous 1 least hazardous/4 most hazardous:

Flammable 1 least flammable/4 most flammable:

Reactive 1 least reactive/4 very reactive:

Not reported

Not reported

Not reported

Direction Distance Elevation

Site Database(s) EPA ID Number

Not reported

3043 XIV FOURTEENTH STREET (Continued)

S109697070

EDR ID Number

Any characteristic over/above HF and R category:

Inventory:

Facility Id: 2878056 Year: 2011 Chemical Inventory ID: Not reported Acute Health Risks: True Average Daily Amount: 737.0 Average Daily Amount Code: Not reported CB Record ID: Not reported Chemical Same as Last Year: Not reported Chronic Health Risk: True CAS Number: 7664939 Not reported EHS Substance: Last Modified: Not reported Not reported Days on Site: Chemical Name: Sulfuric Acid Fire Hazard: True Gas: False Liquid: True Max Daily Amount: 737.0 Not reported Max Daily Amount Code:

Max Amount in Largest Container: Not reported Mixture Form: False Sudden Release of Pressure Hazard: False Pure Form: True Reactive Hazard: True Solid: False Facility Name: Not reported Contact Info: Not reported Contact Type: Not reported Not reported EMail: Phone1: Not reported Phone2: Not reported Phone3: Not reported Phone4: Not reported

Hazardous 1 least hazardous/4 most hazardous:

Flammable 1 least flammable/4 most flammable:

Not reported
Not reported
Not reported
Not reported
Any characteristic over/above H F and R category:

Not reported

Not reported

Inventory:

Phone5:

Facility Id: 2878056
Year: 2011
Chemical Inventory ID: Not reported
Acute Health Risks: True
Average Daily Amount: 737.0

Average Daily Amount Code: Not reported CB Record ID: Not reported Chemical Same as Last Year: Not reported Chronic Health Risk: True CAS Number: 7664939 **EHS Substance:** Not reported Last Modified: Not reported Days on Site: Not reported Chemical Name: Sulfuric Acid Fire Hazard: True

Map ID Direction Distance Elevation

ation Site Database(s) EPA ID Number

3043 XIV FOURTEENTH STREET (Continued)

S109697070

EDR ID Number

Gas: False Liquid: True Max Daily Amount: 737.0 Max Daily Amount Code: Not reported Max Amount in Largest Container: Not reported Mixture Form: False Sudden Release of Pressure Hazard: False Pure Form: True Reactive Hazard: True Solid: False Facility Name: Not reported Not reported Contact Info: Contact Type: Not reported EMail: Not reported Phone1: Not reported Phone2: Not reported Phone3: Not reported Phone4: Not reported Phone5: Not reported

Hazardous 1 least hazardous/4 most hazardous:

Flammable 1 least flammable/4 most flammable:

Reactive 1 least reactive/4 very reactive:

Any characteristic over/above H F and R category:

Not reported

Not reported

Not reported

Inventory:

Facility Id: 2878056 Year: 2011 Chemical Inventory ID: Not reported Acute Health Risks: True Average Daily Amount: 737.0 Average Daily Amount Code: Not reported CB Record ID: Not reported Chemical Same as Last Year: Not reported Chronic Health Risk: True CAS Number: 7664939 EHS Substance: Not reported Not reported Last Modified: Days on Site: Not reported Chemical Name: Sulfuric Acid Fire Hazard: True False Gas: Liquid: True Max Daily Amount: 737.0 Max Daily Amount Code: Not reported Max Amount in Largest Container: Not reported Mixture Form: False Sudden Release of Pressure Hazard: False Pure Form: True Reactive Hazard: True False Solid: Facility Name: Not reported Contact Info: Not reported Contact Type: Not reported EMail: Not reported Phone1: Not reported Phone2: Not reported Phone3: Not reported Not reported Phone4:

Direction Distance Elevation

Site Database(s) EPA ID Number

3043 XIV FOURTEENTH STREET (Continued)

S109697070

EDR ID Number

Phone5: Not reported

Hazardous 1 least hazardous/4 most hazardous:

Flammable 1 least flammable/4 most flammable:

Reactive 1 least reactive/4 very reactive:

Any characteristic over/above H F and R category:

Not reported

Not reported

Not reported

Inventory:

Facility Id: 2878056 Year: 2011

Chemical Inventory ID: Not reported Acute Health Risks: True Average Daily Amount: 737.0

Average Daily Amount Code: Not reported CB Record ID: Not reported Chemical Same as Last Year: Not reported Chronic Health Risk: True CAS Number: 7664939 EHS Substance: Not reported Last Modified: Not reported Days on Site: Not reported Chemical Name: Sulfuric Acid Fire Hazard: True Gas: False Liquid: True

Max Daily Amount: 737.0 Max Daily Amount Code: Not reported Max Amount in Largest Container: Not reported Mixture Form: False Sudden Release of Pressure Hazard: False Pure Form: True Reactive Hazard: True False Solid: Facility Name: Not reported Contact Info: Not reported

Contact Type: Not reported EMail: Not reported Phone1: Not reported Phone2: Not reported Phone3: Not reported Phone4: Not reported Phone5: Not reported Phone5: Not reported Hazardous 1 least hazardous/4 most hazardous:

Hazardous 1 least hazardous/4 most hazardous:

Flammable 1 least flammable/4 most flammable:

Reactive 1 least reactive/4 very reactive:

Any characteristic over/above H F and R category:

Not reported

Not reported

Not reported

Inventory:

Facility Id: 2878056 Year: 2011 Not reported Chemical Inventory ID: Acute Health Risks: True Average Daily Amount: 737.0 Average Daily Amount Code: Not reported CB Record ID: Not reported Chemical Same as Last Year: Not reported Chronic Health Risk: True CAS Number: 7664939 EHS Substance: Not reported

MAP FINDINGS Map ID Direction

Distance Elevation

EDR ID Number Site Database(s) **EPA ID Number**

3043 XIV FOURTEENTH STREET (Continued)

S109697070

Last Modified: Not reported Not reported Days on Site: Chemical Name: Sulfuric Acid Fire Hazard: True Gas: False Liquid: True 737.0 Max Daily Amount: Max Daily Amount Code: Not reported Max Amount in Largest Container: Not reported Mixture Form: False Sudden Release of Pressure Hazard: False Pure Form: True Reactive Hazard: True Solid: False Facility Name: Not reported Contact Info: Not reported Contact Type: Not reported EMail: Not reported Phone1: Not reported Not reported Phone2: Phone3: Not reported Phone4: Not reported Phone5: Not reported

Hazardous 1 least hazardous/4 most hazardous: Not reported Flammable 1 least flammable/4 most flammable: Not reported Reactive 1 least reactive/4 very reactive: Not reported Any characteristic over/above HF and R category: Not reported

Reporting Year: 2010

FATR2010JD9P9U3935P Facility ID:

Facility Country: USA Company Name: Not reported Date Submitted: Not reported Filing Type: Not reported SIC Code: Not reported NAICS Code: Not reported Dun&Bradstreet Code: Not reported Chemicals Same as Last Year: Not reported Data Tier 2 Signed: 01/02/2011 Dikes/Saveguard Measures: Not reported Facility Department: Not reported Facility Date Modified: 01/11/2011 State Fees Total: Not reported

Mailing Address: 2000 Corporate Drive Mailing City, St, Zip: Canonsburg, PA 15317

Mailing Country: USA Latitude: 33.78619 Longitude: -84.39849 Lat/Long Location Desc: Not reported Lat/Long Method: Not reported

Number Employees on Site: Site Coordinate Abbrvtns Sbmttd: Not reported Not reported Fire District:

Notes: Not reported Validity: Not reported

Inventory:

FATR2010JD9P9U3935P Facility Id:

Direction Distance

EDR ID Number Elevation Site Database(s) **EPA ID Number**

3043 XIV FOURTEENTH STREET (Continued)

S109697070

Year: 2010

CVTR2010JD9P9U001D2 Chemical Inventory ID:

Acute Health Risks: True Average Daily Amount: 737.0 Average Daily Amount Code: 02

CB Record ID: Not reported Chemical Same as Last Year: Not reported Chronic Health Risk: True CAS Number: 7664939 EHS Substance: True Last Modified: 01/11/2011 Days on Site: 365 Chemical Name: Sulfuric Acid

Fire Hazard: True Gas: Not reported Liquid: True Max Daily Amount: 737.0 Max Daily Amount Code: 02 Max Amount in Largest Container: 18.0 Not reported Mixture Form:

Sudden Release of Pressure Hazard: Not reported Pure Form: True Reactive Hazard: True Solid: Not reported Facility Name: Not reported

Contact Info: Not reported Contact Type: Not reported EMail: Not reported Not reported Phone1: Not reported Phone2: Phone3: Not reported Phone4: Not reported Phone5: Not reported

Hazardous 1 least hazardous/4 most hazardous: Not reported Not reported Flammable 1 least flammable/4 most flammable: Reactive 1 least reactive/4 very reactive: Not reported Any characteristic over/above HF and R category: Not reported

Year: 2010 Substance Amount: Not reported Units: Not reported

Storage Type: R Storage Pressure Code: 1 Storage Temprature Code: 4 Substance Location: **Batteries** Substance Last Modified: 9/8/2011

Inventory:

Facility Id: FATR2010JD9P9U3935P

Year: 2010

Chemical Inventory ID: CVTR2010JD9P9U001D2

Acute Health Risks: True Average Daily Amount: 737.0 Average Daily Amount Code: 02

CB Record ID: Not reported Chemical Same as Last Year: Not reported Chronic Health Risk: True CAS Number: 7664939 **EHS Substance:** True

Distance

Elevation Site Database(s) EPA ID Number

3043 XIV FOURTEENTH STREET (Continued)

S109697070

EDR ID Number

Last Modified: 01/11/2011 Days on Site: 365 Chemical Name: Sulfuric Acid Fire Hazard: True Gas: Not reported Liquid: True 737.0 Max Daily Amount: Max Daily Amount Code: 02 Max Amount in Largest Container: 18.0 Mixture Form: Not reported Sudden Release of Pressure Hazard: Not reported Pure Form: True Reactive Hazard: True

Solid: Not reported Facility Name: Not reported Contact Info: Not reported Contact Type: Not reported EMail: Not reported Phone1: Not reported Not reported Phone2: Phone3: Not reported Phone4: Not reported Not reported Phone5:

Hazardous 1 least hazardous/4 most hazardous:

Flammable 1 least flammable/4 most flammable:

Reactive 1 least reactive/4 very reactive:

Any characteristic over/above H F and R category:

Not reported

Not reported

Not reported

Year: 2010
Substance Amount: Not reported
Units: Not reported
Storage Type: R

Storage Pressure Code: 1
Storage Temprature Code: 4
Substance Location: Batteries
Substance Last Modified: 9/8/2011

Inventory:

Facility Id: FATR2010JD9P9U3935P

Year: 2010

Chemical Inventory ID: CVTR2010JD9P9U001D2

Acute Health Risks: True
Average Daily Amount: 737.0
Average Daily Amount Code: 02
CB Record ID: Not re

Not reported Chemical Same as Last Year: Not reported Chronic Health Risk: True 7664939 CAS Number: EHS Substance: True 01/11/2011 Last Modified: Days on Site: 365 Sulfuric Acid Chemical Name: Fire Hazard: True Gas: Not reported Liquid: True 737.0 Max Daily Amount: Max Daily Amount Code: 02 Max Amount in Largest Container: 18.0

Mixture Form: Not reported

Direction Distance

Elevation Site Database(s) EPA ID Number

3043 XIV FOURTEENTH STREET (Continued)

S109697070

EDR ID Number

Sudden Release of Pressure Hazard:

Pure Form:

Reactive Hazard:

Solid:

Not reported

True

Not reported

Facility Name: Not reported Not reported Contact Info: Not reported Contact Type: Not reported EMail: Phone1: Not reported Phone2: Not reported Not reported Phone3: Not reported Phone4: Phone5: Not reported

Hazardous 1 least hazardous/4 most hazardous:

Flammable 1 least flammable/4 most flammable:

Reactive 1 least reactive/4 very reactive:

Any characteristic over/above H F and R category:

Not reported

Not reported

Not reported

Year: 2010
Substance Amount: Not reported
Units: Not reported

Storage Type: R
Storage Pressure Code: 1
Storage Temprature Code: 4
Substance Location: Batteries
Substance Last Modified: 9/8/2011

Inventory:

Phone2:

Facility Id: FATR2010JD9P9U3935P

Year: 2010

Chemical Inventory ID: CVTR2010JD9P9U001D2

Acute Health Risks: True
Average Daily Amount: 737.0
Average Daily Amount Code: 02

CB Record ID: Not reported Chemical Same as Last Year: Not reported Chronic Health Risk: True CAS Number: 7664939 EHS Substance: True Last Modified: 01/11/2011 Days on Site: 365 Chemical Name: Sulfuric Acid Fire Hazard: True Gas: Not reported

Liquid: True

Max Daily Amount: 737.0

Max Daily Amount Code: 02

Max Amount in Largest Container: 18.0

Mixture Form: Not reported

Sudden Release of Pressure Hazard: Not reported

Pure Form: True Reactive Hazard: True Solid: Not reported Facility Name: Not reported Not reported Contact Info: Contact Type: Not reported EMail: Not reported Phone1: Not reported

Not reported

Distance Elevation

on Site Database(s) EPA ID Number

3043 XIV FOURTEENTH STREET (Continued)

S109697070

EDR ID Number

Phone3: Not reported Phone4: Not reported Phone5: Not reported

Hazardous 1 least hazardous/4 most hazardous:

Flammable 1 least flammable/4 most flammable:

Reactive 1 least reactive/4 very reactive:

Any characteristic over/above H F and R category:

Not reported

Not reported

Not reported

Year: 2010
Substance Amount: Not reported
Units: Not reported

Storage Type: R
Storage Pressure Code: 1
Storage Temprature Code: 4
Substance Location: Batteries
Substance Last Modified: 9/8/2011

Inventory:

Facility Id: FATR2010JD9P9U3935P

Year: 2010

Chemical Inventory ID: CVTR2010JD9P9U001D2

Acute Health Risks: True
Average Daily Amount: 737.0
Average Daily Amount Code: 02

CB Record ID:

Chemical Same as Last Year:

Chronic Health Risk:

CAS Number:

CHS Substance:

Last Modified:

Days on Site:

Not reported

Not reported

True

7664939

True

01/11/2011

Chemical Name: Sulfuric Acid Fire Hazard: True

Gas: Not reported
Liquid: True
Max Daily Amount: 737.0
Max Daily Amount Code: 02
Max Amount in Largest Container: 18.0
Mixture Form: Not reported

Sudden Release of Pressure Hazard:
Pure Form:
Reactive Hazard:
Solid:
Not reported
True
True
Not reported
Not reported
Not reported

Not reported Facility Name: Not reported Contact Info: Not reported Contact Type: Not reported EMail: Not reported Not reported Phone1: Phone2: Not reported Not reported Phone3: Phone4: Not reported Phone5: Not reported

Hazardous 1 least hazardous/4 most hazardous:

Flammable 1 least flammable/4 most flammable:

Reactive 1 least reactive/4 very reactive:

Any characteristic over/above H F and R category:

Not reported

Not reported

Not reported

Year: 2010 Substance Amount: Not reported Units: Not reported

Direction Distance Elevation

Site Database(s) **EPA ID Number**

3043 XIV FOURTEENTH STREET (Continued)

R Storage Pressure Code: 1 Storage Temprature Code: 4 Substance Location: **Batteries**

Inventory:

Storage Type:

Substance Last Modified:

FATR2010JD9P9U3935P Facility Id:

9/8/2011

Year: 2010

Chemical Inventory ID: CVTR2010JD9P9U001D2

Acute Health Risks: True Average Daily Amount: 737.0 Average Daily Amount Code: 02

CB Record ID: Not reported Chemical Same as Last Year: Not reported Chronic Health Risk: True CAS Number: 7664939 EHS Substance: True Last Modified: 01/11/2011 Days on Site: 365 Chemical Name: Sulfuric Acid

Fire Hazard: True Gas: Not reported Liquid: True Max Daily Amount: 737.0 Max Daily Amount Code: 02 Max Amount in Largest Container: 18.0

Mixture Form: Not reported Sudden Release of Pressure Hazard: Not reported Pure Form: True Reactive Hazard: True Solid:

Not reported Facility Name: Not reported Contact Info: Not reported Contact Type: Not reported Not reported EMail: Not reported Phone1: Phone2: Not reported Phone3: Not reported Not reported Phone4: Phone5: Not reported

Hazardous 1 least hazardous/4 most hazardous: Not reported Flammable 1 least flammable/4 most flammable: Not reported Reactive 1 least reactive/4 very reactive: Not reported Any characteristic over/above HF and R category: Not reported

Year: 2010 Substance Amount: Not reported Units: Not reported

Storage Type: R Storage Pressure Code: 1 Storage Temprature Code: 4 Substance Location: **Batteries** Substance Last Modified: 9/8/2011

Inventory:

Facility Id: FATR2010JD9P9U3935P

Year: 2010

Chemical Inventory ID: CVTR2010JD9P9U001D2

TC4357877.34s Page 289

EDR ID Number

S109697070

Direction Distance Elevation

EDR ID Number Site Database(s) **EPA ID Number**

3043 XIV FOURTEENTH STREET (Continued)

S109697070

Acute Health Risks: True 737.0 Average Daily Amount: Average Daily Amount Code: 02

CB Record ID: Not reported Chemical Same as Last Year: Not reported Chronic Health Risk: True CAS Number: 7664939 EHS Substance: True Last Modified: 01/11/2011 Days on Site: 365 Chemical Name: Sulfuric Acid Fire Hazard: True Gas: Not reported Liquid: True Max Daily Amount: 737.0 Max Daily Amount Code: 02 Max Amount in Largest Container: 18.0 Mixture Form: Not reported Sudden Release of Pressure Hazard: Not reported Pure Form: True

Reactive Hazard: True

Solid: Not reported Facility Name: Not reported Contact Info: Not reported Contact Type: Not reported EMail: Not reported Phone1: Not reported Phone2: Not reported Not reported Phone3: Phone4: Not reported Not reported Phone5:

Hazardous 1 least hazardous/4 most hazardous: Not reported Flammable 1 least flammable/4 most flammable: Not reported Reactive 1 least reactive/4 very reactive: Not reported Any characteristic over/above HF and R category: Not reported

Year: 2010 Substance Amount: Not reported Units: Not reported

Storage Type: R Storage Pressure Code: 1 Storage Temprature Code: 4 Substance Location: **Batteries** Substance Last Modified: 9/8/2011

Reporting Year:

FATR2010JD9QDC13604P Facility ID:

Facility Country: USA

Company Name: Not reported Date Submitted: Not reported Filing Type: Not reported SIC Code: Not reported NAICS Code: Not reported Not reported Dun&Bradstreet Code: Chemicals Same as Last Year: Not reported Data Tier 2 Signed: 01/24/2011 Dikes/Saveguard Measures: Not reported

Facility Department: 3043 XIV FOURTEENTH STREET

Distance Elevation

tion Site Database(s) EPA ID Number

3043 XIV FOURTEENTH STREET (Continued)

S109697070

EDR ID Number

Facility Date Modified: 01/26/2011
State Fees Total: Not reported
Mailing Address: PO BOX 97061

Mailing City, St, Zip: REDMOND, WA 980073

Mailing Country:
Latitude:
33.78619
Longitude:
-84.39849
Lat/Long Location Desc:
Not reported
Lat/Long Method:
Not reported

Number Employees on Site: 0

Site Coordinate Abbrvtns Sbmttd: Not reported
Fire District: Not reported
Notes: Not reported
Validity: Not reported

Inventory:

Facility Id: FATR2010JD9QDC13604P

Year: 2010

Chemical Inventory ID: CVTR2010JD9QDC001C3

Acute Health Risks: True
Average Daily Amount: 948.0
Average Daily Amount Code: 02

CB Record ID:

Chemical Same as Last Year:

Chronic Health Risk:

CAS Number:

EHS Substance:

Last Modified:

Days on Site:

Not reported

Not reported

True

7664939

True

01/26/2011

Chemical Name: SULFURIC ACID
Fire Hazard: Not reported
Gas: Not reported

Liquid: True

Max Daily Amount: 948.0

Max Daily Amount Code: 02

Max Amount in Largest Container: 948.0

Mixture Form: Not reported

Sudden Release of Pressure Hazard: Not reported

Pure Form: True
Reactive Hazard: True

Solid: Not reported Not reported Facility Name: Contact Info: Not reported Contact Type: Not reported EMail: Not reported Phone1: Not reported Phone2: Not reported Phone3: Not reported Not reported Phone4: Not reported Phone5:

Hazardous 1 least hazardous/4 most hazardous:

Flammable 1 least flammable/4 most flammable:

Reactive 1 least reactive/4 very reactive:

Any characteristic over/above H F and R category:

Not reported

Not reported

Not reported

Year: 2010
Substance Amount: 948.0
Units: pounds
Storage Type: R

Direction Distance Elevation

on Site Database(s) EPA ID Number

3043 XIV FOURTEENTH STREET (Continued)

EDR ID Number

S109697070

Storage Pressure Code: 1 Storage Temprature Code: 4

Substance Location: INSIDE SHE Substance Last Modified: 9/8/2011

Inventory:

Facility Id: FATR2010JD9QDC13604P

Year: 2010

Chemical Inventory ID: CVTR2010JD9QDC001C3

Acute Health Risks: True

Average Daily Amount: 948.0

Average Daily Amount Code: 02

CB Record ID: Not reported

Chemical Same as Last Year: Not reported

Chemical Same as Last Year:

Chronic Health Risk:

CAS Number:

EHS Substance:

Last Modified:

Days on Site:

Not reported

True

7664939

True

01/26/2011

SULFURIC ACID Chemical Name: Fire Hazard: Not reported Not reported Gas: Liquid: True Max Daily Amount: 948.0 Max Daily Amount Code: 02 Max Amount in Largest Container: 948.0 Mixture Form: Not reported Sudden Release of Pressure Hazard: Not reported Pure Form: True Reactive Hazard: True Not reported Solid:

Facility Name: Not reported Contact Info: Not reported Contact Type: Not reported EMail: Not reported Phone1: Not reported Not reported Phone2: Not reported Phone3: Phone4: Not reported Phone5: Not reported

Hazardous 1 least hazardous/4 most hazardous:

Flammable 1 least flammable/4 most flammable:

Reactive 1 least reactive/4 very reactive:

Any characteristic over/above H F and R category:

Not reported

Not reported

Year: 2010
Substance Amount: 948.0
Units: pounds
Storage Type: R
Storage Pressure Code: 1
Storage Temprature Code: 4

Substance Location: INSIDE SHE Substance Last Modified: 9/8/2011

Inventory:

Facility Id: FATR2010JD9QDC13604P

Year: 2010

Chemical Inventory ID: CVTR2010JD9QDC001C3

Acute Health Risks: True

Direction Distance

EDR ID Number Elevation Site Database(s) **EPA ID Number**

3043 XIV FOURTEENTH STREET (Continued)

Average Daily Amount:

Average Daily Amount Code:

948.0 02

CB Record ID: Not reported Chemical Same as Last Year: Not reported Chronic Health Risk: True CAS Number: 7664939 EHS Substance: True Last Modified: 01/26/2011 Days on Site: 365

Chemical Name: SULFURIC ACID Fire Hazard: Not reported Not reported Gas: Liquid: True Max Daily Amount: 948.0 Max Daily Amount Code: 02 Max Amount in Largest Container: 948.0 Not reported Mixture Form: Sudden Release of Pressure Hazard: Not reported Pure Form: True Reactive Hazard: True

Solid: Not reported Facility Name: Not reported Contact Info: Not reported Contact Type: Not reported EMail: Not reported Phone1: Not reported Phone2: Not reported Phone3: Not reported Not reported Phone4: Phone5: Not reported

Hazardous 1 least hazardous/4 most hazardous: Not reported Flammable 1 least flammable/4 most flammable: Not reported Reactive 1 least reactive/4 very reactive: Not reported Any characteristic over/above HF and R category: Not reported

Year: 2010 Substance Amount: 948.0 Units: pounds Storage Type: R Storage Pressure Code: 1 Storage Temprature Code: 4

INSIDE SHE Substance Location: Substance Last Modified: 9/8/2011

Inventory:

Facility Id: FATR2010JD9QDC13604P

Year: 2010

CVTR2010JD9QDC001C3 Chemical Inventory ID:

Acute Health Risks: True Average Daily Amount: 948.0 Average Daily Amount Code: 02

CB Record ID: Not reported Chemical Same as Last Year: Not reported Chronic Health Risk: True CAS Number: 7664939 EHS Substance: True Last Modified: 01/26/2011

Days on Site:

SULFURIC ACID Chemical Name:

S109697070

Direction
Distance

Elevation Site Database(s) EPA ID Number

3043 XIV FOURTEENTH STREET (Continued)

S109697070

EDR ID Number

Fire Hazard: Not reported Not reported Gas: Liquid: True Max Daily Amount: 948.0 Max Daily Amount Code: 02 Max Amount in Largest Container: 948.0 Mixture Form: Not reported Sudden Release of Pressure Hazard: Not reported Pure Form: True Reactive Hazard: True Solid: Not reported Not reported Facility Name: Contact Info: Not reported Contact Type: Not reported EMail: Not reported Phone1: Not reported Phone2: Not reported Phone3: Not reported Phone4: Not reported Not reported Phone5:

Hazardous 1 least hazardous/4 most hazardous:

Flammable 1 least flammable/4 most flammable:

Reactive 1 least reactive/4 very reactive:

Any characteristic over/above H F and R category:

Not reported

Not reported

Not reported

Year: 2010
Substance Amount: 948.0
Units: pounds
Storage Type: R
Storage Pressure Code: 1
Storage Temprature Code: 4

Substance Location: INSIDE SHE Substance Last Modified: 9/8/2011

Inventory:

Facility Id: FATR2010JD9QDC13604P

Year: 2010

Chemical Inventory ID: CVTR2010JD9QDC001C3

Acute Health Risks: True
Average Daily Amount: 948.0
Average Daily Amount Code: 02

CB Record ID:

Chemical Same as Last Year:

Chronic Health Risk:

CAS Number:

FINAL Substance:

Last Modified:

Days on Site:

Not reported

Not reported

True

7664939

True

01/26/2011

365

SULFURIC ACID Chemical Name: Not reported Fire Hazard: Not reported Gas: Liquid: True Max Daily Amount: 948.0 Max Daily Amount Code: 02 948.0 Max Amount in Largest Container: Mixture Form: Not reported Not reported Sudden Release of Pressure Hazard: Pure Form: True Reactive Hazard: True

Direction

Elevation Site Database(s) EPA ID Number

3043 XIV FOURTEENTH STREET (Continued)

S109697070

EDR ID Number

Solid: Not reported Not reported Facility Name: Contact Info: Not reported Contact Type: Not reported EMail: Not reported Phone1: Not reported Phone2: Not reported Not reported Phone3: Phone4: Not reported Phone5: Not reported

Hazardous 1 least hazardous/4 most hazardous:

Flammable 1 least flammable/4 most flammable:

Reactive 1 least reactive/4 very reactive:

Any characteristic over/above H F and R category:

Not reported

Not reported

Not reported

Year: 2010
Substance Amount: 948.0
Units: pounds
Storage Type: R
Storage Pressure Code: 1
Storage Temprature Code: 4

Substance Location: INSIDE SHE Substance Last Modified: 9/8/2011

Inventory:

Facility Id: FATR2010JD9QDC13604P

Year: 2010

Chemical Inventory ID: CVTR2010JD9QDC001C3

Acute Health Risks: True
Average Daily Amount: 948.0
Average Daily Amount Code: 02

CB Record ID: Not reported
Chemical Same as Last Year: Not reported
Chronic Health Risk: True
CAS Number: 7664939
EHS Substance: True
Last Modified: 01/26/2011
Days on Site: 365

Chemical Name: SULFURIC ACID Fire Hazard: Not reported Gas: Not reported Liquid: True Max Daily Amount: 948.0 Max Daily Amount Code: 02 Max Amount in Largest Container: 948.0 Not reported Mixture Form:

Sudden Release of Pressure Hazard:
Pure Form:
Reactive Hazard:
Solid:
Facility Name:
Contact Info:
Contact Type:
Not reported
Not reported
Not reported
Not reported
Not reported
Not reported

EMail: Not reported Phone1: Not reported Phone2: Not reported Phone3: Not reported Phone4: Not reported Phone5: Not reported Phone5: Not reported

Distance Elevation Sit

Site Database(s) EPA ID Number

3043 XIV FOURTEENTH STREET (Continued)

S109697070

EDR ID Number

Hazardous 1 least hazardous/4 most hazardous:

Flammable 1 least flammable/4 most flammable:

Reactive 1 least reactive/4 very reactive:

Any characteristic over/above H F and R category:

Not reported

Not reported

Not reported

Year: 2010
Substance Amount: 948.0
Units: pounds
Storage Type: R
Storage Pressure Code: 1
Storage Temprature Code: 4

Substance Location: INSIDE SHE Substance Last Modified: 9/8/2011

Inventory:

Facility Id: FATR2010JD9QDC13604P

Year: 2010

Chemical Inventory ID: CVTR2010JD9QDC001C3

Acute Health Risks: True
Average Daily Amount: 948.0
Average Daily Amount Code: 02

CB Record ID:

Chemical Same as Last Year:

Chronic Health Risk:

CAS Number:

CHS Substance:

Last Modified:

Days on Site:

Not reported

Not reported

True

7664939

True

01/26/2011

Chemical Name:
SULFURIC ACID
Fire Hazard:
Not reported
Gas:
Not reported
True
Max Daily Amount:
Max Daily Amount Code:
Max Amount in Largest Container:
948.0

Mixture Form:

Sudden Release of Pressure Hazard:

Pure Form:

Reactive Hazard:

Not reported
True

True

True

Solid: Not reported Facility Name: Not reported Not reported Contact Info: Not reported Contact Type: EMail: Not reported Phone1: Not reported Phone2: Not reported Not reported Phone3: Phone4: Not reported Phone5: Not reported

Hazardous 1 least hazardous/4 most hazardous:

Flammable 1 least flammable/4 most flammable:

Reactive 1 least reactive/4 very reactive:

Any characteristic over/above H F and R category:

Not reported

Not reported

Year: 2010
Substance Amount: 948.0
Units: pounds
Storage Type: R
Storage Pressure Code: 1
Storage Temprature Code: 4

Direction Distance

Elevation Site Database(s) EPA ID Number

3043 XIV FOURTEENTH STREET (Continued)

S109697070

EDR ID Number

Substance Location: INSIDE SHE Substance Last Modified: 9/8/2011

Reporting Year: 2009

Facility ID: FATR2009HQL6QN3137WA

Facility Country: USA Company Name: Not reported Date Submitted: Not reported Filing Type: Not reported SIC Code: Not reported Not reported NAICS Code: Dun&Bradstreet Code: Not reported Chemicals Same as Last Year: Not reported Data Tier 2 Signed: 02/15/2010 Dikes/Saveguard Measures: Not reported Facility Department: Not reported Facility Date Modified: Not reported State Fees Total: Not reported

Mailing Address: 2000 Corporate Drive Mailing City,St,Zip: Canonsburg, PA 15317

Mailing Country:
Latitude:
S3.78619
Longitude:
-84.39849
Lat/Long Location Desc:
Not reported
Lat/Long Method:
Not reported

Number Employees on Site: 0

Site Coordinate Abbrvtns Sbmttd:

Fire District:

Not reported
Not reported
Not reported
Validity:

Not reported
Not reported
Not reported

Facility Info:

Year: 2009

Facility ID Description:

Facility ID Type:

Facility ID Last Modified:

D:

Not reported

Dun & Bradstreet

Not reported

928340256

Year: 2009

Facility ID Description: Cellular and Other Wireless Telecommunications

Facility ID Type: NAICS
Facility ID Last Modified: Not reported
ID: 513322

Year: 2009

Facility ID Description: COMMUNICATION SERVICES, NEC

Facility ID Type: SIC
Facility ID Last Modified: Not reported
ID: 4899

Inventory:

Facility Id: FATR2009HQL6QN3137WA

Year: 2009

Chemical Inventory ID: CVTR2009HQL6QN001YJ

Acute Health Risks: True
Average Daily Amount: 737.0
Average Daily Amount Code: 02

Direction Distance

EDR ID Number Elevation Site Database(s) **EPA ID Number**

3043 XIV FOURTEENTH STREET (Continued)

S109697070

CB Record ID: Not reported Not reported Chemical Same as Last Year: Chronic Health Risk: True CAS Number: 7664939 EHS Substance: True 9/7/2010 Last Modified: Days on Site: 365 Chemical Name: Sulfuric Acid Fire Hazard: True Gas: Not reported Liquid: True Max Daily Amount: 737.0 Max Daily Amount Code: 02 Max Amount in Largest Container: 18.0 Mixture Form: Not reported Sudden Release of Pressure Hazard: Not reported Pure Form: True

Reactive Hazard: True Solid: Not reported Not reported Facility Name: Contact Info: Not reported Contact Type: Not reported EMail: Not reported Phone1: Not reported Phone2: Not reported Phone3: Not reported Phone4: Not reported Phone5: Not reported

Hazardous 1 least hazardous/4 most hazardous: Not reported Flammable 1 least flammable/4 most flammable: Not reported Reactive 1 least reactive/4 very reactive: Not reported Any characteristic over/above HF and R category: Not reported

Year: Not reported Substance Amount: Not reported Units:

Storage Type: R Storage Pressure Code: 1 Storage Temprature Code: 4 Substance Location: **Batteries** Substance Last Modified: 9/7/2010

Contact:

Year: 2009

Contact ID: CTTR2009HQL6QN9180YH Contact Title: Regulatory Compliance Manager

Christine Contact First Name: Contact Last Name: Verre

Contact Email: christine.verre@crowncastle.com

Contact Mail Address: 2000 Corporate Drive Contact Mail City, St, Zip: Canonsburg, PA 15317

Contact Mail Country: USA

Contact Type: Owner / Operator **Contact Modification Date:** Not reported

Contact:

Year: 2009

Contact ID: CTTR2009HQL6QN9179YH

Contact Title: Not reported

Direction Distance

Elevation Site Database(s) EPA ID Number

3043 XIV FOURTEENTH STREET (Continued)

EDR ID Number

S109697070

Contact First Name: Network Operating

Contact Last Name: Center
Contact Email: Not reported

Contact Mail Address: 2000 Corporate Drive Contact Mail City,St,Zip: Canonsburg, PA 15317

Contact Mail Country: USA

Contact Type: Emergency Contact Contact Modification Date: Not reported

Facility Info:

Year: 2009
Facility ID Description: Not reported
Facility ID Type: Dun & Bradstreet
Facility ID Last Modified: Not reported
ID: 928340256

Year: 2009

Facility ID Description: Cellular and Other Wireless Telecommunications

Facility ID Type: NAICS
Facility ID Last Modified: Not reported
ID: 513322

Year: 2009

Facility ID Description: COMMUNICATION SERVICES, NEC

Facility ID Type: SIC
Facility ID Last Modified: Not reported
ID: 4899

Inventory:

Facility Id: FATR2009HQL6QN3137WA

Year: 2009

Chemical Inventory ID: CVTR2009HQL6QN001YJ

Acute Health Risks: True
Average Daily Amount: 737.0
Average Daily Amount Code: 02

CB Record ID: Not reported
Chemical Same as Last Year: Not reported
Chronic Health Risk: True
CAS Number: 7664939
EHS Substance: True
Last Modified: 9/7/2010
Days on Site: 365

Chemical Name: Sulfuric Acid Fire Hazard: True

Gas:
Liquid:

Max Daily Amount:

Max Daily Amount Code:

Max Amount in Largest Container:

Not reported

True

737.0

18.0

Mixture Form:

Sudden Release of Pressure Hazard:

Pure Form:

Reactive Hazard:

Not reported

True

True

Solid: Not reported Facility Name: Not reported Contact Info: Not reported Contact Type: Not reported

Direction Distance

Elevation Site Database(s) EPA ID Number

3043 XIV FOURTEENTH STREET (Continued)

S109697070

EDR ID Number

EMail: Not reported Phone1: Not reported Phone2: Not reported Phone3: Not reported Phone4: Not reported Phone5: Not reported Phone5: Not reported

Hazardous 1 least hazardous/4 most hazardous:

Flammable 1 least flammable/4 most flammable:

Reactive 1 least reactive/4 very reactive:

Any characteristic over/above H F and R category:

Not reported

Not reported

Not reported

Year: 2009
Substance Amount: Not reported
Units: Not reported

Storage Type: R
Storage Pressure Code: 1
Storage Temprature Code: 4
Substance Location: Batteries
Substance Last Modified: 9/7/2010

Contact:

Year: 2009

Contact ID: CTTR2009HQL6QN9180YH
Contact Title: Regulatory Compliance Manager

Contact First Name: Christine
Contact Last Name: Verre

Contact Email: christine.verre@crowncastle.com

Contact Mail Address: 2000 Corporate Drive Contact Mail City,St,Zip: Canonsburg, PA 15317

Contact Mail Country: USA

Contact Type: Owner / Operator Contact Modification Date: Not reported

Contact:

Year: 2009

Contact ID: CTTR2009HQL6QN9179YH

Contact Title: Not reported
Contact First Name: Network Operating

Contact Last Name: Center
Contact Email: Not reported

Contact Mail Address: 2000 Corporate Drive Contact Mail City,St,Zip: Canonsburg, PA 15317

Contact Mail Country: USA

Contact Type: Emergency Contact Contact Modification Date: Not reported

Facility Info:

Year: 2009
Facility ID Description: Not reported
Facility ID Type: Dun & Bradstreet
Facility ID Last Modified: Not reported
ID: 928340256

Year: 2009

Facility ID Description: Cellular and Other Wireless Telecommunications

Facility ID Type: NAICS
Facility ID Last Modified: Not reported
ID: 513322

Year: 2009

Direction Distance Elevation

Site Database(s) **EPA ID Number**

3043 XIV FOURTEENTH STREET (Continued)

S109697070

EDR ID Number

COMMUNICATION SERVICES, NEC Facility ID Description:

SIC Facility ID Type: Facility ID Last Modified: Not reported ID: 4899

Inventory:

Facility Id: FATR2009HQL6QN3137WA

Year:

Chemical Inventory ID: CVTR2009HQL6QN001YJ

True

Acute Health Risks: True Average Daily Amount: 737.0 Average Daily Amount Code: 02

CB Record ID: Not reported Chemical Same as Last Year: Not reported Chronic Health Risk: True CAS Number: 7664939 EHS Substance: True Last Modified: 9/7/2010 Days on Site: 365 Chemical Name: Sulfuric Acid

Fire Hazard: Gas: Not reported Liquid: True Max Daily Amount: 737.0 Max Daily Amount Code: 02 Max Amount in Largest Container: 18.0 Mixture Form: Not reported

Sudden Release of Pressure Hazard: Not reported Pure Form: True Reactive Hazard: True

Solid: Not reported Facility Name: Not reported Contact Info: Not reported Contact Type: Not reported Not reported EMail: Not reported Phone1: Phone2: Not reported Phone3: Not reported Not reported Phone4: Phone5: Not reported

Hazardous 1 least hazardous/4 most hazardous: Not reported Flammable 1 least flammable/4 most flammable: Not reported Reactive 1 least reactive/4 very reactive: Not reported Any characteristic over/above HF and R category: Not reported

Year: 2009 Substance Amount: Not reported Units: Not reported

Storage Type: R Storage Pressure Code: 1 Storage Temprature Code: 4 Substance Location: **Batteries** Substance Last Modified: 9/7/2010

Contact:

Year: 2009

Contact ID: CTTR2009HQL6QN9180YH Contact Title: Regulatory Compliance Manager

Direction Distance

EDR ID Number Elevation Site Database(s) **EPA ID Number**

3043 XIV FOURTEENTH STREET (Continued)

Contact First Name: Christine Contact Last Name: Verre

christine.verre@crowncastle.com Contact Email:

Contact Mail Address: 2000 Corporate Drive Contact Mail City, St, Zip: Canonsburg, PA 15317

Contact Mail Country: USA

Owner / Operator Contact Type: Contact Modification Date: Not reported

Contact:

Year: 2009

Contact ID: CTTR2009HQL6QN9179YH

Contact Title: Not reported Contact First Name: **Network Operating**

Contact Last Name: Center Contact Email: Not reported

Contact Mail Address: 2000 Corporate Drive Canonsburg, PA 15317 Contact Mail City, St, Zip:

Contact Mail Country:

Contact Type: **Emergency Contact** Contact Modification Date: Not reported

Facility Info:

2009 Year: Facility ID Description: Not reported Dun & Bradstreet Facility ID Type: Facility ID Last Modified: Not reported ID: 928340256

Year: 2009

Facility ID Description: Cellular and Other Wireless Telecommunications

Facility ID Type: **NAICS** Facility ID Last Modified: Not reported 513322

2009 Year:

Facility ID Description: COMMUNICATION SERVICES, NEC

Facility ID Type: SIC Facility ID Last Modified: Not reported ID: 4899

Inventory:

Facility Id: FATR2009HQL6QN3137WA

Year: 2009

CVTR2009HQL6QN001YJ Chemical Inventory ID:

Acute Health Risks: True Average Daily Amount: 737.0 Average Daily Amount Code: 02

CB Record ID: Not reported Chemical Same as Last Year: Not reported Chronic Health Risk: True CAS Number: 7664939 EHS Substance: True 9/7/2010 Last Modified: Days on Site: 365

Chemical Name: Sulfuric Acid Fire Hazard: True Gas: Not reported

S109697070

TC4357877.34s Page 302

Direction Distance Elevation

vation Site Database(s) EPA ID Number

3043 XIV FOURTEENTH STREET (Continued)

S109697070

EDR ID Number

Liquid: True

Max Daily Amount: 737.0

Max Daily Amount Code: 02

Max Amount in Largest Container: 18.0

Mixture Form: Net received.

Mixture Form:

Sudden Release of Pressure Hazard:

Pure Form:

Reactive Hazard:

Solid:

Not reported

True

True

Not reported

Not reported

True

Not reported

Facility Name: Not reported Contact Info: Not reported Not reported Contact Type: EMail: Not reported Phone1: Not reported Phone2: Not reported Phone3: Not reported Phone4: Not reported Phone5: Not reported

Hazardous 1 least hazardous/4 most hazardous:

Flammable 1 least flammable/4 most flammable:

Reactive 1 least reactive/4 very reactive:

Any characteristic over/above H F and R category:

Not reported

Not reported

Not reported

Year: 2009
Substance Amount: Not reported
Units: Not reported

Storage Type: R
Storage Pressure Code: 1
Storage Temprature Code: 4
Substance Location: Batteries
Substance Last Modified: 9/7/2010

Contact:

Year: 2009

Contact ID: CTTR2009HQL6QN9180YH
Contact Title: Regulatory Compliance Manager

Contact First Name: Christine Contact Last Name: Verre

Contact Email: christine.verre@crowncastle.com

Contact Mail Address: 2000 Corporate Drive Contact Mail City,St,Zip: Canonsburg, PA 15317

Contact Mail Country: USA

Contact Type: Owner / Operator
Contact Modification Date: Not reported

Contact:

Year: 2009

Contact ID: CTTR2009HQL6QN9179YH

Contact Title: Not reported
Contact First Name: Network Operating
Contact Last Name: Center
Contact Email: Not reported

Contact Mail Address: 2000 Corporate Drive Contact Mail City,St,Zip: Canonsburg, PA 15317

Contact Mail Country: USA

Contact Type: Emergency Contact Contact Modification Date: Not reported

Facility Info:

Year: 2009

MAP FINDINGS Map ID Direction

Distance

EDR ID Number Elevation Site Database(s) **EPA ID Number**

3043 XIV FOURTEENTH STREET (Continued)

S109697070

Facility ID Description: Not reported Facility ID Type: Dun & Bradstreet Facility ID Last Modified: Not reported ID: 928340256

2009 Year:

Facility ID Description: Cellular and Other Wireless Telecommunications

Facility ID Type: **NAICS** Facility ID Last Modified: Not reported ID: 513322

2009 Year:

Facility ID Description: COMMUNICATION SERVICES, NEC

Facility ID Type: Facility ID Last Modified: Not reported 4899

Inventory:

Facility Id: FATR2009HQL6QN3137WA

Year: 2009

CVTR2009HQL6QN001YJ Chemical Inventory ID:

Acute Health Risks: True Average Daily Amount: 737.0 Average Daily Amount Code: 02

CB Record ID: Not reported Chemical Same as Last Year: Not reported Chronic Health Risk: True CAS Number: 7664939 EHS Substance: True 9/7/2010 Last Modified: Days on Site: 365

Chemical Name: Sulfuric Acid

Fire Hazard: True

Not reported Gas: Liquid: True Max Daily Amount: 737.0 Max Daily Amount Code: 02 Max Amount in Largest Container: 18.0 Mixture Form: Not reported Sudden Release of Pressure Hazard: Not reported

Pure Form: True Reactive Hazard: True

Solid: Not reported Facility Name: Not reported Contact Info: Not reported Not reported Contact Type: EMail: Not reported Not reported Phone1: Not reported Phone2: Phone3: Not reported Phone4: Not reported Phone5: Not reported

Hazardous 1 least hazardous/4 most hazardous: Not reported Flammable 1 least flammable/4 most flammable: Not reported Reactive 1 least reactive/4 very reactive: Not reported Any characteristic over/above HF and R category: Not reported

Year: 2009

Direction Distance Elevation

tion Site Database(s) EPA ID Number

3043 XIV FOURTEENTH STREET (Continued)

S109697070

EDR ID Number

Substance Amount: Not reported Units: Not reported

Storage Type: R
Storage Pressure Code: 1
Storage Temprature Code: 4
Substance Location: Batteries
Substance Last Modified: 9/7/2010

Contact:

Year: 2009

Contact ID: CTTR2009HQL6QN9180YH
Contact Title: Regulatory Compliance Manager

Contact First Name: Christine
Contact Last Name: Verre

Contact Email: christine.verre@crowncastle.com

Contact Mail Address: 2000 Corporate Drive Contact Mail City,St,Zip: Canonsburg, PA 15317

Contact Mail Country: USA

Contact Type: Owner / Operator Contact Modification Date: Not reported

Contact:

Year: 2009

Contact ID: CTTR2009HQL6QN9179YH

Contact Title: Not reported
Contact First Name: Network Operating

Contact Last Name: Center
Contact Email: Not reported

Contact Mail Address: 2000 Corporate Drive Contact Mail City,St,Zip: Canonsburg, PA 15317

Contact Mail Country: USA

Contact Type: Emergency Contact
Contact Modification Date: Not reported

Facility Info:

Year: 2009
Facility ID Description: Not reported
Facility ID Type: Dun & Bradstreet
Facility ID Last Modified: Not reported
ID: 928340256

Year: 2009

Facility ID Description: Cellular and Other Wireless Telecommunications

Facility ID Type: NAICS
Facility ID Last Modified: Not reported
ID: 513322

Year: 2009

Facility ID Description: COMMUNICATION SERVICES, NEC

Facility ID Type: SIC
Facility ID Last Modified: Not reported

ID: 4899

Inventory:

Facility Id: FATR2009HQL6QN3137WA

Year: 2009

Chemical Inventory ID: CVTR2009HQL6QN001YJ

Acute Health Risks: True

Distance Elevation

on Site Database(s) EPA ID Number

3043 XIV FOURTEENTH STREET (Continued)

Average Daily Amount:

737.0 02

Average Daily Amount Code: CB Record ID: Not reported Chemical Same as Last Year: Not reported Chronic Health Risk: True CAS Number: 7664939 EHS Substance: True Last Modified: 9/7/2010 Days on Site: 365 Chemical Name: Sulfuric Acid

Fire Hazard: True
Gas: Not reported
Liquid: True
Max Daily Amount: 737.0
Max Daily Amount Code: 02
Max Amount in Largest Container: 18.0
Mixture Form: Not reported

Mixture Form: Not reported Sudden Release of Pressure Hazard: Not reported Pure Form: True Reactive Hazard: True

Solid: Not reported Facility Name: Not reported Contact Info: Not reported Contact Type: Not reported EMail: Not reported Phone1: Not reported Phone2: Not reported Phone3: Not reported Phone4: Not reported Phone5: Not reported

Hazardous 1 least hazardous/4 most hazardous:

Flammable 1 least flammable/4 most flammable:

Reactive 1 least reactive/4 very reactive:

Any characteristic over/above H F and R category:

Not reported

Not reported

Not reported

Year: 2009
Substance Amount: Not reported
Units: Not reported
Storage Type: R

Storage Pressure Code:

Storage Temprature Code:

Substance Location:

Substance Last Modified:

9/7/2010

Contact:

Year: 2009

Contact ID: CTTR2009HQL6QN9180YH
Contact Title: Regulatory Compliance Manager

Contact First Name: Christine
Contact Last Name: Verre

Contact Email: christine.verre@crowncastle.com

Contact Mail Address: 2000 Corporate Drive Contact Mail City,St,Zip: Canonsburg, PA 15317

Contact Mail Country: USA

Contact Type: Owner / Operator Contact Modification Date: Not reported

Contact:

Year: 2009

EDR ID Number

S109697070

Direction Distance

Elevation Site Database(s) EPA ID Number

3043 XIV FOURTEENTH STREET (Continued)

S109697070

EDR ID Number

Contact ID: CTTR2009HQL6QN9179YH

Contact Title: Not reported
Contact First Name: Network Operating

Contact Last Name: Center
Contact Email: Not reported

Contact Mail Address: 2000 Corporate Drive Contact Mail City,St,Zip: Canonsburg, PA 15317

Contact Mail Country: USA

Contact Type: Emergency Contact Contact Modification Date: Not reported

Facility Info:

Year: 2009
Facility ID Description: Not reported
Facility ID Type: Dun & Bradstreet
Facility ID Last Modified: Not reported
ID: 928340256

Year: 2009

Facility ID Description: Cellular and Other Wireless Telecommunications

Facility ID Type: NAICS
Facility ID Last Modified: Not reported
ID: 513322

Year: 2009

Facility ID Description: COMMUNICATION SERVICES, NEC

Facility ID Type: SIC
Facility ID Last Modified: Not reported
ID: 4899

Inventory:

Facility Id: FATR2009HQL6QN3137WA

Year: 2009

Chemical Inventory ID: CVTR2009HQL6QN001YJ

Acute Health Risks: True
Average Daily Amount: 737.0
Average Daily Amount Code: 02

CB Record ID:

Chemical Same as Last Year:

Chronic Health Risk:

CAS Number:

CHS Substance:

Last Modified:

Days on Site:

Not reported

Not reported

True

7664939

True

9/7/2010

Chemical Name: Sulfuric Acid Fire Hazard: True

Gas: Not reported Liquid: True Max Daily Amount: 737.0 Max Daily Amount Code: 02 Max Amount in Largest Container: 18.0

Max Amount in Largest Container:

Mixture Form:

Sudden Release of Pressure Hazard:

Pure Form:

Reactive Hazard:

Solid:

Not reported

True

True

Not reported

Not reported

Solid: Not reported Facility Name: Not reported

Direction Distance

Elevation Site Database(s) EPA ID Number

3043 XIV FOURTEENTH STREET (Continued)

S109697070

EDR ID Number

Contact Info: Not reported Not reported Contact Type: Not reported EMail: Phone1: Not reported Phone2: Not reported Not reported Phone3: Phone4: Not reported Phone5: Not reported

Hazardous 1 least hazardous/4 most hazardous:

Flammable 1 least flammable/4 most flammable:

Reactive 1 least reactive/4 very reactive:

Any characteristic over/above H F and R category:

Not reported

Not reported

Not reported

Year: 2009
Substance Amount: Not reported
Units: Not reported

Storage Type: R
Storage Pressure Code: 1
Storage Temprature Code: 4
Substance Location: Batteries
Substance Last Modified: 9/7/2010

Contact:

Year: 2009

Contact ID: CTTR2009HQL6QN9180YH
Contact Title: Regulatory Compliance Manager

Contact First Name: Christine Contact Last Name: Verre

Contact Email: christine.verre@crowncastle.com

Contact Mail Address: 2000 Corporate Drive Contact Mail City,St,Zip: Canonsburg, PA 15317

Contact Mail Country: USA

Contact Type: Owner / Operator Contact Modification Date: Not reported

Contact:

Year: 2009

Contact ID: CTTR2009HQL6QN9179YH

Contact Title: Not reported
Contact First Name: Network Operating
Contact Last Name: Center

Contact Email: Not reported
Contact Mail Address: 2000 Corporate Drive
Contact Mail City,St,Zip: Canonsburg, PA 15317

Contact Mail Country: USA

Contact Type: Emergency Contact Contact Modification Date: Not reported

Reporting Year: 2008

Facility ID: FATR200826KGAY02JUDA

Facility Country: USA

Company Name: Not reported Date Submitted: Not reported Filing Type: Not reported SIC Code: Not reported NAICS Code: Not reported Dun&Bradstreet Code: Not reported Chemicals Same as Last Year: True Data Tier 2 Signed: 02/01/2009

MAP FINDINGS Map ID

Direction Distance

EDR ID Number Elevation Site Database(s) **EPA ID Number**

3043 XIV FOURTEENTH STREET (Continued)

S109697070

Dikes/Saveguard Measures: Not reported Not reported Facility Department: Facility Date Modified: 05/13/2009 State Fees Total: Not reported

Mailing Address: 2000 Corporate Drive Mailing City, St, Zip: Canonsburg, PA 15317

Mailing Country: USA

Latitude: Not reported Longitude: Not reported Lat/Long Location Desc: Not reported Not reported Lat/Long Method: Not reported Number Employees on Site: Site Coordinate Abbrvtns Sbmttd: Not reported Fire District: Not reported Notes: Not reported

Validity: This facility passed all validation checks.

Facility Info:

Year: Not reported

Facility ID Description: COMMUNICATION SERVICES, NEC

Facility ID Type: 4899 Facility ID Last Modified: 2/27/2003 ID: SIC

Year: Not reported

Facility ID Description: Cellular and Other Wireless Telecommunications

Facility ID Type: 513322 Facility ID Last Modified: 1/2/2009 **NAICS**

Not reported Year: Facility ID Description: Not reported Facility ID Type: 928340256 Facility ID Last Modified: 2/27/2003 ID: **Dun & Bradstreet**

Contact:

Year: Not reported

Contact ID: CTTR200826HXT20066GV

Contact Title: Not reported Contact First Name: **Network Operating**

Contact Last Name: Center Contact Email: Not reported

Contact Mail Address: 2000 Corporate Drive Contact Mail City, St, Zip: Canonsburg, PA 15317

Contact Mail Country: USA

Contact Type: **Emergency Contact**

Contact Modification Date: 1/2/2009

Contact:

Year: Not reported

Contact ID: CTTR200826HXYJ00AWU8 Contact Title: Regulatory Compliance Manager

Contact First Name: Christine Contact Last Name: Verre

christine.verre@crowncastle.com Contact Email:

Contact Mail Address: 2000 Corporate Drive Contact Mail City, St, Zip: Canonsburg, PA 15317

Direction Distance Elevation

evation Site Database(s) EPA ID Number

3043 XIV FOURTEENTH STREET (Continued)

S109697070

EDR ID Number

Contact Mail Country: USA

Contact Type: Owner / Operator

Contact Type: Regulatory Point of Contact

Contact Modification Date: 1/2/2009

Facility Info:

Year: Not reported

Facility ID Description: COMMUNICATION SERVICES, NEC

Facility ID Type: 4899
Facility ID Last Modified: 2/27/2003
ID: SIC

Year: Not reported

Facility ID Description: Cellular and Other Wireless Telecommunications

Facility ID Type: 513322
Facility ID Last Modified: 1/2/2009
ID: NAICS

Year: Not reported
Facility ID Description: Not reported
Facility ID Type: 928340256
Facility ID Last Modified: 2/27/2003

ID: Dun & Bradstreet

Contact:

Year: Not reported

Contact ID: CTTR200826HXT20066GV

Contact Title: Not reported
Contact First Name: Network Operating

Contact Last Name: Center
Contact Email: Not reported

Contact Mail Address: 2000 Corporate Drive Contact Mail City,St,Zip: Canonsburg, PA 15317

Contact Mail Country: USA

Contact Type: Emergency Contact

Contact Modification Date: 1/2/2009

Contact:

Year: Not reported

Contact ID: CTTR200826HXYJ00AWU8
Contact Title: Regulatory Compliance Manager

Contact First Name: Christine Contact Last Name: Verre

Contact Email: christine.verre@crowncastle.com

Contact Mail Address: 2000 Corporate Drive Contact Mail City,St,Zip: Canonsburg, PA 15317

Contact Mail Country: USA

Contact Type: Owner / Operator

Contact Type: Regulatory Point of Contact

Contact Modification Date: 1/2/2009

Facility Info:

Year: Not reported

Facility ID Description: COMMUNICATION SERVICES, NEC

Facility ID Type: 4899
Facility ID Last Modified: 2/27/2003
ID: SIC

Direction Distance Elevation

EDR ID Number tion Site Database(s) EPA ID Number

3043 XIV FOURTEENTH STREET (Continued)

S109697070

Year: Not reported

Facility ID Description: Cellular and Other Wireless Telecommunications

Facility ID Type: 513322
Facility ID Last Modified: 1/2/2009
ID: NAICS

Year: Not reported
Facility ID Description: Not reported
Facility ID Type: 928340256
Facility ID Last Modified: 2/27/2003
ID: Dun & Bradstreet

Contact:

Year: Not reported

Contact ID: CTTR200826HXT20066GV

Contact Title: Not reported
Contact First Name: Network Operating

Contact Last Name: Center
Contact Email: Not reported
Contact Mail Address: 2000 Corpora

Contact Mail Address: 2000 Corporate Drive Contact Mail City,St,Zip: Canonsburg, PA 15317

Contact Mail Country: USA

Contact Type: Emergency Contact

Contact Modification Date: 1/2/2009

Contact:

Year: Not reported

Contact ID: CTTR200826HXYJ00AWU8
Contact Title: Regulatory Compliance Manager

Contact First Name: Christine Contact Last Name: Verre

Contact Email: christine.verre@crowncastle.com

Contact Mail Address: 2000 Corporate Drive Contact Mail City,St,Zip: Canonsburg, PA 15317

Contact Mail Country: USA

Contact Type: Owner / Operator

Contact Type: Regulatory Point of Contact

Contact Modification Date: 1/2/2009

Facility Info:

Year: Not reported

Facility ID Description: COMMUNICATION SERVICES, NEC

Facility ID Type: 4899
Facility ID Last Modified: 2/27/2003
ID: SIC

Year: Not reported

Facility ID Description: Cellular and Other Wireless Telecommunications

Facility ID Type: 513322
Facility ID Last Modified: 1/2/2009
ID: NAICS

Year: Not reported
Facility ID Description: Not reported
Facility ID Type: 928340256
Facility ID Last Modified: 2/27/2003
ID: Dun & Bradstreet

Direction Distance Elevation

n Site Database(s) EPA ID Number

3043 XIV FOURTEENTH STREET (Continued)

S109697070

EDR ID Number

Contact:

Year: Not reported

Contact ID: CTTR200826HXT20066GV

Contact Title: Not reported
Contact First Name: Network Operating

Contact Last Name: Center
Contact Email: Not reported

Contact Mail Address: 2000 Corporate Drive Contact Mail City,St,Zip: Canonsburg, PA 15317

Contact Mail Country: USA

Contact Type: Emergency Contact

Contact Modification Date: 1/2/2009

Contact:

Year: Not reported

Contact ID: CTTR200826HXYJ00AWU8
Contact Title: Regulatory Compliance Manager

Contact First Name: Christine
Contact Last Name: Verre

Contact Email: christine.verre@crowncastle.com

Contact Mail Address: 2000 Corporate Drive
Contact Mail City,St,Zip: Canonsburg, PA 15317
Contact Mail Country: USA

Contact Type: Owner / Operator

Contact Type: Regulatory Point of Contact

Contact Modification Date: 1/2/2009

Facility Info:

Year: Not reported

Facility ID Description: COMMUNICATION SERVICES, NEC

Facility ID Type: 4899
Facility ID Last Modified: 2/27/2003
ID: SIC

Year: Not reported

Facility ID Description: Cellular and Other Wireless Telecommunications

Facility ID Type: 513322
Facility ID Last Modified: 1/2/2009
ID: NAICS

Year: Not reported
Facility ID Description: Not reported
Facility ID Type: 928340256
Facility ID Last Modified: 2/27/2003
ID: Dun & Bradstreet

J:

Contact:
Year: Not reported

Contact ID: CTTR200826HXT20066GV

Contact Title: Not reported
Contact First Name: Network Operating

Contact Last Name: Center
Contact Email: Not reported

Contact Mail Address: 2000 Corporate Drive Contact Mail City,St,Zip: Canonsburg, PA 15317

Contact Mail Country: USA

Contact Type: Emergency Contact

Direction Distance

Elevation Site Database(s) EPA ID Number

3043 XIV FOURTEENTH STREET (Continued)

S109697070

EDR ID Number

Contact Modification Date: 1/2/2009

Contact:

Year: Not reported

Contact ID: CTTR200826HXYJ00AWU8
Contact Title: Regulatory Compliance Manager

Contact First Name: Christine Contact Last Name: Verre

Contact Email: christine.verre@crowncastle.com

Contact Mail Address: 2000 Corporate Drive
Contact Mail City,St,Zip: Canonsburg, PA 15317
Contact Mail Country: USA

Contact Type: Owner / Operator

Contact Type: Regulatory Point of Contact

Contact Modification Date: 1/2/2009

Facility Info:

Year: Not reported

Facility ID Description: COMMUNICATION SERVICES, NEC

Facility ID Type: 4899
Facility ID Last Modified: 2/27/2003
ID: SIC

Year: Not reported

Facility ID Description: Cellular and Other Wireless Telecommunications

Facility ID Type: 513322
Facility ID Last Modified: 1/2/2009
ID: NAICS

Year: Not reported Facility ID Description: Not reported Facility ID Type: 928340256 Facility ID Last Modified: 2/27/2003

ID: Dun & Bradstreet

Contact:

Year: Not reported

Contact ID: CTTR200826HXT20066GV

Contact Title: Not reported
Contact First Name: Network Operating

Contact Last Name: Center
Contact Email: Not reported

Contact Mail Address: 2000 Corporate Drive Contact Mail City,St,Zip: Canonsburg, PA 15317

Contact Mail Country: USA

Contact Type: Emergency Contact

Contact Modification Date: 1/2/2009

Contact:

Year: Not reported

Contact ID: CTTR200826HXYJ00AWU8
Contact Title: Regulatory Compliance Manager

Contact First Name: Christine
Contact Last Name: Verre

Contact Email: christine.verre@crowncastle.com

Contact Mail Address: 2000 Corporate Drive Contact Mail City,St,Zip: Canonsburg, PA 15317

Contact Mail Country: USA

Distance

Elevation Site Database(s) EPA ID Number

3043 XIV FOURTEENTH STREET (Continued)

Owner / Operator

Contact Type: Regulatory Point of Contact

Contact Modification Date: 1/2/2009

Facility Info:

Contact Type:

Year: Not reported

Facility ID Description: COMMUNICATION SERVICES, NEC

Facility ID Type: 4899
Facility ID Last Modified: 2/27/2003
ID: SIC

Year: Not reported

Facility ID Description: Cellular and Other Wireless Telecommunications

Facility ID Type: 513322
Facility ID Last Modified: 1/2/2009
ID: NAICS

Year: Not reported
Facility ID Description: Not reported
Facility ID Type: 928340256
Facility ID Last Modified: 2/27/2003
ID: Dun & Bradstreet

Contact:

Year: Not reported

Contact ID: CTTR200826HXT20066GV

Contact Title: Not reported
Contact First Name: Network Operating

Contact Last Name: Center
Contact Email: Not reported

Contact Mail Address: 2000 Corporate Drive Contact Mail City,St,Zip: Canonsburg, PA 15317

Contact Mail Country: USA

Contact Type: Emergency Contact

Contact Modification Date: 1/2/2009

Contact:

Year: Not reported

Contact ID: CTTR200826HXYJ00AWU8
Contact Title: Regulatory Compliance Manager

Contact First Name: Christine Contact Last Name: Verre

Contact Email: christine.verre@crowncastle.com

Contact Mail Address: 2000 Corporate Drive Contact Mail City,St,Zip: Canonsburg, PA 15317

Contact Mail Country: USA

Contact Type: Owner / Operator

Contact Type: Regulatory Point of Contact

Contact Modification Date: 1/2/2009

EDR ID Number

S109697070

Direction Distance

Elevation Site Database(s) EPA ID Number

94 MCDONALD PROPERTY GA NON-HSI 1000503458 SSE 590 NORTH AVE NW UST N/A

1/2-1 ATLANTA, GA 30318 Financial Assurance

0.914 mi. 4828 ft.

Relative: NON HSI:

Lower Latitude: 33.76958

Actual: Ground Water Pathway Score: 14.07
968 ft. On-Site Pathway Score: 19.26
Report Date: 09/01/1999

Additional Info: Not reported Contamination: Not reported

Facility:

Facility Id: 600859
Facility Status: Closed
Facility Type: Commercial
District: PIRT 5
Contact Id: 7180

Owner Name: ESTATE OF MORRIS MCDONALD
Owner Address: 990 HAMMOND DRIVE SUITE 650

Owner City: ATLANTA
Owner State: GA
Owner Zip: 30328

Owner City,St,Zip: ATLANTA, GA 30328

Owner Telephone: 770-393-2100

Tanks:

Tank ID:

Status: Upgrade Repair Not Marked

Status Date: Not reported

Tank ID:

Status: Removed From Ground

Status Date: 06/01/1997

Tank ID: 1

Status: Installed Status Date: 03/14/1971

 Tank ID:
 1

 Product1:
 Gas

 Material:
 Bare Steel

 Capacity:
 1000

Pipe Material: Galvanized Steel
Pipe Type: Not Marked
Overfill Protection: Not reported
Overfill Installed: Not reported
Tank Exempt From Spill: Not reported
Date Spill Device Installed: Not reported

GA Financial Assurance 1:

Region: 1 Facility ID: 600859

Financial Responsiblity: G.U.S.T. Trust Fund

EDR ID Number

MAP FINDINGS Map ID

Direction Distance

EDR ID Number Elevation Site Database(s) **EPA ID Number**

95 LEASED VEHICLES CO INC **GA NON-HSI** U001478349 SSE **576 NORTHSIDE DR NW** LUST N/A

ATLANTA, GA 30318 **UST** 1/2-1 **BROWNFIELDS** 0.917 mi. **Financial Assurance**

4841 ft. NON HSI: Relative:

33.79000 Lower Latitude: 84.405000 Longitude: Actual: 8.13 Ground Water Pathway Score: 974 ft.

On-Site Pathway Score: 0.00 Report Date: 06/05/2005 Additional Info: Not reported vinyl chloride Contamination:

LUST:

Facility ID: 00600584

Leak ID:

Description: Confirmed Release Cleanup Status: NFA - No Further Action

Date Received: 10/30/1996 Project Officer: Li, Yonghong June

Facility ID: 00600584

Leak ID:

Suspected Release Description: NFA - No Further Action Cleanup Status:

Date Received: 09/06/1996 Project Officer: Li, Yonghong June

Facility ID: 00600584

Leak ID: 2

Description: Confirmed Release Cleanup Status: NFA - No Further Action

Date Received: 03/18/1997 Project Officer: Li, Yonghong June

Facility:

Facility Id: 600584 Facility Status: Closed Facility Type: Commercial District: PIRT 5 Contact Id: 6816

Owner Name: VICTORIA SCHAUER 6406 DEERINGS LN Owner Address: **NORCROSS** Owner City:

Owner State: GΑ Owner Zip: 30092

NORCROSS, GA 30092 Owner City, St, Zip:

Owner Telephone: Not reported

Tanks:

Tank ID: D1

Status: Removed From Ground Date Unknown

Status Date: Not reported

Tank ID:

Status: **Upgrade Repair Not Marked**

Status Date: Not reported

Direction Distance

Elevation Site Database(s) EPA ID Number

LEASED VEHICLES CO INC (Continued)

U001478349

EDR ID Number

 Tank ID:
 D1

 Status:
 Installed

 Status Date:
 05/12/1963

Tank ID: D1
Product1: Diesel
Material: Bare Steel
Capacity: 10000
Pipe Material: Unknown

Pipe Type: Suction: Valve At The Tank

Overfill Protection:
Overfill Installed:
Tank Exempt From Spill:
Date Spill Device Installed:
Not reported
Not reported
Not reported

Tank ID: D2

Status: Removed From Ground Date Unknown

Status Date: Not reported

Tank ID: D2

Status: Upgrade Repair Not Marked

Status Date: Not reported

 Tank ID:
 D2

 Status:
 Installed

 Status Date:
 05/12/1963

Tank ID: D2
Product1: Diesel
Material: Bare Steel
Capacity: 10000
Pipe Material: Unknown

Pipe Type: Suction: Valve At The Tank

Overfill Protection:

Overfill Installed:

Tank Exempt From Spill:

Date Spill Device Installed:

Not reported

Not reported

Not reported

Not reported

Tank ID: G1

Status: Removed From Ground Date Unknown

Status Date: Not reported

Tank ID: G1

Status: Upgrade Repair Not Marked

Status Date: Not reported

 Tank ID:
 G1

 Status:
 Installed

 Status Date:
 05/12/1963

Tank ID: G1
Product1: Gas
Material: Bare Steel
Capacity: 10000
Pipe Material: Unknown

Pipe Type: Suction: Valve At The Tank

Overfill Protection: Not reported

MAP FINDINGS Map ID

Direction Distance

EDR ID Number Elevation Site Database(s) **EPA ID Number**

LEASED VEHICLES CO INC (Continued)

U001478349

Overfill Installed: Not reported Tank Exempt From Spill: Not reported Date Spill Device Installed: Not reported

Tank ID: OIL5

Status: **Upgrade Repair Not Marked**

Not reported Status Date:

Tank ID: OIL5

Status: **Removed From Ground**

Status Date: 07/12/1996

Tank ID: OIL5 Status: Installed 05/12/1963 Status Date:

Tank ID: OIL5 Product1: Used Oil Material: Bare Steel 550 Capacity: Pipe Material: Unknown

Suction: Valve At The Tank Pipe Type:

Overfill Protection: Yes Overfill Installed: Not reported Tank Exempt From Spill: Yes Date Spill Device Installed: Not reported

Tank ID:

Upgrade Repair Not Marked Status:

Not reported Status Date:

Tank ID: OIL6

Status: **Removed From Ground**

Status Date: 07/12/1996

Tank ID: OIL6 Status: Installed Status Date: 05/12/1963

OIL6 Tank ID: Product1: Used Oil Material: Bare Steel Capacity: 3000 Pipe Material: Unknown Pipe Type: **Gravity Fed** Overfill Protection: Yes

Overfill Installed: Not reported

Tank Exempt From Spill: Yes

Date Spill Device Installed: Not reported

BROWNFIELD:

2.39 Acreage: Residential Risk: Restricted: Not-Restricted

RRS Code: Status: N-HSI

MAP FINDINGS Map ID

Direction Distance

EDR ID Number Elevation Site Database(s) **EPA ID Number**

LEASED VEHICLES CO INC (Continued)

U001478349

Date PPCAP Approved: Not reported Date PPCSR Approved: 06/17/2005

GA Financial Assurance 1:

Region:

Facility ID: 600584

Financial Responsiblity: G.U.S.T. Trust Fund

GA NON-HSI S104819477 96 **VINTAGE MILL WORKS** N/A

North 670 TRABERT AVE.

1/2-1 ATLANTA, GA 30318

0.917 mi. 4843 ft.

NON HSI: Relative:

Latitude: Not reported Lower Longitude: Not reported

Actual: Ground Water Pathway Score: 3.25

928 ft. On-Site Pathway Score: 0

Report Date: Not reported Additional Info: Not reported Contamination: tetrachloroethene

97 **CUSTER MAYO PROPERTY GA NON-HSI** S103439787 NW

1275 ELLSWORTH INDUSTRIAL DR. N/A

1/2-1 ATLANTA, GA 30318

0.921 mi. 4863 ft.

NON HSI: Relative:

Lower Latitude: Not reported Not reported Longitude:

Actual: Ground Water Pathway Score: 3.2 933 ft. On-Site Pathway Score: 13.3

> Report Date: Not reported Additional Info: Not reported Contamination: carbon disulfide

U98 GA NON-HSI S107601764 I. SCHNEID, INC. NNW **BROWNFIELDS** 1429 FAIRMOUNT AVE. NW N/A

1/2-1 ATLANTA, GA 30318

0.976 mi.

Site 1 of 2 in cluster U 5153 ft.

NON HSI: Relative:

Latitude: Not reported Lower Longitude: Not reported

Actual: Ground Water Pathway Score: 6.5 881 ft. On-Site Pathway Score: 10.7

Report Date: Not reported Additional Info: Not reported Contamination: Not reported

Direction Distance

EDR ID Number Elevation Site **EPA ID Number** Database(s)

I. SCHNEID, INC. (Continued)

S107601764

BROWNFIELD:

Acreage: 4.75

Risk: To be Determined Restricted: To be Determined RRS Code: Not reported Status: HSI

Date PPCAP Approved: 07/05/2005 Date PPCSR Approved: Not reported

U99 I. SCHNEID FACILITY SHWS S105964692 N/A

NNW **1429 FAIRMONT AVENUE** 1/2-1 ATLANTA, GA 30318

0.976 mi.

5153 ft. Site 2 of 2 in cluster U

SHWS: Relative:

Facility Id: 10753 Lower

Regulated Substances(RS): 1,1,1-Trichloroethane-GW/Soil; 1,2-Dichlorobenzene-GW/Soil;

Actual: 2,4-Dichlorophenoxyacetic acid, salts and esters-GW; 881 ft. Acenaphthene-GW/Soil; Benzene-GW; Chloroethane-GW; Cis-1.2-Dichloroethene-GW: Ethylbenzene-GW/Soil:

p-Dichlorobenzene-GW/Soil; Silvex-GW; Xylenes-GW/Soil;

1,1-Dichloroethane-GW; 2,4-Dichlorophenol-GW; 2-Chlorophenol-GW; Acetone-GW; Chlorobenzene-GW/Soil; Chloroform-GW; Dichloromethane-GW;

Naphthalene-Soil; Pentachlorophenol-GW; Toluene-GW

RS Released/Threats to Health Env: This site has a known release of Naphthalene in soil at levels

> exceeding the reportable quantity. This site has unlimited access. The nearest resident individual is between 301 and 1000 feet from the area

affected by the release.

Status of Cleanup Activities: Cleanup activities are being conducted for source materials, soil, and

groundwater.

GA EPD Dir Determination Re Correction Action: The Director has determined that this site requires corrective action.

Owner Name: English Asset Holding, LLC

3200 Cobb Galleria Pkwy, Suite 150 Owner Address:

Owner City, St, Zip: Atlanta, GA 30339 Last Known Property Owner NAME B: Not reported Last Known Property Owner ADDRESS B: Not reported Not reported Last Known Property Owner CITY B: Last Known Property Owner STATE B: Not reported Last Known Property Owner ZIP B: Not reported Last Known Property Owner NAME C: Not reported Last Known Property Owner ADDRESS C: Not reported Last Known Property Owner CITY C: Not reported Last Known Property Owner STATE C: Not reported Last Known Property Owner ZIP C: Not reported Latitude: 33 47' 34 " N Longitude: 84 25 ' 19 " W

MAP FINDINGS Map ID

Direction Distance

Elevation Site Database(s) **EPA ID Number**

100 **OVERNIGHT TRANSPORTATION GA NON-HSI** S104548587 NW 1339 ELLSWORTH INDUSTRIAL **SPILLS** N/A

Not reported

ATLANTA, GA 1/2-1

0.977 mi. 5158 ft.

NON HSI: Relative:

33.79194 Lower Latitude:

84.425833 Longitude: Ground Water Pathway Score: 8.13

Actual: 902 ft. On-Site Pathway Score: Deferred Report Date: 07/08/2008

Additional Info:

Contamination: Lead

SPILLS:

CTS Number: Not reported

Spill Number: 02 UN Number: Not reported UN Number2: Not reported Report Number: Not reported Report Date: Not reported Report Time: Not reported Spill Date: 01/06/2000 Spill Time: Not reported Incident Type: Not reported Material Involved: unknown Quantity: Not reported Not reported Phase: Radioactive: Not reported Waterway Impctd: storm drains Not reported Evacuation: Caller: Not reported Organization: Not reported

Org Phone: Not reported Primary Concern: Not reported Associate Name: Not reported Not reported Investigation Date: Resolved: Not reported Closure Date: Not reported Not reported Ten Days Follow Up: Transferred Record: Not reported Not reported **Emergency Units:**

RP Address: Not reported RP Phone: Not reported RP City: Not reported

Not reported

Not reported

Responsible Prty:

RP Contact:

Action Code: Not reported **Division Duty Officer** Action:

Not reported Investigator: **EOC Operator:** Not reported

Time EOC Notifd: Not reported Time Dispatched: Not reported Complaint Code: Not reported Complaint ID: Not reported **Cmplaint Referred:** Not reported Report Sum: Not reported At: Not reported **EDR ID Number**

Distance Elevation

on Site Database(s) EPA ID Number

OVERNIGHT TRANSPORTATION (Continued)

S104548587

EDR ID Number

DDO: Not reported Date Recieved: Not reported Referred: Not reported Substance: Not reported Location: Not reported Not reported Source: Not reported Details: Additional Info: Not reported Not reported Incident Type: Incident: Not reported

CTS Number: Not reported

Spill Number: 02

UN Number: Not reported UN Number2: Not reported Report Number: Not reported Not reported Report Date: Report Time: Not reported Spill Date: 01/06/2000 Spill Time: Not reported Incident Type: Not reported Material Involved: unknown Not reported Quantity: Phase: Not reported Radioactive: Not reported Waterway Impctd: storm drains Evacuation: Not reported Caller: Not reported Organization: Not reported Org Phone: Not reported Not reported Primary Concern: Associate Name: Not reported Investigation Date: Not reported Resolved: Not reported Not reported Closure Date: Not reported Ten Days Follow Up: Transferred Record: Not reported **Emergency Units:** Not reported Responsible Prty: Not reported RP Contact: Not reported RP Address: Not reported RP Phone: Not reported

Action Code: Not reported
Action: Division Duty Officer
Investigator: Not reported

Not reported

RP City:

EOC Operator: Not reported Time EOC Notifd: Not reported Time Dispatched: Not reported Complaint Code: Not reported Not reported Complaint ID: **Cmplaint Referred:** Not reported Report Sum: Not reported At: Not reported DDO: Not reported Date Recieved: Not reported Referred: Not reported Map ID MAP FINDINGS Direction

Distance Elevation Site

Site Databa

EDR ID Number Database(s) EPA ID Number

OVERNIGHT TRANSPORTATION (Continued)

Substance: Not reported Location: Not reported Source: Not reported Details: Not reported Additional Info: Not reported Incident Type: Not reported Incident: Not reported

S104548587

Count: 13 records. ORPHAN SUMMARY

City	EDR ID	Site Name	Site Address	Zip	Database(s)
ATLANTA	S105872129		10TH ST. PROPERTY @ PIEDMONT	30309	GA NON-HSI
ATLANTA	S109822516	NATIONAL SMELTING AND REFINING	400 & 430 BISHOP STREET	30318	SHWS
ATLANTA	S109822508	WOODALL CREEK SITE	1400 BLOCK OF ELLSWORTH INDUST	30318	SHWS
ATLANTA	S108895498	BROCK CONSTRUCTION COMPANY INERT L	BROOKHAVEN VILLAGE PHASE II SU	*	SWF/LF
ATLANTA	S108118607	ELLSWORTH INDUSTRIAL DRIVE TRACT	ELLSWORTH INDUSTRIAL DRIVE	30318	GA NON-HSI
ATLANTA	S110819943	MARIETTA/FOUNDRY STREET PROPERTIES	GWCC GREEN LOTS	30318	GA NON-HSI
ATLANTA	S108310385	WHITE PROVISION	1168, 1170 HOWELL MILL ROAD	30318	GA NON-HSI
ATLANTA	S112834563	1071 HOWELL MILL ROAD	1071 HOWELL MILL RD.		VCP, BROWNFIELDS
ATLANTA	U004117177	FORMER RACETRAC GAS STATION	1849 HOWELL MILL RD & I-75	30318	LUST, UST, Financial Assurance
ATLANTA	S106678168	CARGILL INCORPORATED	1263 LOVELESS AVE. (SAME AS 76	30318	GA NON-HSI
ATLANTA	S106117650	CSX TILFORD YARD	2082 MARIETTA RAOD, NW	30318	GA NON-HSI
ATLANTA	S110144496		NORTHSIDE DR & JOHN ST		VCP
ATLANTA	S117361595	COMMERCIAL PROPERTY	1100/1104 NORTHSIDE DRIVE	30318	GA NON-HSI

To maintain currency of the following federal and state databases, EDR contacts the appropriate governmental agency on a monthly or quarterly basis, as required.

Number of Days to Update: Provides confirmation that EDR is reporting records that have been updated within 90 days from the date the government agency made the information available to the public.

STANDARD ENVIRONMENTAL RECORDS

Federal NPL site list

NPL: National Priority List

National Priorities List (Superfund). The NPL is a subset of CERCLIS and identifies over 1,200 sites for priority cleanup under the Superfund Program. NPL sites may encompass relatively large areas. As such, EDR provides polygon coverage for over 1,000 NPL site boundaries produced by EPA's Environmental Photographic Interpretation Center (EPIC) and regional EPA offices.

Date of Government Version: 03/26/2015 Source: EPA
Date Data Arrived at EDR: 04/08/2015 Telephone: N/A

Date Made Active in Reports: 06/22/2015 Last EDR Contact: 07/09/2015

Number of Days to Update: 75 Next Scheduled EDR Contact: 10/19/2015
Data Release Frequency: Quarterly

NPL Site Boundaries

Sources

EPA's Environmental Photographic Interpretation Center (EPIC)

Telephone: 202-564-7333

EPA Region 1 EPA Region 6

Telephone 617-918-1143 Telephone: 214-655-6659

EPA Region 3 EPA Region 7

Telephone 215-814-5418 Telephone: 913-551-7247

EPA Region 4 EPA Region 8

Telephone 404-562-8033 Telephone: 303-312-6774

EPA Region 5 EPA Region 9

Telephone 312-886-6686 Telephone: 415-947-4246

EPA Region 10

Telephone 206-553-8665

Proposed NPL: Proposed National Priority List Sites

A site that has been proposed for listing on the National Priorities List through the issuance of a proposed rule in the Federal Register. EPA then accepts public comments on the site, responds to the comments, and places on the NPL those sites that continue to meet the requirements for listing.

Date of Government Version: 03/26/2015 Source: EPA
Date Data Arrived at EDR: 04/08/2015 Telephone: N/A

Number of Days to Update: 75 Next Scheduled EDR Contact: 10/19/2015
Data Release Frequency: Quarterly

NPL LIENS: Federal Superfund Liens

Federal Superfund Liens. Under the authority granted the USEPA by CERCLA of 1980, the USEPA has the authority to file liens against real property in order to recover remedial action expenditures or when the property owner received notification of potential liability. USEPA compiles a listing of filed notices of Superfund Liens.

Date of Government Version: 10/15/1991 Date Data Arrived at EDR: 02/02/1994 Date Made Active in Reports: 03/30/1994

Number of Days to Update: 56

Source: EPA Telephone: 202-564-4267 Last EDR Contact: 08/15/2011

Next Scheduled EDR Contact: 11/28/2011 Data Release Frequency: No Update Planned

Federal Delisted NPL site list

Delisted NPL: National Priority List Deletions

The National Oil and Hazardous Substances Pollution Contingency Plan (NCP) establishes the criteria that the EPA uses to delete sites from the NPL. In accordance with 40 CFR 300.425.(e), sites may be deleted from the NPL where no further response is appropriate.

Date of Government Version: 03/26/2015 Date Data Arrived at EDR: 04/08/2015 Date Made Active in Reports: 06/22/2015

Number of Days to Update: 75

Source: EPA Telephone: N/A

Last EDR Contact: 07/09/2015

Next Scheduled EDR Contact: 10/19/2015 Data Release Frequency: Quarterly

Federal CERCLIS list

CERCLIS: Comprehensive Environmental Response, Compensation, and Liability Information System

CERCLIS contains data on potentially hazardous waste sites that have been reported to the USEPA by states, municipalities, private companies and private persons, pursuant to Section 103 of the Comprehensive Environmental Response, Compensation, and Liability Act (CERCLA). CERCLIS contains sites which are either proposed to or on the National Priorities List (NPL) and sites which are in the screening and assessment phase for possible inclusion on the NPL.

Date of Government Version: 10/25/2013 Date Data Arrived at EDR: 11/11/2013 Date Made Active in Reports: 02/13/2014

Number of Days to Update: 94

Source: EPA

Telephone: 703-412-9810 Last EDR Contact: 05/29/2015

Next Scheduled EDR Contact: 09/07/2015 Data Release Frequency: Quarterly

FEDERAL FACILITY: Federal Facility Site Information listing

A listing of National Priority List (NPL) and Base Realignment and Closure (BRAC) sites found in the Comprehensive Environmental Response, Compensation and Liability Information System (CERCLIS) Database where EPA Federal Facilities Restoration and Reuse Office is involved in cleanup activities.

Date of Government Version: 03/26/2015 Date Data Arrived at EDR: 04/08/2015 Date Made Active in Reports: 06/11/2015

Number of Days to Update: 64

Source: Environmental Protection Agency

Telephone: 703-603-8704 Last EDR Contact: 07/10/2015

Next Scheduled EDR Contact: 10/19/2015 Data Release Frequency: Varies

Federal CERCLIS NFRAP site List

CERCLIS-NFRAP: CERCLIS No Further Remedial Action Planned

Archived sites are sites that have been removed and archived from the inventory of CERCLIS sites. Archived status indicates that, to the best of EPA's knowledge, assessment at a site has been completed and that EPA has determined no further steps will be taken to list this site on the National Priorities List (NPL), unless information indicates this decision was not appropriate or other considerations require a recommendation for listing at a later time. This decision does not necessarily mean that there is no hazard associated with a given site; it only means that, based upon available information, the location is not judged to be a potential NPL site.

Date of Government Version: 10/25/2013 Date Data Arrived at EDR: 11/11/2013 Date Made Active in Reports: 02/13/2014

Number of Days to Update: 94

Source: EPA Telephone: 703-412-9810

Last EDR Contact: 05/29/2015

Next Scheduled EDR Contact: 09/07/2015 Data Release Frequency: Quarterly

Federal RCRA CORRACTS facilities list

CORRACTS: Corrective Action Report

CORRACTS identifies hazardous waste handlers with RCRA corrective action activity.

Date of Government Version: 03/10/2015 Date Data Arrived at EDR: 03/31/2015 Date Made Active in Reports: 06/11/2015

Number of Days to Update: 72

Source: EPA

Telephone: 800-424-9346 Last EDR Contact: 06/26/2015

Next Scheduled EDR Contact: 10/12/2015 Data Release Frequency: Quarterly

Federal RCRA non-CORRACTS TSD facilities list

RCRA-TSDF: RCRA - Treatment, Storage and Disposal

RCRAInfo is EPA's comprehensive information system, providing access to data supporting the Resource Conservation and Recovery Act (RCRA) of 1976 and the Hazardous and Solid Waste Amendments (HSWA) of 1984. The database includes selective information on sites which generate, transport, store, treat and/or dispose of hazardous waste as defined by the Resource Conservation and Recovery Act (RCRA). Transporters are individuals or entities that move hazardous waste from the generator offsite to a facility that can recycle, treat, store, or dispose of the waste. TSDFs treat, store, or dispose of the waste.

Date of Government Version: 03/10/2015 Date Data Arrived at EDR: 03/31/2015 Date Made Active in Reports: 06/11/2015

Number of Days to Update: 72

Source: Environmental Protection Agency

Telephone: (404) 562-8651 Last EDR Contact: 06/26/2015

Next Scheduled EDR Contact: 10/12/2015 Data Release Frequency: Quarterly

Federal RCRA generators list

RCRA-LQG: RCRA - Large Quantity Generators

RCRAInfo is EPA's comprehensive information system, providing access to data supporting the Resource Conservation and Recovery Act (RCRA) of 1976 and the Hazardous and Solid Waste Amendments (HSWA) of 1984. The database includes selective information on sites which generate, transport, store, treat and/or dispose of hazardous waste as defined by the Resource Conservation and Recovery Act (RCRA). Large quantity generators (LQGs) generate over 1,000 kilograms (kg) of hazardous waste, or over 1 kg of acutely hazardous waste per month.

Date of Government Version: 03/10/2015 Date Data Arrived at EDR: 03/31/2015 Date Made Active in Reports: 06/11/2015

Number of Days to Update: 72

Source: Environmental Protection Agency

Telephone: (404) 562-8651 Last EDR Contact: 06/26/2015

Next Scheduled EDR Contact: 10/12/2015 Data Release Frequency: Quarterly

RCRA-SQG: RCRA - Small Quantity Generators

RCRAInfo is EPA's comprehensive information system, providing access to data supporting the Resource Conservation and Recovery Act (RCRA) of 1976 and the Hazardous and Solid Waste Amendments (HSWA) of 1984. The database includes selective information on sites which generate, transport, store, treat and/or dispose of hazardous waste as defined by the Resource Conservation and Recovery Act (RCRA). Small quantity generators (SQGs) generate between 100 kg and 1,000 kg of hazardous waste per month.

Date of Government Version: 03/10/2015 Date Data Arrived at EDR: 03/31/2015 Date Made Active in Reports: 06/11/2015

Number of Days to Update: 72

Source: Environmental Protection Agency

Telephone: (404) 562-8651 Last EDR Contact: 06/26/2015

Next Scheduled EDR Contact: 10/12/2015 Data Release Frequency: Quarterly

RCRA-CESQG: RCRA - Conditionally Exempt Small Quantity Generators

RCRAInfo is EPA's comprehensive information system, providing access to data supporting the Resource Conservation and Recovery Act (RCRA) of 1976 and the Hazardous and Solid Waste Amendments (HSWA) of 1984. The database includes selective information on sites which generate, transport, store, treat and/or dispose of hazardous waste as defined by the Resource Conservation and Recovery Act (RCRA). Conditionally exempt small quantity generators (CESQGs) generate less than 100 kg of hazardous waste, or less than 1 kg of acutely hazardous waste per month.

Date of Government Version: 03/10/2015 Date Data Arrived at EDR: 03/31/2015 Date Made Active in Reports: 06/11/2015

Number of Days to Update: 72

Source: Environmental Protection Agency

Telephone: (404) 562-8651 Last EDR Contact: 06/26/2015

Next Scheduled EDR Contact: 10/12/2015 Data Release Frequency: Varies

Federal institutional controls / engineering controls registries

US ENG CONTROLS: Engineering Controls Sites List

A listing of sites with engineering controls in place. Engineering controls include various forms of caps, building foundations, liners, and treatment methods to create pathway elimination for regulated substances to enter environmental media or effect human health.

Date of Government Version: 03/16/2015 Date Data Arrived at EDR: 03/17/2015 Date Made Active in Reports: 06/02/2015

Number of Days to Update: 77

Source: Environmental Protection Agency

Telephone: 703-603-0695 Last EDR Contact: 06/01/2015

Next Scheduled EDR Contact: 09/14/2015 Data Release Frequency: Varies

US INST CONTROL: Sites with Institutional Controls

A listing of sites with institutional controls in place. Institutional controls include administrative measures, such as groundwater use restrictions, construction restrictions, property use restrictions, and post remediation care requirements intended to prevent exposure to contaminants remaining on site. Deed restrictions are generally required as part of the institutional controls.

Date of Government Version: 03/16/2015 Date Data Arrived at EDR: 03/17/2015 Date Made Active in Reports: 06/02/2015

Number of Days to Update: 77

Source: Environmental Protection Agency

Telephone: 703-603-0695 Last EDR Contact: 06/01/2015

Next Scheduled EDR Contact: 09/14/2015

Data Release Frequency: Varies

LUCIS: Land Use Control Information System

LUCIS contains records of land use control information pertaining to the former Navy Base Realignment and Closure properties.

Date of Government Version: 05/28/2015 Date Data Arrived at EDR: 05/29/2015 Date Made Active in Reports: 06/11/2015

Number of Days to Update: 13

Source: Department of the Navy Telephone: 843-820-7326 Last EDR Contact: 05/18/2015

Next Scheduled EDR Contact: 08/31/2015 Data Release Frequency: Varies

Federal ERNS list

ERNS: Emergency Response Notification System

Emergency Response Notification System. ERNS records and stores information on reported releases of oil and hazardous substances.

Date of Government Version: 03/30/2015 Date Data Arrived at EDR: 03/31/2015 Date Made Active in Reports: 06/02/2015

Number of Days to Update: 63

Source: National Response Center, United States Coast Guard

Telephone: 202-267-2180 Last EDR Contact: 06/26/2015

Next Scheduled EDR Contact: 10/12/2015 Data Release Frequency: Annually

State- and tribal - equivalent CERCLIS

SHWS: Hazardous Site Inventory

State Hazardous Waste Sites. State hazardous waste site records are the states' equivalent to CERCLIS. These sites may or may not already be listed on the federal CERCLIS list. Priority sites planned for cleanup using state funds (state equivalent of Superfund) are identified along with sites where cleanup will be paid for by potentially responsible parties. Available information varies by state.

Date of Government Version: 07/01/2014 Date Data Arrived at EDR: 07/11/2014 Date Made Active in Reports: 08/01/2014

Number of Days to Update: 21

Source: Department of Environmental Protection

Telephone: 404-657-8600 Last EDR Contact: 06/24/2015

Next Scheduled EDR Contact: 10/12/2015 Data Release Frequency: Annually

NON HSI: Non-Hazardous Site Inventory

This list was obtained by EDR in 1998 and contains property listings that have reported contamination of soil or groundwater under the Georgia Hazardous Site Response Act (HSRA). These sites were not placed on the Georgia Priority list (Hazardous Site Inventory or HSI) because their hazard evaluation scores did not exceed the threshold levels established for sites posing an imminent threat to health or the environment. Disclaimer provided by Rindt-McDuff Associates - the database information has been obtained from publicly available sources produced by other entities. While reasonable steps have been taken to insure the accuracy of the data, RMA does not guarantee the accuracy of the data. No claim is made for the actual existence of pollution at any site. This data does not constitute a legal opinion.

Date of Government Version: 03/31/2015 Date Data Arrived at EDR: 04/15/2015 Date Made Active in Reports: 05/06/2015

Number of Days to Update: 21

Source: Rindt-McDuff Associates, Inc. Telephone: N/A

Last EDR Contact: 07/13/2015

Next Scheduled EDR Contact: 10/28/2015 Data Release Frequency: Annually

State and tribal landfill and/or solid waste disposal site lists

SWF/LF: Solid Waste Disposal Facilities

Solid Waste Facilities/Landfill Sites. SWF/LF type records typically contain an inventory of solid waste disposal facilities or landfills in a particular state. Depending on the state, these may be active or inactive facilities or open dumps that failed to meet RCRA Subtitle D Section 4004 criteria for solid waste landfills or disposal sites.

Date of Government Version: 06/04/2014 Date Data Arrived at EDR: 08/08/2014 Date Made Active in Reports: 09/08/2014

Number of Days to Update: 31

Source: Department of Natural Resources

Telephone: 404-362-2696

Source: Center for GIS, Georgia Institute of Technology

Telephone: 404-385-0900 Last EDR Contact: 02/06/2015

Next Scheduled EDR Contact: 05/18/2015 Data Release Frequency: Semi-Annually

State and tribal leaking storage tank lists

LUST: List of Leaking Underground Storage Tanks

Leaking Underground Storage Tank Incident Reports. LUST records contain an inventory of reported leaking underground storage tank incidents. Not all states maintain these records, and the information stored varies by state.

Date of Government Version: 07/02/2014
Date Data Arrived at EDR: 07/08/2014
Date Made Active in Reports: 08/19/2014

Number of Days to Update: 42

Source: Environmental Protection Division

Telephone: 404-362-2687 Last EDR Contact: 06/19/2015

Next Scheduled EDR Contact: 09/28/2015 Data Release Frequency: Quarterly

INDIAN LUST R5: Leaking Underground Storage Tanks on Indian Land

Leaking underground storage tanks located on Indian Land in Michigan, Minnesota and Wisconsin.

Date of Government Version: 04/30/2015 Date Data Arrived at EDR: 05/29/2015 Date Made Active in Reports: 06/22/2015

Number of Days to Update: 24

Source: EPA, Region 5 Telephone: 312-886-7439 Last EDR Contact: 04/27/2015

Next Scheduled EDR Contact: 08/10/2015 Data Release Frequency: Varies

INDIAN LUST R10: Leaking Underground Storage Tanks on Indian Land LUSTs on Indian land in Alaska, Idaho, Oregon and Washington.

Date of Government Version: 02/03/2015 Date Data Arrived at EDR: 02/12/2015 Date Made Active in Reports: 03/13/2015

Number of Days to Update: 29

Source: EPA Region 10 Telephone: 206-553-2857 Last EDR Contact: 04/27/2015

Next Scheduled EDR Contact: 08/10/2015 Data Release Frequency: Quarterly

INDIAN LUST R9: Leaking Underground Storage Tanks on Indian Land LUSTs on Indian land in Arizona, California, New Mexico and Nevada

Date of Government Version: 01/08/2015 Date Data Arrived at EDR: 01/08/2015 Date Made Active in Reports: 02/09/2015

Number of Days to Update: 32

Source: Environmental Protection Agency

Telephone: 415-972-3372 Last EDR Contact: 01/08/2015

Next Scheduled EDR Contact: 05/11/2015 Data Release Frequency: Quarterly

INDIAN LUST R8: Leaking Underground Storage Tanks on Indian Land

LUSTs on Indian land in Colorado, Montana, North Dakota, South Dakota, Utah and Wyoming.

Date of Government Version: 04/30/2015 Date Data Arrived at EDR: 05/05/2015 Date Made Active in Reports: 06/22/2015

Number of Days to Update: 48

Source: EPA Region 8 Telephone: 303-312-6271 Last EDR Contact: 04/27/2015

Next Scheduled EDR Contact: 08/10/2015 Data Release Frequency: Quarterly

INDIAN LUST R7: Leaking Underground Storage Tanks on Indian Land

LUSTs on Indian land in Iowa, Kansas, and Nebraska

Date of Government Version: 03/30/2015 Date Data Arrived at EDR: 04/28/2015 Date Made Active in Reports: 06/22/2015

Number of Days to Update: 55

Source: EPA Region 7 Telephone: 913-551-7003 Last EDR Contact: 04/27/2015

Next Scheduled EDR Contact: 08/10/2015 Data Release Frequency: Varies

INDIAN LUST R6: Leaking Underground Storage Tanks on Indian Land

LUSTs on Indian land in New Mexico and Oklahoma.

Date of Government Version: 03/17/2015 Date Data Arrived at EDR: 05/01/2015 Date Made Active in Reports: 06/22/2015

Number of Days to Update: 52

Source: EPA Region 6 Telephone: 214-665-6597 Last EDR Contact: 01/26/2015

Next Scheduled EDR Contact: 05/11/2015 Data Release Frequency: Varies

INDIAN LUST R4: Leaking Underground Storage Tanks on Indian Land LUSTs on Indian land in Florida, Mississippi and North Carolina.

Date of Government Version: 09/30/2014 Date Data Arrived at EDR: 03/03/2015 Date Made Active in Reports: 03/13/2015

Number of Days to Update: 10

Source: EPA Region 4 Telephone: 404-562-8677 Last EDR Contact: 04/27/2015

Next Scheduled EDR Contact: 08/10/2015 Data Release Frequency: Semi-Annually

INDIAN LUST R1: Leaking Underground Storage Tanks on Indian Land
A listing of leaking underground storage tank locations on Indian Land.

Date of Government Version: 02/03/2015 Date Data Arrived at EDR: 04/30/2015 Date Made Active in Reports: 06/22/2015

Number of Days to Update: 53

Source: EPA Region 1 Telephone: 617-918-1313 Last EDR Contact: 04/03/2015

Next Scheduled EDR Contact: 08/10/2015 Data Release Frequency: Varies

State and tribal registered storage tank lists

UST: Underground Storage Tank Database

Registered Underground Storage Tanks. UST's are regulated under Subtitle I of the Resource Conservation and Recovery Act (RCRA) and must be registered with the state department responsible for administering the UST program. Available information varies by state program.

Date of Government Version: 07/01/2013 Date Data Arrived at EDR: 09/13/2013 Date Made Active in Reports: 10/03/2013

Number of Days to Update: 20

Source: Environmental Protection Division

Telephone: 404-362-2687 Last EDR Contact: 06/15/2015

Next Scheduled EDR Contact: 09/28/2015 Data Release Frequency: Annually

AST: Above Ground Storage Tanks
A listing of LP gas tank site locations.

Date of Government Version: 06/04/2012 Date Data Arrived at EDR: 06/05/2012 Date Made Active in Reports: 06/14/2012

Number of Days to Update: 9

Source: Office of Insurance & Safety Fire Commissioner

Telephone: 404-656-5875 Last EDR Contact: 06/08/2015

Next Scheduled EDR Contact: 09/07/2015 Data Release Frequency: Varies

INDIAN UST R7: Underground Storage Tanks on Indian Land

The Indian Underground Storage Tank (UST) database provides information about underground storage tanks on Indian land in EPA Region 7 (Iowa, Kansas, Missouri, Nebraska, and 9 Tribal Nations).

Date of Government Version: 09/23/2014 Date Data Arrived at EDR: 11/25/2014 Date Made Active in Reports: 01/29/2015

Number of Days to Update: 65

Source: EPA Region 7 Telephone: 913-551-7003 Last EDR Contact: 04/27/2015

Next Scheduled EDR Contact: 08/10/2015

Data Release Frequency: Varies

INDIAN UST R8: Underground Storage Tanks on Indian Land

The Indian Underground Storage Tank (UST) database provides information about underground storage tanks on Indian land in EPA Region 8 (Colorado, Montana, North Dakota, South Dakota, Utah, Wyoming and 27 Tribal Nations).

Date of Government Version: 04/30/2015 Date Data Arrived at EDR: 05/05/2015 Date Made Active in Reports: 06/22/2015

Number of Days to Update: 48

Source: EPA Region 8 Telephone: 303-312-6137 Last EDR Contact: 04/27/2015

Next Scheduled EDR Contact: 08/10/2015 Data Release Frequency: Quarterly

INDIAN UST R6: Underground Storage Tanks on Indian Land

The Indian Underground Storage Tank (UST) database provides information about underground storage tanks on Indian land in EPA Region 6 (Louisiana, Arkansas, Oklahoma, New Mexico, Texas and 65 Tribes).

Date of Government Version: 03/17/2015 Date Data Arrived at EDR: 05/01/2015 Date Made Active in Reports: 06/22/2015

Number of Days to Update: 52

Source: EPA Region 6 Telephone: 214-665-7591 Last EDR Contact: 01/26/2015

Next Scheduled EDR Contact: 05/11/2015 Data Release Frequency: Semi-Annually

INDIAN UST R5: Underground Storage Tanks on Indian Land

The Indian Underground Storage Tank (UST) database provides information about underground storage tanks on Indian land in EPA Region 5 (Michigan, Minnesota and Wisconsin and Tribal Nations).

Date of Government Version: 04/30/2015 Date Data Arrived at EDR: 05/26/2015 Date Made Active in Reports: 06/22/2015

Number of Days to Update: 27

Source: EPA Region 5 Telephone: 312-886-6136 Last EDR Contact: 04/27/2015

Next Scheduled EDR Contact: 08/10/2015 Data Release Frequency: Varies

INDIAN UST R4: Underground Storage Tanks on Indian Land

The Indian Underground Storage Tank (UST) database provides information about underground storage tanks on Indian land in EPA Region 4 (Alabama, Florida, Georgia, Kentucky, Mississippi, North Carolina, South Carolina, Tennessee and Tribal Nations)

Date of Government Version: 09/30/2014 Date Data Arrived at EDR: 03/03/2015 Date Made Active in Reports: 03/13/2015

Number of Days to Update: 10

Source: EPA Region 4 Telephone: 404-562-9424 Last EDR Contact: 04/27/2015

Next Scheduled EDR Contact: 08/10/2015 Data Release Frequency: Semi-Annually

INDIAN UST R1: Underground Storage Tanks on Indian Land

The Indian Underground Storage Tank (UST) database provides information about underground storage tanks on Indian land in EPA Region 1 (Connecticut, Maine, Massachusetts, New Hampshire, Rhode Island, Vermont and ten Tribal Nations).

Date of Government Version: 02/03/2015 Date Data Arrived at EDR: 04/30/2015 Date Made Active in Reports: 06/22/2015

Number of Days to Update: 53

Source: EPA, Region 1 Telephone: 617-918-1313 Last EDR Contact: 04/28/2015

Next Scheduled EDR Contact: 08/10/2015 Data Release Frequency: Varies

INDIAN UST R10: Underground Storage Tanks on Indian Land

The Indian Underground Storage Tank (UST) database provides information about underground storage tanks on Indian land in EPA Region 10 (Alaska, Idaho, Oregon, Washington, and Tribal Nations).

Date of Government Version: 05/06/2015 Date Data Arrived at EDR: 05/19/2015 Date Made Active in Reports: 06/22/2015

Number of Days to Update: 34

Source: EPA Region 10 Telephone: 206-553-2857 Last EDR Contact: 04/27/2015

Next Scheduled EDR Contact: 08/10/2015 Data Release Frequency: Quarterly

INDIAN UST R9: Underground Storage Tanks on Indian Land

The Indian Underground Storage Tank (UST) database provides information about underground storage tanks on Indian land in EPA Region 9 (Arizona, California, Hawaii, Nevada, the Pacific Islands, and Tribal Nations).

Date of Government Version: 12/14/2014 Date Data Arrived at EDR: 02/13/2015 Date Made Active in Reports: 03/13/2015

Number of Days to Update: 28

Source: EPA Region 9 Telephone: 415-972-3368 Last EDR Contact: 01/26/2015

Next Scheduled EDR Contact: 05/11/2015 Data Release Frequency: Quarterly

FEMA UST: Underground Storage Tank Listing

A listing of all FEMA owned underground storage tanks.

Date of Government Version: 01/01/2010 Date Data Arrived at EDR: 02/16/2010 Date Made Active in Reports: 04/12/2010

Number of Days to Update: 55

Source: FEMA

Telephone: 202-646-5797 Last EDR Contact: 07/10/2015

Next Scheduled EDR Contact: 10/28/2015 Data Release Frequency: Varies

State and tribal institutional control / engineering control registries

AUL: Uniform Environmental Covenants
A list of environmental covenants

Date of Government Version: 04/08/2015 Date Data Arrived at EDR: 05/13/2015 Date Made Active in Reports: 06/11/2015

Number of Days to Update: 29

Source: Department of Natural Resources

Telephone: 404-657-8600 Last EDR Contact: 05/13/2015

Next Scheduled EDR Contact: 08/24/2015 Data Release Frequency: Varies

INST CONTROL: Public Record List

Sites on the Public Record Listing that have institutional controls or limitations on use are sites with Risk

Reduction Standards of 3, 4, and 5.

Date of Government Version: 04/20/2015 Date Data Arrived at EDR: 05/13/2015 Date Made Active in Reports: 06/15/2015

Number of Days to Update: 33

Source: Department of Natural Resources

Telephone: 404-657-8600 Last EDR Contact: 05/13/2015

Next Scheduled EDR Contact: 08/24/2015 Data Release Frequency: Varies

State and tribal voluntary cleanup sites

VCP: Voluntary Cleanup Program site

Georgia's Voluntary Remediation Program Act was created to encourage voluntary investigation and remediation of

contaminated properties.

Date of Government Version: 04/07/2015 Date Data Arrived at EDR: 06/03/2015 Date Made Active in Reports: 07/07/2015

Number of Days to Update: 34

Source: DNR

Telephone: 404-657-8600 Last EDR Contact: 06/03/2015

Next Scheduled EDR Contact: 09/14/2015 Data Release Frequency: Varies

INDIAN VCP R7: Voluntary Cleanup Priority Lisitng

A listing of voluntary cleanup priority sites located on Indian Land located in Region 7.

Date of Government Version: 03/20/2008 Date Data Arrived at EDR: 04/22/2008 Date Made Active in Reports: 05/19/2008

Number of Days to Update: 27

Source: EPA, Region 7 Telephone: 913-551-7365 Last EDR Contact: 04/20/2009

Next Scheduled EDR Contact: 07/20/2009 Data Release Frequency: Varies

INDIAN VCP R1: Voluntary Cleanup Priority Listing

A listing of voluntary cleanup priority sites located on Indian Land located in Region 1.

Date of Government Version: 09/29/2014 Date Data Arrived at EDR: 10/01/2014 Date Made Active in Reports: 11/06/2014

Number of Days to Update: 36

Source: EPA, Region 1 Telephone: 617-918-1102 Last EDR Contact: 06/26/2015

Next Scheduled EDR Contact: 10/12/2015 Data Release Frequency: Varies

State and tribal Brownfields sites

BROWNFIELDS: Brownfields Public Record List

The Brownfields Public Record lists properties where response actions under the Georgia Hazardous Site Reuse and Redevelopment Act are planned, ongoing or completed.

Date of Government Version: 04/20/2015 Date Data Arrived at EDR: 05/13/2015 Date Made Active in Reports: 06/15/2015

Number of Days to Update: 33

Source: Department of Natural Resources

Telephone: 404-657-8600 Last EDR Contact: 05/13/2015

Next Scheduled EDR Contact: 08/24/2015 Data Release Frequency: Varies

ADDITIONAL ENVIRONMENTAL RECORDS

Local Brownfield lists

US BROWNFIELDS: A Listing of Brownfields Sites

Brownfields are real property, the expansion, redevelopment, or reuse of which may be complicated by the presence or potential presence of a hazardous substance, pollutant, or contaminant. Cleaning up and reinvesting in these properties takes development pressures off of undeveloped, open land, and both improves and protects the environment. Assessment, Cleanup and Redevelopment Exchange System (ACRES) stores information reported by EPA Brownfields grant recipients on brownfields properties assessed or cleaned up with grant funding as well as information on Targeted Brownfields Assessments performed by EPA Regions. A listing of ACRES Brownfield sites is obtained from Cleanups in My Community. Cleanups in My Community provides information on Brownfields properties for which information is reported back to EPA, as well as areas served by Brownfields grant programs.

Date of Government Version: 03/23/2015 Date Data Arrived at EDR: 03/24/2015 Date Made Active in Reports: 06/02/2015

Number of Days to Update: 70

Source: Environmental Protection Agency

Telephone: 202-566-2777 Last EDR Contact: 06/24/2015

Next Scheduled EDR Contact: 10/05/2015 Data Release Frequency: Semi-Annually

Local Lists of Landfill / Solid Waste Disposal Sites

DEBRIS REGION 9: Torres Martinez Reservation Illegal Dump Site Locations

A listing of illegal dump sites location on the Torres Martinez Indian Reservation located in eastern Riverside County and northern Imperial County, California.

Date of Government Version: 01/12/2009 Date Data Arrived at EDR: 05/07/2009 Date Made Active in Reports: 09/21/2009

Number of Days to Update: 137

Source: EPA, Region 9 Telephone: 415-947-4219 Last EDR Contact: 04/23/2015

Next Scheduled EDR Contact: 08/10/2015 Data Release Frequency: No Update Planned

ODI: Open Dump Inventory

An open dump is defined as a disposal facility that does not comply with one or more of the Part 257 or Part 258

Subtitle D Criteria.

Date of Government Version: 06/30/1985 Date Data Arrived at EDR: 08/09/2004 Date Made Active in Reports: 09/17/2004

Number of Days to Update: 39

Source: Environmental Protection Agency

Telephone: 800-424-9346 Last EDR Contact: 06/09/2004 Next Scheduled EDR Contact: N/A

Data Release Frequency: No Update Planned

HIST LF: Historical Landfills

Landfills that were closed many years ago.

Date of Government Version: 01/15/2003 Date Data Arrived at EDR: 01/20/2004 Date Made Active in Reports: 02/06/2004

Number of Days to Update: 17

Source: Department of Natural Resources

Telephone: 404-362-2696 Last EDR Contact: 01/20/2004 Next Scheduled EDR Contact: N/A Data Release Frequency: Varies

SWRCY: Recycling Center Listing

A listing of recycling facility locations.

Date of Government Version: 04/13/2015 Date Data Arrived at EDR: 04/14/2015 Date Made Active in Reports: 04/24/2015

Number of Days to Update: 10

Source: Department of Community Affairs

Telephone: 404-679-1598 Last EDR Contact: 07/13/2015

Next Scheduled EDR Contact: 10/28/2015 Data Release Frequency: Varies

INDIAN ODI: Report on the Status of Open Dumps on Indian Lands

Location of open dumps on Indian land.

Date of Government Version: 12/31/1998 Date Data Arrived at EDR: 12/03/2007 Date Made Active in Reports: 01/24/2008

Number of Days to Update: 52

Source: Environmental Protection Agency

Telephone: 703-308-8245 Last EDR Contact: 05/01/2015

Next Scheduled EDR Contact: 08/17/2015 Data Release Frequency: Varies

Local Lists of Hazardous waste / Contaminated Sites

US CDL: Clandestine Drug Labs

A listing of clandestine drug lab locations. The U.S. Department of Justice ("the Department") provides this web site as a public service. It contains addresses of some locations where law enforcement agencies reported they found chemicals or other items that indicated the presence of either clandestine drug laboratories or dumpsites. In most cases, the source of the entries is not the Department, and the Department has not verified the entry and does not guarantee its accuracy. Members of the public must verify the accuracy of all entries by, for example, contacting local law enforcement and local health departments.

Date of Government Version: 02/25/2015 Date Data Arrived at EDR: 03/10/2015 Date Made Active in Reports: 03/25/2015

Number of Days to Update: 15

Source: Drug Enforcement Administration

Telephone: 202-307-1000 Last EDR Contact: 05/29/2015

Next Scheduled EDR Contact: 09/14/2015 Data Release Frequency: Quarterly

DEL SHWS: Delisted Hazardous Site Inventory Listing

A listing of sites delisted from the Hazardous Site Inventory.

Date of Government Version: 07/01/2014 Date Data Arrived at EDR: 07/11/2014 Date Made Active in Reports: 08/01/2014

Number of Days to Update: 21

Source: Department of Natural Resources

Telephone: 404-657-8636 Last EDR Contact: 06/24/2015

Next Scheduled EDR Contact: 10/12/2015 Data Release Frequency: Annually

CDL: Clandestine Drug Labs

A listing of clandestine drug lab site locations in the state.

Date of Government Version: 05/15/2015 Date Data Arrived at EDR: 05/22/2015 Date Made Active in Reports: 07/07/2015

Number of Days to Update: 46

Source: Georgia Bureau of Investigation

Telephone: 404-244-2639 Last EDR Contact: 06/10/2015

Next Scheduled EDR Contact: 09/28/2015 Data Release Frequency: Varies

US HIST CDL: National Clandestine Laboratory Register

A listing of clandestine drug lab locations. The U.S. Department of Justice ("the Department") provides this web site as a public service. It contains addresses of some locations where law enforcement agencies reported they found chemicals or other items that indicated the presence of either clandestine drug laboratories or dumpsites. In most cases, the source of the entries is not the Department, and the Department has not verified the entry and does not guarantee its accuracy. Members of the public must verify the accuracy of all entries by, for example, contacting local law enforcement and local health departments.

Date of Government Version: 02/25/2015 Date Data Arrived at EDR: 03/10/2015 Date Made Active in Reports: 03/25/2015

Number of Days to Update: 15

Source: Drug Enforcement Administration

Telephone: 202-307-1000 Last EDR Contact: 05/29/2015

Next Scheduled EDR Contact: 09/14/2015 Data Release Frequency: No Update Planned

Local Land Records

LIENS 2: CERCLA Lien Information

A Federal CERCLA ('Superfund') lien can exist by operation of law at any site or property at which EPA has spent Superfund monies. These monies are spent to investigate and address releases and threatened releases of contamination. CERCLIS provides information as to the identity of these sites and properties.

Date of Government Version: 02/18/2014 Date Data Arrived at EDR: 03/18/2014 Date Made Active in Reports: 04/24/2014

Number of Days to Update: 37

Source: Environmental Protection Agency

Telephone: 202-564-6023 Last EDR Contact: 04/27/2015

Next Scheduled EDR Contact: 08/10/2015 Data Release Frequency: Varies

Records of Emergency Release Reports

HMIRS: Hazardous Materials Information Reporting System

Hazardous Materials Incident Report System. HMIRS contains hazardous material spill incidents reported to DOT.

Date of Government Version: 03/30/2015 Date Data Arrived at EDR: 03/31/2015 Date Made Active in Reports: 06/11/2015

Number of Days to Update: 72

Source: U.S. Department of Transportation

Telephone: 202-366-4555 Last EDR Contact: 06/26/2015

Next Scheduled EDR Contact: 10/12/2015 Data Release Frequency: Annually

SPILLS: Spills Information

Oil or Hazardous Material Spills or Releases.

Date of Government Version: 03/31/2015 Date Data Arrived at EDR: 04/07/2015 Date Made Active in Reports: 04/10/2015

Number of Days to Update: 3

Source: Department of Natural Resources

Telephone: 706-792-7744 Last EDR Contact: 06/22/2015

Next Scheduled EDR Contact: 10/12/2015 Data Release Frequency: Quarterly

SPILLS 90: SPILLS90 data from FirstSearch

Spills 90 includes those spill and release records available exclusively from FirstSearch databases. Typically, they may include chemical, oil and/or hazardous substance spills recorded after 1990. Duplicate records that are already included in EDR incident and release records are not included in Spills 90.

Date of Government Version: 10/04/2012 Date Data Arrived at EDR: 01/03/2013 Date Made Active in Reports: 02/11/2013

Number of Days to Update: 39

Source: FirstSearch Telephone: N/A

Last EDR Contact: 01/03/2013 Next Scheduled EDR Contact: N/A

Data Release Frequency: No Update Planned

Other Ascertainable Records

RCRA NonGen / NLR: RCRA - Non Generators / No Longer Regulated

RCRAInfo is EPA's comprehensive information system, providing access to data supporting the Resource Conservation and Recovery Act (RCRA) of 1976 and the Hazardous and Solid Waste Amendments (HSWA) of 1984. The database includes selective information on sites which generate, transport, store, treat and/or dispose of hazardous waste as defined by the Resource Conservation and Recovery Act (RCRA). Non-Generators do not presently generate hazardous waste.

Date of Government Version: 03/10/2015 Date Data Arrived at EDR: 03/31/2015 Date Made Active in Reports: 06/11/2015

Number of Days to Update: 72

Source: Environmental Protection Agency

Telephone: (404) 562-8651 Last EDR Contact: 06/26/2015

Next Scheduled EDR Contact: 10/12/2015 Data Release Frequency: Varies

DOT OPS: Incident and Accident Data

Department of Transporation, Office of Pipeline Safety Incident and Accident data.

Date of Government Version: 07/31/2012 Date Data Arrived at EDR: 08/07/2012 Date Made Active in Reports: 09/18/2012

Number of Days to Update: 42

Source: Department of Transporation, Office of Pipeline Safety

Telephone: 202-366-4595 Last EDR Contact: 05/05/2015

Next Scheduled EDR Contact: 08/17/2015 Data Release Frequency: Varies

DOD: Department of Defense Sites

This data set consists of federally owned or administered lands, administered by the Department of Defense, that have any area equal to or greater than 640 acres of the United States, Puerto Rico, and the U.S. Virgin Islands.

Date of Government Version: 12/31/2005 Date Data Arrived at EDR: 11/10/2006 Date Made Active in Reports: 01/11/2007

Number of Days to Update: 62

Source: USGS

Telephone: 888-275-8747 Last EDR Contact: 07/14/2015

Next Scheduled EDR Contact: 10/28/2015 Data Release Frequency: Semi-Annually

FUDS: Formerly Used Defense Sites

The listing includes locations of Formerly Used Defense Sites properties where the US Army Corps of Engineers is actively working or will take necessary cleanup actions.

Date of Government Version: 06/06/2014 Date Data Arrived at EDR: 09/10/2014 Date Made Active in Reports: 09/18/2014

Number of Days to Update: 8

Source: U.S. Army Corps of Engineers

Telephone: 202-528-4285 Last EDR Contact: 07/08/2015

Next Scheduled EDR Contact: 09/21/2015 Data Release Frequency: Varies

CONSENT: Superfund (CERCLA) Consent Decrees

Major legal settlements that establish responsibility and standards for cleanup at NPL (Superfund) sites. Released periodically by United States District Courts after settlement by parties to litigation matters.

Date of Government Version: 12/31/2014 Date Data Arrived at EDR: 04/17/2015 Date Made Active in Reports: 06/02/2015

Number of Days to Update: 46

Source: Department of Justice, Consent Decree Library

Telephone: Varies

Last EDR Contact: 06/22/2015

Next Scheduled EDR Contact: 10/12/2015 Data Release Frequency: Varies

ROD: Records Of Decision

Record of Decision. ROD documents mandate a permanent remedy at an NPL (Superfund) site containing technical and health information to aid in the cleanup.

Date of Government Version: 11/25/2013 Date Data Arrived at EDR: 12/12/2013 Date Made Active in Reports: 02/24/2014

Number of Days to Update: 74

Source: EPA

Telephone: 703-416-0223 Last EDR Contact: 06/12/2015

Next Scheduled EDR Contact: 09/21/2015 Data Release Frequency: Annually

UMTRA: Uranium Mill Tailings Sites

Uranium ore was mined by private companies for federal government use in national defense programs. When the mills shut down, large piles of the sand-like material (mill tailings) remain after uranium has been extracted from the ore. Levels of human exposure to radioactive materials from the piles are low; however, in some cases tailings were used as construction materials before the potential health hazards of the tailings were recognized.

Date of Government Version: 09/14/2010 Date Data Arrived at EDR: 10/07/2011 Date Made Active in Reports: 03/01/2012

Number of Days to Update: 146

Source: Department of Energy Telephone: 505-845-0011 Last EDR Contact: 05/26/2015

Next Scheduled EDR Contact: 09/07/2015 Data Release Frequency: Varies

US MINES: Mines Master Index File

Contains all mine identification numbers issued for mines active or opened since 1971. The data also includes violation information.

Date of Government Version: 12/30/2014 Date Data Arrived at EDR: 12/31/2014 Date Made Active in Reports: 01/29/2015

Number of Days to Update: 29

Source: Department of Labor, Mine Safety and Health Administration

Telephone: 303-231-5959 Last EDR Contact: 06/03/2015

Next Scheduled EDR Contact: 09/14/2015 Data Release Frequency: Semi-Annually

TRIS: Toxic Chemical Release Inventory System

Toxic Release Inventory System. TRIS identifies facilities which release toxic chemicals to the air, water and land in reportable quantities under SARA Title III Section 313.

Date of Government Version: 12/31/2013 Date Data Arrived at EDR: 02/12/2015 Date Made Active in Reports: 06/02/2015

Number of Days to Update: 110

Source: EPA

Telephone: 202-566-0250 Last EDR Contact: 01/29/2015

Next Scheduled EDR Contact: 06/08/2015 Data Release Frequency: Annually

TSCA: Toxic Substances Control Act

Toxic Substances Control Act. TSCA identifies manufacturers and importers of chemical substances included on the TSCA Chemical Substance Inventory list. It includes data on the production volume of these substances by plant site.

Date of Government Version: 12/31/2012 Date Data Arrived at EDR: 01/15/2015 Date Made Active in Reports: 01/29/2015

Number of Days to Update: 14

Source: EPA

Telephone: 202-260-5521 Last EDR Contact: 06/25/2015

Next Scheduled EDR Contact: 10/05/2015 Data Release Frequency: Every 4 Years

FTTS: FIFRA/ TSCA Tracking System - FIFRA (Federal Insecticide, Fungicide, & Rodenticide Act)/TSCA (Toxic Substances Control Act) FTTS tracks administrative cases and pesticide enforcement actions and compliance activities related to FIFRA, TSCA and EPCRA (Emergency Planning and Community Right-to-Know Act). To maintain currency, EDR contacts the

Agency on a quarterly basis.

Date of Government Version: 04/09/2009 Date Data Arrived at EDR: 04/16/2009 Date Made Active in Reports: 05/11/2009

Number of Days to Update: 25

Source: EPA/Office of Prevention, Pesticides and Toxic Substances

Telephone: 202-566-1667 Last EDR Contact: 05/20/2015

Next Scheduled EDR Contact: 09/07/2015 Data Release Frequency: Quarterly

FTTS INSP: FIFRA/ TSCA Tracking System - FIFRA (Federal Insecticide, Fungicide, & Rodenticide Act)/TSCA (Toxic Substances Control Act) A listing of FIFRA/TSCA Tracking System (FTTS) inspections and enforcements.

Date of Government Version: 04/09/2009 Date Data Arrived at EDR: 04/16/2009 Date Made Active in Reports: 05/11/2009

Number of Days to Update: 25

Source: EPA

Telephone: 202-566-1667 Last EDR Contact: 05/20/2015

Next Scheduled EDR Contact: 09/07/2015 Data Release Frequency: Quarterly

HIST FTTS: FIFRA/TSCA Tracking System Administrative Case Listing

A complete administrative case listing from the FIFRA/TSCA Tracking System (FTTS) for all ten EPA regions. The information was obtained from the National Compliance Database (NCDB). NCDB supports the implementation of FIFRA (Federal Insecticide, Fungicide, and Rodenticide Act) and TSCA (Toxic Substances Control Act). Some EPA regions are now closing out records. Because of that, and the fact that some EPA regions are not providing EPA Headquarters with updated records, it was decided to create a HIST FTTS database. It included records that may not be included in the newer FTTS database updates. This database is no longer updated.

Date of Government Version: 10/19/2006 Date Data Arrived at EDR: 03/01/2007 Date Made Active in Reports: 04/10/2007

Number of Days to Update: 40

Source: Environmental Protection Agency

Telephone: 202-564-2501 Last EDR Contact: 12/17/2007

Next Scheduled EDR Contact: 03/17/2008 Data Release Frequency: No Update Planned

HIST FTTS INSP: FIFRA/TSCA Tracking System Inspection & Enforcement Case Listing

A complete inspection and enforcement case listing from the FIFRA/TSCA Tracking System (FTTS) for all ten EPA regions. The information was obtained from the National Compliance Database (NCDB). NCDB supports the implementation of FIFRA (Federal Insecticide, Fungicide, and Rodenticide Act) and TSCA (Toxic Substances Control Act). Some EPA regions are now closing out records. Because of that, and the fact that some EPA regions are not providing EPA Headquarters with updated records, it was decided to create a HIST FTTS database. It included records that may not be included in the newer FTTS database updates. This database is no longer updated.

Date of Government Version: 10/19/2006 Date Data Arrived at EDR: 03/01/2007 Date Made Active in Reports: 04/10/2007

Number of Days to Update: 40

Source: Environmental Protection Agency

Telephone: 202-564-2501 Last EDR Contact: 12/17/2008

Next Scheduled EDR Contact: 03/17/2008 Data Release Frequency: No Update Planned

SSTS: Section 7 Tracking Systems

Section 7 of the Federal Insecticide, Fungicide and Rodenticide Act, as amended (92 Stat. 829) requires all registered pesticide-producing establishments to submit a report to the Environmental Protection Agency by March 1st each year. Each establishment must report the types and amounts of pesticides, active ingredients and devices being produced, and those having been produced and sold or distributed in the past year.

Date of Government Version: 12/31/2009 Date Data Arrived at EDR: 12/10/2010 Date Made Active in Reports: 02/25/2011

Number of Days to Update: 77

Source: EPA

Telephone: 202-564-4203 Last EDR Contact: 04/10/2015

Next Scheduled EDR Contact: 08/10/2015 Data Release Frequency: Annually

ICIS: Integrated Compliance Information System

The Integrated Compliance Information System (ICIS) supports the information needs of the national enforcement and compliance program as well as the unique needs of the National Pollutant Discharge Elimination System (NPDES) program.

Date of Government Version: 01/23/2015 Date Data Arrived at EDR: 02/06/2015 Date Made Active in Reports: 03/09/2015

Number of Days to Update: 31

Source: Environmental Protection Agency

Telephone: 202-564-5088 Last EDR Contact: 07/09/2015

Next Scheduled EDR Contact: 10/28/2015 Data Release Frequency: Quarterly

PADS: PCB Activity Database System

PCB Activity Database. PADS Identifies generators, transporters, commercial storers and/or brokers and disposers of PCB's who are required to notify the EPA of such activities.

Date of Government Version: 07/01/2014 Date Data Arrived at EDR: 10/15/2014 Date Made Active in Reports: 11/17/2014

Number of Days to Update: 33

Source: EPA

Telephone: 202-566-0500 Last EDR Contact: 07/17/2015

Next Scheduled EDR Contact: 10/28/2015 Data Release Frequency: Annually

MLTS: Material Licensing Tracking System

MLTS is maintained by the Nuclear Regulatory Commission and contains a list of approximately 8,100 sites which possess or use radioactive materials and which are subject to NRC licensing requirements. To maintain currency, EDR contacts the Agency on a quarterly basis.

Date of Government Version: 03/31/2015 Date Data Arrived at EDR: 04/09/2015 Date Made Active in Reports: 06/11/2015

Number of Days to Update: 63

Source: Nuclear Regulatory Commission

Telephone: 301-415-7169 Last EDR Contact: 06/04/2015

Next Scheduled EDR Contact: 09/21/2015 Data Release Frequency: Quarterly

RADINFO: Radiation Information Database

The Radiation Information Database (RADINFO) contains information about facilities that are regulated by U.S. Environmental Protection Agency (EPA) regulations for radiation and radioactivity.

Date of Government Version: 04/07/2015 Date Data Arrived at EDR: 04/09/2015 Date Made Active in Reports: 06/11/2015

Number of Days to Update: 63

Source: Environmental Protection Agency

Telephone: 202-343-9775 Last EDR Contact: 07/09/2015

Next Scheduled EDR Contact: 10/19/2015 Data Release Frequency: Quarterly

FINDS: Facility Index System/Facility Registry System

Facility Index System. FINDS contains both facility information and 'pointers' to other sources that contain more detail. EDR includes the following FINDS databases in this report: PCS (Permit Compliance System), AIRS (Aerometric Information Retrieval System), DOCKET (Enforcement Docket used to manage and track information on civil judicial enforcement cases for all environmental statutes), FURS (Federal Underground Injection Control), C-DOCKET (Criminal Docket System used to track criminal enforcement actions for all environmental statutes), FFIS (Federal Facilities Information System), STATE (State Environmental Laws and Statutes), and PADS (PCB Activity Data System).

Date of Government Version: 01/18/2015 Date Data Arrived at EDR: 02/27/2015 Date Made Active in Reports: 03/25/2015

Number of Days to Update: 26

Source: EPA

Telephone: (404) 562-9900 Last EDR Contact: 06/10/2015

Next Scheduled EDR Contact: 09/21/2015 Data Release Frequency: Quarterly

RAATS: RCRA Administrative Action Tracking System

RCRA Administration Action Tracking System. RAATS contains records based on enforcement actions issued under RCRA pertaining to major violators and includes administrative and civil actions brought by the EPA. For administration actions after September 30, 1995, data entry in the RAATS database was discontinued. EPA will retain a copy of the database for historical records. It was necessary to terminate RAATS because a decrease in agency resources made it impossible to continue to update the information contained in the database.

Date of Government Version: 04/17/1995 Date Data Arrived at EDR: 07/03/1995 Date Made Active in Reports: 08/07/1995

Number of Days to Update: 35

Source: EPA

Telephone: 202-564-4104 Last EDR Contact: 06/02/2008

Next Scheduled EDR Contact: 09/01/2008 Data Release Frequency: No Update Planned

RMP: Risk Management Plans

When Congress passed the Clean Air Act Amendments of 1990, it required EPA to publish regulations and guidance for chemical accident prevention at facilities using extremely hazardous substances. The Risk Management Program Rule (RMP Rule) was written to implement Section 112(r) of these amendments. The rule, which built upon existing industry codes and standards, requires companies of all sizes that use certain flammable and toxic substances to develop a Risk Management Program, which includes a(n): Hazard assessment that details the potential effects of an accidental release, an accident history of the last five years, and an evaluation of worst-case and alternative accidental releases; Prevention program that includes safety precautions and maintenance, monitoring, and employee training measures; and Emergency response program that spells out emergency health care, employee training measures and procedures for informing the public and response agencies (e.g the fire department) should an accident occur.

Date of Government Version: 02/01/2015 Date Data Arrived at EDR: 02/13/2015 Date Made Active in Reports: 03/25/2015

Number of Days to Update: 40

Source: Environmental Protection Agency

Telephone: 202-564-8600 Last EDR Contact: 04/27/2015

Next Scheduled EDR Contact: 08/10/2015 Data Release Frequency: Varies

BRS: Biennial Reporting System

The Biennial Reporting System is a national system administered by the EPA that collects data on the generation and management of hazardous waste. BRS captures detailed data from two groups: Large Quantity Generators (LQG) and Treatment, Storage, and Disposal Facilities.

Date of Government Version: 12/31/2011 Date Data Arrived at EDR: 02/26/2013 Date Made Active in Reports: 04/19/2013

Number of Days to Update: 52

Source: EPA/NTIS Telephone: 800-424-9346 Last EDR Contact: 05/29/2015

Next Scheduled EDR Contact: 09/07/2015 Data Release Frequency: Biennially

NPDES: NPDES Wastewater Permit List

A listing of NPDES wastewater permits issued by the Watershed Protection Branch.

Date of Government Version: 08/20/2014 Date Data Arrived at EDR: 11/11/2014 Date Made Active in Reports: 01/27/2015

Number of Days to Update: 77

Source: Department of Natural Resoruces

Telephone: 404-362-2680 Last EDR Contact: 05/14/2015

Next Scheduled EDR Contact: 08/24/2015 Data Release Frequency: Varies

DRYCLEANERS: Drycleaner Database

A list of drycleaners in the state. The listing includes drycleaner facilities, that use perchloroethylene, that responded to the Notification of Compliance Status forms. It also includes those businesses that are pick-up stores only and do not conduct dry cleaning on site.

Date of Government Version: 12/22/2014 Date Data Arrived at EDR: 12/23/2014 Date Made Active in Reports: 01/27/2015

Number of Days to Update: 35

Source: Department of Natural Resources

Telephone: 404-363-7000 Last EDR Contact: 05/22/2015

Next Scheduled EDR Contact: 08/24/2015 Data Release Frequency: Varies

AIRS: Permitted Facility & Emissions Listing

A listing of permitted Air facilities and emissions data.

Date of Government Version: 12/31/2014 Date Data Arrived at EDR: 02/25/2015 Date Made Active in Reports: 03/11/2015

Number of Days to Update: 14

Source: Department of Natural Resources

Telephone: 404-363-7000 Last EDR Contact: 05/22/2015

Next Scheduled EDR Contact: 09/07/2015

Data Release Frequency: Varies

TIER 2: Tier 2 Data Listing

A listing of facilities which store or manufacture hazardous materials and submit a chemical inventory report.

Date of Government Version: 12/31/2013 Date Data Arrived at EDR: 09/09/2014 Date Made Active in Reports: 10/13/2014

Number of Days to Update: 34

Source: Department of Natural Resources

Telephone: 404-656-4852 Last EDR Contact: 06/01/2015

Next Scheduled EDR Contact: 09/14/2015 Data Release Frequency: Varies

INDIAN RESERV: Indian Reservations

This map layer portrays Indian administered lands of the United States that have any area equal to or greater than 640 acres.

Date of Government Version: 12/31/2005 Date Data Arrived at EDR: 12/08/2006 Date Made Active in Reports: 01/11/2007

Number of Days to Update: 34

Source: USGS

Telephone: 202-208-3710 Last EDR Contact: 07/14/2015

Next Scheduled EDR Contact: 10/28/2015 Data Release Frequency: Semi-Annually

SCRD DRYCLEANERS: State Coalition for Remediation of Drycleaners Listing

The State Coalition for Remediation of Drycleaners was established in 1998, with support from the U.S. EPA Office of Superfund Remediation and Technology Innovation. It is comprised of representatives of states with established drycleaner remediation programs. Currently the member states are Alabama, Connecticut, Florida, Illinois, Kansas, Minnesota, Missouri, North Carolina, Oregon, South Carolina, Tennessee, Texas, and Wisconsin.

Date of Government Version: 03/07/2011 Date Data Arrived at EDR: 03/09/2011 Date Made Active in Reports: 05/02/2011

Number of Days to Update: 54

Source: Environmental Protection Agency

Telephone: 615-532-8599 Last EDR Contact: 05/21/2015

Next Scheduled EDR Contact: 08/31/2015 Data Release Frequency: Varies

2020 COR ACTION: 2020 Corrective Action Program List

The EPA has set ambitious goals for the RCRA Corrective Action program by creating the 2020 Corrective Action Universe. This RCRA cleanup baseline includes facilities expected to need corrective action. The 2020 universe contains a wide variety of sites. Some properties are heavily contaminated while others were contaminated but have since been cleaned up. Still others have not been fully investigated yet, and may require little or no remediation. Inclusion in the 2020 Universe does not necessarily imply failure on the part of a facility to meet its RCRA obligations.

Date of Government Version: 04/22/2013 Date Data Arrived at EDR: 03/03/2015 Date Made Active in Reports: 03/09/2015

Number of Days to Update: 6

Source: Environmental Protection Agency

Telephone: 703-308-4044 Last EDR Contact: 05/14/2015

Next Scheduled EDR Contact: 08/24/2015 Data Release Frequency: Varies

LEAD SMELTER 1: Lead Smelter Sites

A listing of former lead smelter site locations.

Date of Government Version: 11/25/2014 Date Data Arrived at EDR: 11/26/2014 Date Made Active in Reports: 01/29/2015

Number of Days to Update: 64

Source: Environmental Protection Agency

Telephone: 703-603-8787 Last EDR Contact: 07/07/2015

Next Scheduled EDR Contact: 10/19/2015 Data Release Frequency: Varies

LEAD SMELTER 2: Lead Smelter Sites

A list of several hundred sites in the U.S. where secondary lead smelting was done from 1931and 1964. These sites may pose a threat to public health through ingestion or inhalation of contaminated soil or dust

Date of Government Version: 04/05/2001 Date Data Arrived at EDR: 10/27/2010 Date Made Active in Reports: 12/02/2010

Number of Days to Update: 36

Source: American Journal of Public Health

Telephone: 703-305-6451 Last EDR Contact: 12/02/2009 Next Scheduled EDR Contact: N/A

Data Release Frequency: No Update Planned

Financial Assurance 2: Financial Assurance Information Listing Financial assurance information listing for solid waste facilities.

Date of Government Version: 03/03/2015 Date Data Arrived at EDR: 03/05/2015 Date Made Active in Reports: 03/11/2015

Number of Days to Update: 6

Source: Department of Natural Resources

Telephone: 404-362-2537 Last EDR Contact: 06/22/2015

Next Scheduled EDR Contact: 09/28/2015 Data Release Frequency: Varies

PRP: Potentially Responsible Parties

A listing of verified Potentially Responsible Parties

Date of Government Version: 10/25/2013 Date Data Arrived at EDR: 10/17/2014 Date Made Active in Reports: 10/20/2014

Number of Days to Update: 3

Source: EPA

Telephone: 202-564-6023 Last EDR Contact: 05/14/2015

Next Scheduled EDR Contact: 08/24/2015 Data Release Frequency: Quarterly

FEDLAND: Federal and Indian Lands

Federally and Indian administrated lands of the United States. Lands included are administrated by: Army Corps of Engineers, Bureau of Reclamation, National Wild and Scenic River, National Wildlife Refuge, Public Domain Land, Wilderness, Wilderness Study Area, Wildlife Management Area, Bureau of Indian Affairs, Bureau of Land Management, Department of Justice, Forest Service, Fish and Wildlife Service, National Park Service.

Date of Government Version: 12/31/2005 Date Data Arrived at EDR: 02/06/2006 Date Made Active in Reports: 01/11/2007

Number of Days to Update: 339

Source: U.S. Geological Survey Telephone: 888-275-8747 Last EDR Contact: 07/14/2015

Next Scheduled EDR Contact: 10/28/2015

Data Release Frequency: N/A

US AIRS (AFS): Aerometric Information Retrieval System Facility Subsystem (AFS)

The database is a sub-system of Aerometric Information Retrieval System (AIRS). AFS contains compliance data on air pollution point sources regulated by the U.S. EPA and/or state and local air regulatory agencies. This information comes from source reports by various stationary sources of air pollution, such as electric power plants, steel mills, factories, and universities, and provides information about the air pollutants they produce. Action, air program, air program pollutant, and general level plant data. It is used to track emissions and compliance data from industrial plants.

Date of Government Version: 10/16/2014 Date Data Arrived at EDR: 10/31/2014 Date Made Active in Reports: 11/17/2014

Number of Days to Update: 17

Source: EPA

Telephone: 202-564-2496 Last EDR Contact: 06/22/2015

Next Scheduled EDR Contact: 10/05/2015 Data Release Frequency: Annually

US AIRS MINOR: Air Facility System Data A listing of minor source facilities.

Date of Government Version: 10/16/2014 Date Data Arrived at EDR: 10/31/2014 Date Made Active in Reports: 11/17/2014

Number of Days to Update: 17

Source: EPA

Telephone: 202-564-2496 Last EDR Contact: 06/22/2015

Next Scheduled EDR Contact: 10/22/2015 Data Release Frequency: Annually

US FIN ASSUR: Financial Assurance Information

All owners and operators of facilities that treat, store, or dispose of hazardous waste are required to provide proof that they will have sufficient funds to pay for the clean up, closure, and post-closure care of their facilities.

Date of Government Version: 03/09/2015 Date Data Arrived at EDR: 03/10/2015 Date Made Active in Reports: 03/25/2015

Number of Days to Update: 15

Source: Environmental Protection Agency

Telephone: 202-566-1917 Last EDR Contact: 05/14/2015

Next Scheduled EDR Contact: 08/31/2015 Data Release Frequency: Quarterly

Financial Assurance 1: Financial Assurance Information Listing

A listing of financial assurance information for underground storage tank facilities.

Date of Government Version: 07/01/2013 Date Data Arrived at EDR: 09/13/2013 Date Made Active in Reports: 10/03/2013

Number of Days to Update: 20

Source: Department of Natural Resources

Telephone: 404-362-4892 Last EDR Contact: 06/15/2015

Next Scheduled EDR Contact: 09/28/2015 Data Release Frequency: Annually

COAL ASH EPA: Coal Combustion Residues Surface Impoundments List

A listing of coal combustion residues surface impoundments with high hazard potential ratings.

Date of Government Version: 07/01/2014 Date Data Arrived at EDR: 09/10/2014 Date Made Active in Reports: 10/20/2014

Number of Days to Update: 40

Source: Environmental Protection Agency

Telephone: N/A

Last EDR Contact: 06/12/2015

Next Scheduled EDR Contact: 09/21/2015 Data Release Frequency: Varies

PCB TRANSFORMER: PCB Transformer Registration Database

The database of PCB transformer registrations that includes all PCB registration submittals.

Date of Government Version: 02/01/2011 Date Data Arrived at EDR: 10/19/2011 Date Made Active in Reports: 01/10/2012

Number of Days to Update: 83

Source: Environmental Protection Agency

Telephone: 202-566-0517 Last EDR Contact: 05/01/2015

Next Scheduled EDR Contact: 08/10/2015 Data Release Frequency: Varies

COAL ASH: Coal Ash Disposal Site Listing A listing of coal ash landfills.

Date of Government Version: 08/01/2014 Date Data Arrived at EDR: 08/05/2014 Date Made Active in Reports: 09/02/2014

Number of Days to Update: 28

Source: Department of Natural Resources

Telephone: 404-362-2537 Last EDR Contact: 05/04/2015

Next Scheduled EDR Contact: 08/17/2015 Data Release Frequency: Varies

COAL ASH DOE: Steam-Electric Plant Operation Data
A listing of power plants that store ash in surface ponds.

Date of Government Version: 12/31/2005 Date Data Arrived at EDR: 08/07/2009 Date Made Active in Reports: 10/22/2009

Number of Days to Update: 76

Source: Department of Energy Telephone: 202-586-8719 Last EDR Contact: 07/13/2015

Next Scheduled EDR Contact: 10/28/2015 Data Release Frequency: Varies

EPA WATCH LIST: EPA WATCH LIST

EPA maintains a "Watch List" to facilitate dialogue between EPA, state and local environmental agencies on enforcement matters relating to facilities with alleged violations identified as either significant or high priority. Being on the Watch List does not mean that the facility has actually violated the law only that an investigation by EPA or a state or local environmental agency has led those organizations to allege that an unproven violation has in fact occurred. Being on the Watch List does not represent a higher level of concern regarding the alleged violations that were detected, but instead indicates cases requiring additional dialogue between EPA, state and local agencies - primarily because of the length of time the alleged violation has gone unaddressed or unresolved.

Date of Government Version: 08/30/2013 Date Data Arrived at EDR: 03/21/2014 Date Made Active in Reports: 06/17/2014 Number of Days to Update: 88 Source: Environmental Protection Agency Telephone: 617-520-3000 Last EDR Contact: 05/07/2015 Next Scheduled EDR Contact: 08/24/2015 Data Release Frequency: Quarterly

EDR HIGH RISK HISTORICAL RECORDS

EDR Exclusive Records

EDR MGP: EDR Proprietary Manufactured Gas Plants

The EDR Proprietary Manufactured Gas Plant Database includes records of coal gas plants (manufactured gas plants) compiled by EDR's researchers. Manufactured gas sites were used in the United States from the 1800's to 1950's to produce a gas that could be distributed and used as fuel. These plants used whale oil, rosin, coal, or a mixture of coal, oil, and water that also produced a significant amount of waste. Many of the byproducts of the gas production, such as coal tar (oily waste containing volatile and non-volatile chemicals), sludges, oils and other compounds are potentially hazardous to human health and the environment. The byproduct from this process was frequently disposed of directly at the plant site and can remain or spread slowly, serving as a continuous source of soil and groundwater contamination.

Date of Government Version: N/A Source: EDR, Inc.

Date Data Arrived at EDR: N/A Telephone: N/A

Date Made Active in Reports: N/A Last EDR Contact: N/A

Number of Days to Update: N/A Next Scheduled EDR Contact: N/A

Data Release Frequency: No Update Planned

EDR US Hist Auto Stat: EDR Exclusive Historic Gas Stations

EDR has searched selected national collections of business directories and has collected listings of potential gas station/filling station/service station sites that were available to EDR researchers. EDR's review was limited to those categories of sources that might, in EDR's opinion, include gas station/filling station/service station establishments. The categories reviewed included, but were not limited to gas, gas station, gasoline station, filling station, auto, automobile repair, auto service station, service station, etc. This database falls within a category of information EDR classifies as "High Risk Historical Records", or HRHR. EDR's HRHR effort presents unique and sometimes proprietary data about past sites and operations that typically create environmental concerns, but may not show up in current government records searches.

Date of Government Version: N/A Source: EDR, Inc.
Date Data Arrived at EDR: N/A Telephone: N/A
Date Made Active in Reports: N/A Last EDR Contact: N/A

Number of Days to Update: N/A Next Scheduled EDR Contact: N/A

Data Release Frequency: Varies

EDR US Hist Cleaners: EDR Exclusive Historic Dry Cleaners

EDR has searched selected national collections of business directories and has collected listings of potential dry cleaner sites that were available to EDR researchers. EDR's review was limited to those categories of sources that might, in EDR's opinion, include dry cleaning establishments. The categories reviewed included, but were not limited to dry cleaners, cleaners, laundry, laundromat, cleaning/laundry, wash & dry etc. This database falls within a category of information EDR classifies as "High Risk Historical Records", or HRHR. EDR's HRHR effort presents unique and sometimes proprietary data about past sites and operations that typically create environmental concerns, but may not show up in current government records searches.

Date of Government Version: N/A
Date Data Arrived at EDR: N/A
Date Made Active in Reports: N/A
Number of Days to Update: N/A
Source: EDR, Inc.
Telephone: N/A
Last EDR Contact: N/A
Next Scheduled EDR C

Next Scheduled EDR Contact: N/A Data Release Frequency: Varies

EDR RECOVERED GOVERNMENT ARCHIVES

Exclusive Recovered Govt. Archives

RGA HWS: Recovered Government Archive State Hazardous Waste Facilities List

The EDR Recovered Government Archive State Hazardous Waste database provides a list of SHWS incidents derived from historical databases and includes many records that no longer appear in current government lists. Compiled from Records formerly available from the Department of Environmental Protection in Georgia.

Date of Government Version: N/A
Date Data Arrived at EDR: 07/01/2013
Date Made Active in Reports: 12/24/2013

Number of Days to Update: 176

Source: Department of Environmental Protection

Telephone: N/A

Last EDR Contact: 06/01/2012 Next Scheduled EDR Contact: N/A Data Release Frequency: Varies

RGA LUST: Recovered Government Archive Leaking Underground Storage Tank

The EDR Recovered Government Archive Leaking Underground Storage Tank database provides a list of LUST incidents derived from historical databases and includes many records that no longer appear in current government lists.

Compiled from Records formerly available from the Environmental Protection Division in Georgia.

Date of Government Version: N/A
Date Data Arrived at EDR: 07/01/2013
Date Made Active in Reports: 12/24/2013

Number of Days to Update: 176

Source: Environmental Protection Division

Telephone: N/A

Last EDR Contact: 06/01/2012 Next Scheduled EDR Contact: N/A Data Release Frequency: Varies

RGA LF: Recovered Government Archive Solid Waste Facilities List

The EDR Recovered Government Archive Landfill database provides a list of landfills derived from historical databases and includes many records that no longer appear in current government lists. Compiled from Records formerly available from the Department of Natural Resources in Georgia.

Date of Government Version: N/A
Date Data Arrived at EDR: 07/01/2013
Date Made Active in Reports: 01/13/2014

Number of Days to Update: 196

Source: Department of Natural Resources

Telephone: N/A

Last EDR Contact: 06/01/2012 Next Scheduled EDR Contact: N/A Data Release Frequency: Varies

OTHER DATABASE(S)

Depending on the geographic area covered by this report, the data provided in these specialty databases may or may not be complete. For example, the existence of wetlands information data in a specific report does not mean that all wetlands in the area covered by the report are included. Moreover, the absence of any reported wetlands information does not necessarily mean that wetlands do not exist in the area covered by the report.

CT MANIFEST: Hazardous Waste Manifest Data

Facility and manifest data. Manifest is a document that lists and tracks hazardous waste from the generator through transporters to a tsd facility.

Date of Government Version: 07/30/2013 Date Data Arrived at EDR: 08/19/2013 Date Made Active in Reports: 10/03/2013

Number of Days to Update: 45

Source: Department of Energy & Environmental Protection

Telephone: 860-424-3375 Last EDR Contact: 05/18/2015

Next Scheduled EDR Contact: 08/31/2015 Data Release Frequency: No Update Planned

Source: Department of Environmental Protection

NJ MANIFEST: Manifest Information

Hazardous waste manifest information.

Date of Government Version: 12/31/2012 Date Data Arrived at EDR: 04/29/2015 Date Made Active in Reports: 05/29/2015

Number of Days to Update: 30

:9/2015 La

Last EDR Contact: 07/13/2015

Next Scheduled EDR Contact: 10/28/2015 Data Release Frequency: Annually

NY MANIFEST: Facility and Manifest Data

Manifest is a document that lists and tracks hazardous waste from the generator through transporters to a TSD facility.

Telephone: N/A

Date of Government Version: 05/01/2015 Date Data Arrived at EDR: 05/06/2015 Date Made Active in Reports: 05/20/2015

Number of Days to Update: 14

Source: Department of Environmental Conservation

Telephone: 518-402-8651 Last EDR Contact: 05/06/2015

Next Scheduled EDR Contact: 08/17/2015 Data Release Frequency: Annually

PA MANIFEST: Manifest Information
Hazardous waste manifest information.

Date of Government Version: 12/31/2013 Date Data Arrived at EDR: 07/21/2014 Date Made Active in Reports: 08/25/2014

Number of Days to Update: 35

Source: Department of Environmental Protection

Telephone: 717-783-8990 Last EDR Contact: 04/16/2015

Next Scheduled EDR Contact: 08/03/2015 Data Release Frequency: Annually

RI MANIFEST: Manifest information Hazardous waste manifest information

> Date of Government Version: 12/31/2013 Date Data Arrived at EDR: 06/19/2015 Date Made Active in Reports: 07/15/2015

Number of Days to Update: 26

Source: Department of Environmental Management

Telephone: 401-222-2797 Last EDR Contact: 05/26/2015

Next Scheduled EDR Contact: 09/07/2015 Data Release Frequency: Annually

WI MANIFEST: Manifest Information
Hazardous waste manifest information.

Date of Government Version: 12/31/2014 Date Data Arrived at EDR: 03/19/2015 Date Made Active in Reports: 04/07/2015

Number of Days to Update: 19

Source: Department of Natural Resources

Telephone: N/A

Last EDR Contact: 06/11/2015

Next Scheduled EDR Contact: 09/28/2015 Data Release Frequency: Annually

Oil/Gas Pipelines

Source: PennWell Corporation Telephone: 281-546-1505

Petroleum Bundle (Crude Oil, Refined Products, Petrochemicals, Gas Liquids (LPG/NGL), and Specialty Gases (Miscellaneous)) N = Natural Gas Bundle (Natural Gas, Gas Liquids (LPG/NGL), and Specialty Gases (Miscellaneous)). This map includes information copyrighted by PennWell Corporation. This information is provided on a best effort basis and PennWell Corporation does not guarantee its accuracy nor warrant its fitness for any particular purpose. Such information has been reprinted with the permission of PennWell.

Electric Power Transmission Line Data Source: PennWell Corporation

Telephone: 800-823-6277

This map includes information copyrighted by PennWell Corporation. This information is provided on a best effort basis and PennWell Corporation does not guarantee its accuracy nor warrant its fitness for any particular purpose. Such information has been reprinted with the permission of PennWell.

Sensitive Receptors: There are individuals deemed sensitive receptors due to their fragile immune systems and special sensitivity to environmental discharges. These sensitive receptors typically include the elderly, the sick, and children. While the location of all sensitive receptors cannot be determined, EDR indicates those buildings and facilities - schools, daycares, hospitals, medical centers, and nursing homes - where individuals who are sensitive receptors are likely to be located.

AHA Hospitals:

Source: American Hospital Association, Inc.

Telephone: 312-280-5991

The database includes a listing of hospitals based on the American Hospital Association's annual survey of hospitals.

Medical Centers: Provider of Services Listing

Source: Centers for Medicare & Medicaid Services

Telephone: 410-786-3000

A listing of hospitals with Medicare provider number, produced by Centers of Medicare & Medicaid Services,

a federal agency within the U.S. Department of Health and Human Services.

Nursing Homes

Source: National Institutes of Health

Telephone: 301-594-6248

Information on Medicare and Medicaid certified nursing homes in the United States.

Public Schools

Source: National Center for Education Statistics

Telephone: 202-502-7300

The National Center for Education Statistics' primary database on elementary

and secondary public education in the United States. It is a comprehensive, annual, national statistical database of all public elementary and secondary schools and school districts, which contains data that are

comparable across all states.

Private Schools

Source: National Center for Education Statistics

Telephone: 202-502-7300

The National Center for Education Statistics' primary database on private school locations in the United States.

Daycare Centers: Child Care Centers

Source: Department of Human Resources

Telephone: 404-651-5562

Flood Zone Data: This data, available in select counties across the country, was obtained by EDR in 2003 & 2011 from the Federal Emergency Management Agency (FEMA). Data depicts 100-year and 500-year flood zones as defined by FEMA.

NWI: National Wetlands Inventory. This data, available in select counties across the country, was obtained by EDR in 2002, 2005 and 2010 from the U.S. Fish and Wildlife Service.

Current USGS 7.5 Minute Topographic Map Source: U.S. Geological Survey

STREET AND ADDRESS INFORMATION

© 2010 Tele Atlas North America, Inc. All rights reserved. This material is proprietary and the subject of copyright protection and other intellectual property rights owned by or licensed to Tele Atlas North America, Inc. The use of this material is subject to the terms of a license agreement. You will be held liable for any unauthorized copying or disclosure of this material.

GEOCHECK®-PHYSICAL SETTING SOURCE ADDENDUM

TARGET PROPERTY ADDRESS

NEW USGS TOPO GA BRADY AVE NW ATLANTA, GA 30318

TARGET PROPERTY COORDINATES

Latitude (North): 33.7819 - 33° 46' 54.84" Longitude (West): 84.4134 - 84° 24' 48.24"

Universal Tranverse Mercator: Zone 16 UTM X (Meters): 739512.3 UTM Y (Meters): 3740787.5

Elevation: 979 ft. above sea level

USGS TOPOGRAPHIC MAP

Target Property Map: 6046932 NORTHWEST ATLANTA, GA

Version Date: 2014

EDR's GeoCheck Physical Setting Source Addendum is provided to assist the environmental professional in forming an opinion about the impact of potential contaminant migration.

Assessment of the impact of contaminant migration generally has two principal investigative components:

- 1. Groundwater flow direction, and
- 2. Groundwater flow velocity.

Groundwater flow direction may be impacted by surface topography, hydrology, hydrogeology, characteristics of the soil, and nearby wells. Groundwater flow velocity is generally impacted by the nature of the geologic strata.

GROUNDWATER FLOW DIRECTION INFORMATION

Groundwater flow direction for a particular site is best determined by a qualified environmental professional using site-specific well data. If such data is not reasonably ascertainable, it may be necessary to rely on other sources of information, such as surface topographic information, hydrologic information, hydrogeologic data collected on nearby properties, and regional groundwater flow information (from deep aquifers).

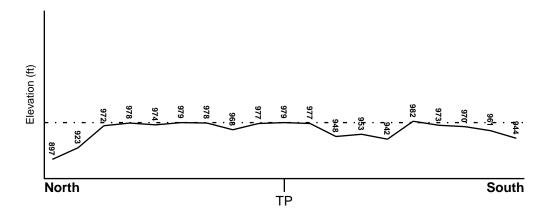
TOPOGRAPHIC INFORMATION

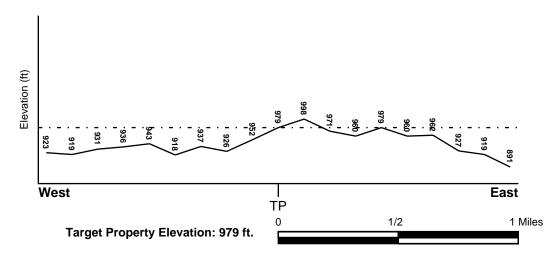
Surface topography may be indicative of the direction of surficial groundwater flow. This information can be used to assist the environmental professional in forming an opinion about the impact of nearby contaminated properties or, should contamination exist on the target property, what downgradient sites might be impacted.

TARGET PROPERTY TOPOGRAPHY

General Topographic Gradient: General WSW

SURROUNDING TOPOGRAPHY: ELEVATION PROFILES





Source: Topography has been determined from the USGS 7.5' Digital Elevation Model and should be evaluated on a relative (not an absolute) basis. Relative elevation information between sites of close proximity should be field verified.

HYDROLOGIC INFORMATION

Surface water can act as a hydrologic barrier to groundwater flow. Such hydrologic information can be used to assist the environmental professional in forming an opinion about the impact of nearby contaminated properties or, should contamination exist on the target property, what downgradient sites might be impacted.

Refer to the Physical Setting Source Map following this summary for hydrologic information (major waterways and bodies of water).

FEMA FLOOD ZONE

FEMA Flood Electronic Data

Target Property County FULTON, GA

YES - refer to the Overview Map and Detail Map

Flood Plain Panel at Target Property:

13121C - FEMA DFIRM Flood data

Additional Panels in search area:

Not Reported

NATIONAL WETLAND INVENTORY

NWI Electronic

NWI Quad at Target Property

Data Coverage

NORTHWEST ATLANTA

YES - refer to the Overview Map and Detail Map

HYDROGEOLOGIC INFORMATION

Hydrogeologic information obtained by installation of wells on a specific site can often be an indicator of groundwater flow direction in the immediate area. Such hydrogeologic information can be used to assist the environmental professional in forming an opinion about the impact of nearby contaminated properties or, should contamination exist on the target property, what downgradient sites might be impacted.

AQUIFLOW®

Search Radius: 1.000 Mile.

EDR has developed the AQUIFLOW Information System to provide data on the general direction of groundwater flow at specific points. EDR has reviewed reports submitted by environmental professionals to regulatory authorities at select sites and has extracted the date of the report, groundwater flow direction as determined hydrogeologically, and the depth to water table.

MAP ID	LOCATION FROM TP	GENERAL DIRECTION GROUNDWATER FLOW
1	0 - 1/8 Mile NNE	S
4	1/4 - 1/2 Mile ESE	NW
5	1/4 - 1/2 Mile South	WNW
6	1/4 - 1/2 Mile SSW	W
B7	1/4 - 1/2 Mile NE	SE
12	1/2 - 1 Mile NNW	W
B13	1/2 - 1 Mile NE	NNW
22	1/2 - 1 Mile NW	NW
G26	1/2 - 1 Mile SSE	S
G27	1/2 - 1 Mile SE	S
30	1/2 - 1 Mile NNE	NNW
31	1/2 - 1 Mile NNE	NNW

For additional site information, refer to Physical Setting Source Map Findings.

GROUNDWATER FLOW VELOCITY INFORMATION

Groundwater flow velocity information for a particular site is best determined by a qualified environmental professional using site specific geologic and soil strata data. If such data are not reasonably ascertainable, it may be necessary to rely on other sources of information, including geologic age identification, rock stratigraphic unit and soil characteristics data collected on nearby properties and regional soil information. In general, contaminant plumes move more quickly through sandy-gravelly types of soils than silty-clayey types of soils.

GEOLOGIC INFORMATION IN GENERAL AREA OF TARGET PROPERTY

Geologic information can be used by the environmental professional in forming an opinion about the relative speed at which contaminant migration may be occurring.

ROCK STRATIGRAPHIC UNIT

GEOLOGIC AGE IDENTIFICATION

Era: Paleozoic Category: Metamorphic Rocks

System: Mississippian Series: migmatite

Code: mm3 (decoded above as Era, System & Series)

Geologic Age and Rock Stratigraphic Unit Source: P.G. Schruben, R.E. Arndt and W.J. Bawiec, Geology of the Conterminous U.S. at 1:2,500,000 Scale - a digital representation of the 1974 P.B. King and H.M. Beikman Map, USGS Digital Data Series DDS - 11 (1994).

DOMINANT SOIL COMPOSITION IN GENERAL AREA OF TARGET PROPERTY

The U.S. Department of Agriculture's (USDA) Soil Conservation Service (SCS) leads the National Cooperative Soil Survey (NCSS) and is responsible for collecting, storing, maintaining and distributing soil survey information for privately owned lands in the United States. A soil map in a soil survey is a representation of soil patterns in a landscape. Soil maps for STATSGO are compiled by generalizing more detailed (SSURGO) soil survey maps. The following information is based on Soil Conservation Service STATSGO data.

Soil Component Name: URBAN LAND

Soil Surface Texture: variable

Hydrologic Group: Not reported

Soil Drainage Class: Not reported

Hydric Status: Soil does not meet the requirements for a hydric soil.

Corrosion Potential - Uncoated Steel: Not Reported

Depth to Bedrock Min: > 10 inches

Depth to Bedrock Max: > 10 inches

Soil Layer Information							
	Bou	ndary		Classification			
Layer	Upper	Lower	Soil Texture Class	AASHTO Group	Unified Soil	Permeability Rate (in/hr)	Soil Reaction (pH)
1	0 inches	6 inches	variable	Not reported	Not reported	Max: 0.00 Min: 0.00	Max: 0.00 Min: 0.00

OTHER SOIL TYPES IN AREA

Based on Soil Conservation Service STATSGO data, the following additional subordinant soil types may appear within the general area of target property.

Soil Surface Textures: No Other Soil Types

Surficial Soil Types: No Other Soil Types

Shallow Soil Types: sandy clay

Deeper Soil Types: No Other Soil Types

LOCAL / REGIONAL WATER AGENCY RECORDS

EDR Local/Regional Water Agency records provide water well information to assist the environmental professional in assessing sources that may impact ground water flow direction, and in forming an opinion about the impact of contaminant migration on nearby drinking water wells.

WELL SEARCH DISTANCE INFORMATION

DATABASE SEARCH DISTANCE (miles)

Federal USGS 1.000

Federal FRDS PWS Nearest PWS within 1 mile

State Database 1.000

FEDERAL USGS WELL INFORMATION

MAP ID	WELL ID	LOCATION FROM TP	
A2	USGS40000265090	1/8 - 1/4 Mile ESE	
B8	USGS40000264976	1/4 - 1/2 Mile NE	
C11	USGS40000264982	1/2 - 1 Mile NE	
C14	USGS40000264983	1/2 - 1 Mile NE	
D17	USGS40000264973	1/2 - 1 Mile ENE	
C19	USGS40000264985	1/2 - 1 Mile NE	
E20	USGS40000264988	1/2 - 1 Mile NE	
F24	USGS40000264944	1/2 - 1 Mile WSW	

FEDERAL USGS WELL INFORMATION

MAP ID WELL ID FROM TP

F29 USGS40000264949 1/2 - 1 Mile WSW

FEDERAL FRDS PUBLIC WATER SUPPLY SYSTEM INFORMATION

 MAP ID
 WELL ID
 FROM TP

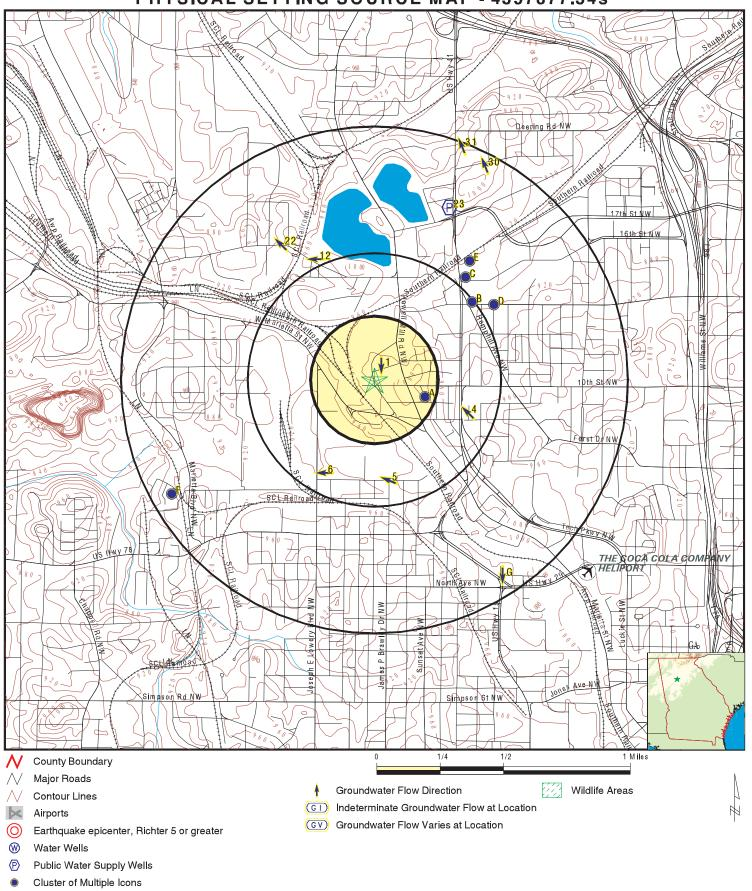
 23
 GA1570036
 1/2 - 1 Mile NNE

Note: PWS System location is not always the same as well location.

STATE DATABASE WELL INFORMATION

WELL ID	LOCATION FROM TP
000004657	1/8 - 1/4 Mile ESE
000004644	1/4 - 1/2 Mile NE
000004645	1/2 - 1 Mile NE
000004646	1/2 - 1 Mile NE
000004643	1/2 - 1 Mile ENE
000004647	1/2 - 1 Mile NE
000004649	1/2 - 1 Mile NE
000004641	1/2 - 1 Mile WSW
000004642	1/2 - 1 Mile WSW
	000004657 0000004644 0000004645 0000004646 0000004643 0000004647 0000004649

PHYSICAL SETTING SOURCE MAP - 4357877.34s



SITE NAME: New USGS Topo GA ADDRESS: Brady Ave NW

Atlanta GA 30318 LAT/LONG: 33.7819 / 84.4134 CLIENT: EDR Test CONTACT: Thomas Valentine

INQUIRY #: 4357877.34s DATE: July 20, 2015 9:01 am

Map ID Direction Distance

Elevation Database EDR ID Number

 1
 Site ID:
 9-000481

 NNE
 Groundwater Flow:
 S

0 - 1/8 Mile
Higher

Shallow Water Depth:
Deep Water Depth: 21.07

Average Water Depth: Not Reported Date: 08/1995

A2 ESE FED USGS USGS40000265090

1/8 - 1/4 Mile Higher

Org. Identifier: USGS-GA

Formal name: USGS Georgia Water Science Center

Monloc Identifier: USGS-334929084274501

Monloc name: 10EE34 Monloc type: Well

Monloc desc: SONOCO PRODUCTS

Huc code: 03130001 Drainagearea value: Not Reported Drainagearea Units: Not Reported Contrib drainagearea: Not Reported Contrib drainagearea units: Not Reported Latitude: 33.7809392 Longitude: -84.4099277 Sourcemap scale: 24000 Horiz Acc measure: Horiz Acc measure units: seconds

Horiz Collection method: Interpolated from map

Horiz coord refsys: NAD83 Vert measure val: 780.00 Vert measure units: feet Vertacc measure val: 010

Vert accmeasure units: feet

Vertcollection method: Interpolated from topographic map

Vert coord refsys: NGVD29 Countrycode: US

Aquifername: Not Reported Formation type: Not Reported Aquifer type: Not Reported

Construction date: 19660101 Welldepth: 800 Welldepth units: ft Wellholedepth: 800

Wellholedepth units: ft

Ground-water levels, Number of Measurements: 0

A3 ESE GA WELLS 0000004657

ESE 1/8 - 1/4 Mile Higher

Well #: 10EE34 County FIPS: 121

Remarks: SONOCO PRODUCTS

Latitude: 334651 Longitude: 0842436 780.00 Altitude: Depth: 800 Diameter of Casing: Depth to bottom of Casing: 41.00 6.00 Discharge: Casing Material: Steel 16.00 Open hole Date Built: 196601 Type of Openings:

Depth to top of this open interval: 41.00
Depth to bottom of this open interval: 800.00

Primary Use: Commercial Aquifer: Not Reported

AQUIFLOW

19031

Map ID Direction Distance

Elevation Database EDR ID Number

ESE 1/4 - 1/2 Mile Lower

 Site ID:
 0-601139

 Groundwater Flow:
 NW

 Shallow Water Depth:
 20.00

 Deep Water Depth:
 22.45

Average Water Depth: Not Reported Date: 09/26/1994

South 1/4 - 1/2 Mile Lower
 Site ID:
 9000127

 Groundwater Flow:
 WNW

 Shallow Water Depth:
 7

 Deep Water Depth:
 11

Average Water Depth: Not Reported Date: 9/1992

SSW 1/4 - 1/2 Mile Lower Site ID: 0600319
Groundwater Flow: W
Shallow Water Depth: Not Repo

Shallow Water Depth: Not Reported Deep Water Depth: Not Reported Average Water Depth: Not Reported Date: Not Reported 6/1994

B7 NE 1/4 - 1/2 Mile Lower Site ID: 9-000633
Groundwater Flow: SE
Shallow Water Depth: 4.2

Deep Water Depth: Not Reported Average Water Depth: Not Reported Date: 9/1998

B8 NE 1/4 - 1/2 Mile Lower

Org. Identifier: USGS-GA

Formal name: USGS Georgia Water Science Center

Monloc Identifier: USGS-334711084242601

Monloc name: 10EE41 Monloc type: Well

Monloc desc: INSTITUTE OF PAPER SCIENC

03130001 Drainagearea value: Not Reported Huc code: Not Reported Not Reported Drainagearea Units: Contrib drainagearea: 33.7864946 Contrib drainagearea units: Not Reported Latitude: Longitude: -84.4071499 Sourcemap scale: 24000 5 Horiz Acc measure: Horiz Acc measure units: seconds

Horiz Collection method: Interpolated from map

Horiz coord refsys: NAD83 Vert measure val: 905
Vert measure units: feet Vertacc measure val: 5

Vert accmeasure units: feet

Vertcollection method: Interpolated from topographic map

Vert coord refsys: NGVD29 Countrycode: US

Aquifername: Not Reported Formation type: Not Reported

AQUIFLOW

AQUIFLOW

AQUIFLOW

AQUIFLOW

FED USGS

19020

23066

23091

26267

USGS40000264976

Aquifer type: Not Reported

Construction date: Not Reported Welldepth: 14.2 Welldepth units: ft Wellholedepth: 14.2

Wellholedepth units: ft

Ground-water levels, Number of Measurements: 1

Feet below Feet to Date Surface Sealevel

1995-05-16 7.35

GA WELLS 0000004644

1/4 - 1/2 Mile

Lower

Well #: 10EE41 County FIPS: 121

INSTITUTE OF PAPER SCIENC Remarks:

0842426 Latitude: 334711 Longitude: Altitude: 905 Depth: 14.2 Depth to bottom of Casing: Not Reported Diameter of Casing:

Casing Material: PVC, fiberglass, other plastic Discharge: Not Reported Type of Openings: Not Reported Date Built: Not Reported

Depth to top of this open interval: Not Reported Depth to bottom of this open interval: Not Reported

Primary Use: Unused Aquifer: Not Reported

C10 **GA WELLS** 0000004645

1/2 - 1 Mile Lower

> 10EE44 County FIPS: Well # 121

Remarks: INSTITUTE OF PAPER SCIENC

Latitude: 334714 Longitude: 0842427 Depth: Altitude: 915 18.2 Diameter of Casing: Depth to bottom of Casing: Not Reported

Casing Material: PVC, fiberglass, other plastic Discharge: Not Reported Type of Openings: Not Reported Date Built: Not Reported

Depth to top of this open interval: Not Reported Depth to bottom of this open interval: Not Reported

Primary Use: Unused Aquifer: Not Reported

C11 **FED USGS** USGS40000264982

1/2 - 1 Mile Lower

> Org. Identifier: **USGS-GA**

USGS Georgia Water Science Center Formal name:

Monloc Identifier: USGS-334714084242701

10EE44 Monloc name: Monloc type: Well

Monloc desc: INSTITUTE OF PAPER SCIENC

Huc code: 03130001 Drainagearea value: Not Reported Drainagearea Units: Not Reported Contrib drainagearea: Not Reported Contrib drainagearea units: Not Reported Latitude: 33.7873279 Longitude: -84.4074276 Sourcemap scale: 24000

Horiz Acc measure: 5 Horiz Acc measure units: seconds

Horiz Collection method: Interpolated from map

Horiz coord refsys: NAD83 Vert measure val: 915 Vert measure units: feet Vertacc measure val: 5

Vert accmeasure units: feet

Vertcollection method: Interpolated from topographic map

Vert coord refsys: NGVD29 Countrycode: US

Aquifername: Not Reported
Formation type: Not Reported
Aquifer type: Not Reported
Construction data: Not Reported

Construction date: Not Reported Welldepth: 18.2 Welldepth units: ft Wellholedepth: 18.2

Wellholedepth units: ft

Ground-water levels, Number of Measurements: 1

Feet below Feet to
Date Surface Sealevel

1995-05-16 5.65

 12
 Site ID:
 9060637

 NNW
 Groundwater Flow:
 W

 AQUIFLOW
 23082

1/2 - 1 Mile
Lower
Shallow Water Depth: 28

Deep Water Depth: Not Reported Average Water Depth: Not Reported Date: 9/13/1996

B13 Site ID: 0-601179

NE Groundwater Flow: NNW

1/2 - 1 Mile Shall and Market Plants

0.07

Shallow Water Depth: 6.67
Deep Water Depth: 9.39

Average Water Depth: Not Reported
Date: 9/1992

C14
NE FED USGS USGS40000264983

1/2 - 1 Mile Lower

Lower

Org. Identifier: USGS-GA

Formal name: USGS Georgia Water Science Center

Monloc Identifier: USGS-334715084242501

Monloc name: 10EE43 Monloc type: Well

Monloc desc: INSTITUTE OF PAPER SCIENC

Huc code: 03130001 Drainagearea value: Not Reported Drainagearea Units: Not Reported Contrib drainagearea: Not Reported Contrib drainagearea units: Not Reported Latitude: 33.7876056 -84.406872 Longitude: Sourcemap scale: 24000 Horiz Acc measure: 5 Horiz Acc measure units: seconds

Horiz Collection method: Interpolated from map

Horiz coord refsys: NAD83 Vert measure val: 910
Vert measure units: feet Vertacc measure val: 5

Vert accmeasure units: feet

Vertcollection method: Interpolated from topographic map

Vert coord refsys: NGVD29 Countrycode: US

Aquifername: Not Reported Formation type: Not Reported

AQUIFLOW

26316

Aquifer type: Not Reported

Construction date: Not Reported Welldepth: 14.8 Welldepth units: ft Wellholedepth: 14.8

Wellholedepth units: ft

Ground-water levels, Number of Measurements: 1

Feet below Feet to Date Surface Sealevel

1995-05-16 8.41

C15
NE GA WELLS 0000004646

1/2 - 1 Mile Lower

Well #: 10EE43 County FIPS: 121

Remarks: INSTITUTE OF PAPER SCIENC

Latitude:334715Longitude:0842425Altitude:910Depth:14.8Depth to bottom of Casing:Not ReportedDiameter of Casing:2

Casing Material: PVC, fiberglass, other plastic Discharge: Not Reported Type of Openings: Not Reported Date Built: Not Reported

Depth to top of this open interval:

Not Reported
Depth to bottom of this open interval:

Not Reported

Primary Use: Unused Aquifer: Not Reported

D16 ENE GA WELLS 0000004643

1/2 - 1 Mile Lower

Well #: 10EE38 County FIPS: 121

Remarks: INSTITUTE OF PAPER SCIENC

Latitude:334710Longitude:0842419Altitude:910Depth:24Depth to bottom of Casing:Not ReportedDiameter of Casing:2

Casing Material: PVC, fiberglass, other plastic Discharge: Not Reported Type of Openings: Not Reported Date Built: Not Reported

Depth to top of this open interval:

Not Reported
Depth to bottom of this open interval:

Not Reported

Primary Use: Unused

Aquifer: ENOZOIC QUARTERNARY - QUATERNARY SAPROLITE

D17
ENE FED USGS USGS40000264973

ENE 1/2 - 1 Mile Lower

Org. Identifier: USGS-GA

Formal name: USGS Georgia Water Science Center

Monloc Identifier: USGS-334710084241901

Monloc name: 10EE38 Monloc type: Well

Monloc desc: INSTITUTE OF PAPER SCIENC

Huc code:03130001Drainagearea value:Not ReportedDrainagearea Units:Not ReportedContrib drainagearea:Not ReportedContrib drainagearea units:Not ReportedLatitude:33.7862168Longitude:-84.4052053Sourcemap scale:24000

Horiz Acc measure: 5 Horiz Acc measure units: seconds

Horiz Collection method: Interpolated from map

Horiz coord refsys: NAD83 Vert measure val: 910
Vert measure units: feet Vertacc measure val: 5

Vert accmeasure units: feet

Vertcollection method: Interpolated from topographic map

Vert coord refsys: NGVD29 Countrycode: US

Aquifername: Piedmont and Blue Ridge crystalline-rock aquifers

Formation type: Saprolite

Aquifer type: Unconfined single aquifer

Construction date: Not Reported Welldepth: 24
Welldepth units: ft Wellholedepth: 24

Wellholedepth units: ft

Ground-water levels, Number of Measurements: 2

Feet below Feet to Feet below Feet to
Date Surface Sealevel Date Surface Sealevel

1995-07-13 18.91 1995-05-16 14.64

C18
NE
GA WELLS
0000004647

1/2 - 1 Mile Lower

Well #: 10EE42 County FIPS: 121

Remarks: INSTITUTE OF PAPER SCIENC

Latitude:334718Longitude:0842426Altitude:915Depth:19Depth to bottom of Casing:Not ReportedDiameter of Casing:2

Casing Material: PVC, fiberglass, other plastic Discharge: Not Reported Type of Openings: Not Reported Date Built: Not Reported

Depth to top of this open interval:

Depth to bottom of this open interval:

Not Reported

Not Reported

Primary Use: Unused Aquifer: Not Reported

C19
NE FED USGS USGS40000264985

1/2 - 1 Mile Lower

Org. Identifier: USGS-GA

Formal name: USGS Georgia Water Science Center

Monloc Identifier: USGS-334718084242601

Monloc name: 10EE42 Monloc type: Well

Monloc desc: INSTITUTE OF PAPER SCIENC

Huc code: 03130001 Drainagearea value: Not Reported Drainagearea Units: Not Reported Contrib drainagearea: Not Reported Contrib drainagearea units: Not Reported Latitude: 33.788439 Longitude: -84.4071499 Sourcemap scale: 24000 Horiz Acc measure units: Horiz Acc measure: 5 seconds

Horiz Collection method: Interpolated from map

Horiz coord refsys: NAD83 Vert measure val: 915 Vert measure units: feet Vertacc measure val: 5

Vert accmeasure units: feet

Vertcollection method: Interpolated from topographic map

Vert coord refsys: NGVD29 Countrycode: US

Aquifername: Not Reported Formation type: Not Reported

Aquifer type: Not Reported

Construction date: Not Reported Welldepth: 19 Welldepth units: ft Wellholedepth: 19

Wellholedepth units: ft

Ground-water levels, Number of Measurements: 1

Feet below Feet to
Date Surface Sealevel

1995-05-16 8.75

1/2 - 1 Mile Lower

Org. Identifier: USGS-GA

Formal name: USGS Georgia Water Science Center

Monloc Identifier: USGS-334719084242501

Monloc name: 10EE47 Monloc type: Well

Monloc desc: ATLANTA STEEL

Huc code: 03130001 Drainagearea value: Not Reported Drainagearea Units: Not Reported Contrib drainagearea: Not Reported Contrib drainagearea units: Not Reported Latitude: 33.7887167 Longitude: -84.406872 Sourcemap scale: 24000 Horiz Acc measure: Horiz Acc measure units: seconds

Horiz Collection method: Interpolated from map

Horiz coord refsys: NAD83 Vert measure val: 915.20 Vert measure units: feet Vertacc measure val: 10

Vert accmeasure units: feet

Vertcollection method: Interpolated from topographic map

Vert coord refsys: NGVD29 Countrycode: US

Aquifername: Not Reported
Formation type: Not Reported
Aquifer type: Not Reported

Construction date: 19880128 Welldepth: 21.5 Welldepth units: ft Wellholedepth: 21.5

Wellholedepth units: ft

Ground-water levels, Number of Measurements: 1

Feet below Feet to
Date Surface Sealevel

1988-06-01 11.29

1/2 - 1 Mile Lower

Well #: 10EE47 County FIPS: 121

Remarks: ATLANTA STEEL

Latitude:334719Longitude:0842425Altitude:915.20Depth:21.50Depth to bottom of Casing:Not ReportedDiameter of Casing:4

Casing Material: PVC, fiberglass, other plastic Discharge: Not Reported Type of Openings: Not Reported Date Built: 19880128

Depth to top of this open interval:

Depth to bottom of this open interval:

Not Reported

Not Reported

Primary Use: Not Reported Aquifer: Not Reported

Map ID Direction Distance

Elevation Database EDR ID Number

22 NW 1/2 - 1 Mile Lower Site ID: 0-600261
Groundwater Flow: NW
Shallow Water Depth: 7.23

Deep Water Depth: 7.23

Average Water Depth: Not Reported Date: 01/26/1998

23 NNE FRDS PWS GA1570036

1/2 - 1 Mile Higher

Epa region: 04 State: GA

Pwsid: GA1570036 Pwsname: 53 TRUCK STOP

City served:Not ReportedState served:GAZip served:Not ReportedFips county:13121Status:ClosedPop srvd:75

Pwssvcconn:4Source:GroundwaterPws type:TNCWSOwner:unknown

Contact: 53 TRUCK STOP

Contactor gname: Not Reported

Contact phone: Not Reported Contact address1: Not Reported Contact address2: POST OFFICE BOX 6 Contact city: HOSCHTON Contact state: GA Contact zip: Not Reported

Activity code:

Location Information:

Name: 53 TRUCK STOP

Pwstypcd: TNCWS Primsrccd: GW

Popserved: 75

Add1: Not Reported

Add2: POST OFFICE BOX 6

City: HOSCHTON State: GA

Zip:Not ReportedPhone:Not ReportedCityserv:Not ReportedCntyserv:Not ReportedStateserv:GAZipserv:Not Reported

PWS ID: GA1570036

Date Initiated: 7706 Date Deactivated: Not Reported

PWS Name: 53 TRUCK STOP

POST OFFICE BOX 6 HOSCHTON, GA

Addressee / Facility: Not Reported

Facility Latitude: 33 47 30 Facility Longitude: 084 24 30 Facility Latitude: 34 02 00 Facility Longitude: 083 36 00

City Served: HOSCHTON, GA.

Treatment Class: Untreated Population: 00000075

Violations information not reported.

AQUIFLOW

19025

Map ID Direction Distance

Elevation Database EDR ID Number

F24
WSW
FED USGS USGS40000264944
1/2 - 1 Mile

Lower

Org. Identifier: USGS-GA

Formal name: USGS Georgia Water Science Center

Monloc Identifier: USGS-334630084253801

Monloc name: 10EE06 Monloc type: Well

Monloc desc: Not Reported

03130002 Drainagearea value: Not Reported Huc code: Contrib drainagearea: Not Reported Drainagearea Units: Not Reported 33.7759394 Contrib drainagearea units: Not Reported Latitude: Longitude: -84.4274284 Sourcemap scale: 24000 Horiz Acc measure: 5 Horiz Acc measure units: seconds

Horiz Collection method: Interpolated from map

Horiz coord refsys: NAD83 Vert measure val: 900.00 Vert measure units: feet Vertacc measure val: 010

Vert accmeasure units: feet

Vertcollection method: Interpolated from topographic map

Vert coord refsys: NGVD29 Countrycode: US

Aquifername: Piedmont and Blue Ridge crystalline-rock aquifers

Formation type: Crystalline Rocks Aquifer type: Not Reported

Construction date: 19670801 Welldepth: 550 Welldepth units: ft Wellholedepth: 550

Wellholedepth units: ft

Ground-water levels, Number of Measurements: 0

F25
WSW
GA WELLS 0000004641
1/2 - 1 Mile

1/2 - 1 M Lower

Well #: 10EE06 County FIPS: 121

Remarks: SEYDEL-WOOLEY & CO

Latitude: 334633 Longitude: 0842539 900.00 Altitude: Depth: 550 Depth to bottom of Casing: 12.00 Diameter of Casing: 8.00 Casing Material: Steel Discharge: 351.00 Type of Openings: Open hole Date Built: 196708

Depth to top of this open interval: 12.00
Depth to bottom of this open interval: 550.00

Primary Use: Commercial

Aquifer: PENNSYLVANIAN - CRYSTALLINE ROCK AQUIFER

 G26
 Site ID:
 0-600584

 SSE
 Groundwater Flow:
 S
 AQUIFLOW
 26322

SSE 1/2 - 1 Mile Lower Groundwater Flow: S Shallow Water Depth: 20

Deep Water Depth: Not Reported Average Water Depth: Not Reported Date: 6/6/1997

Map ID Direction Distance

Lower

EDR ID Number Elevation Database

G27 SE 1/2 - 1 Mile 9060021 Site ID: S

Groundwater Flow:

Shallow Water Depth: Not Reported Deep Water Depth: Not Reported Average Water Depth: 13.8 12/1991 Date:

wsw **GA WELLS** 0000004642

1/2 - 1 Mile Lower

> Well #: 10EE05 County FIPS: 121

SEYDEL-WOOLEY & CO Remarks:

0842538 Latitude: 334629 Longitude: Altitude: 910.00 Depth: 450 Depth to bottom of Casing: 27.00 Diameter of Casing: 8.00 Casing Material: Steel Discharge: 110.00 Type of Openings: Open hole Date Built: 1943

Depth to top of this open interval: 28.00 Depth to bottom of this open interval: 450.00

Primary Use: Commercial Aquifer: Not Reported

F29 wsw **FED USGS** USGS40000264949

1/2 - 1 Mile Lower

> USGS-GA Org. Identifier:

Formal name: USGS Georgia Water Science Center

Monloc Identifier: USGS-334631084253801

10EE05 Monloc name: Monloc type: Well Monloc desc: Not Reported

Huc code: 03130002 Drainagearea value: Not Reported Drainagearea Units: Not Reported Contrib drainagearea: Not Reported Contrib drainagearea units: Not Reported 33.7748283 Latitude: Longitude: -84.4271506 24000 Sourcemap scale: Horiz Acc measure: 5 Horiz Acc measure units: seconds

Horiz Collection method: Interpolated from map

Horiz coord refsys: NAD83 Vert measure val: 910.00 Vertacc measure val: 010 Vert measure units: feet

Vert accmeasure units: feet

Vertcollection method: Interpolated from topographic map

Vert coord refsys: NGVD29 Countrycode: US

Aquifername: Not Reported Not Reported Formation type: Aquifer type: Not Reported

19430101 Welldepth: 450 Construction date: Welldepth units: ft Wellholedepth: 450

Wellholedepth units: ft

Ground-water levels, Number of Measurements: 0

AQUIFLOW

26235

Map ID Direction Distance Elevation EDR ID Number Database 30 NNE 1/2 - 1 Mile Higher 0-600190 Site ID: **AQUIFLOW** Groundwater Flow: NNW 26297 Shallow Water Depth: 3.25 Deep Water Depth: 53.95 Average Water Depth: Not Reported Date: 8/26/1997 31 NNE Site ID: 9-060134 **AQUIFLOW** 18927 NNW Groundwater Flow: 1/2 - 1 Mile Shallow Water Depth: 15 Lower Deep Water Depth: 35 Average Water Depth: Not Reported 03/22/1995

Date:

AREA RADON INFORMATION

Federal EPA Radon Zone for FULTON County: 1

Note: Zone 1 indoor average level > 4 pCi/L.

: Zone 2 indoor average level >= 2 pCi/L and <= 4 pCi/L.

: Zone 3 indoor average level < 2 pCi/L.

Federal Area Radon Information for Zip Code: 30318

Number of sites tested: 4

Area	Average Activity	% <4 pCi/L	% 4-20 pCi/L	% >20 pCi/L
Living Area - 1st Floor	1.075 pCi/L	100%	0%	0%
Living Area - 2nd Floor Basement	Not Reported 1.600 pCi/L	Not Reported 100%	Not Reported 0%	Not Reported 0%

PHYSICAL SETTING SOURCE RECORDS SEARCHED

TOPOGRAPHIC INFORMATION

USGS 7.5' Digital Elevation Model (DEM)

Source: United States Geologic Survey

EDR acquired the USGS 7.5' Digital Elevation Model in 2002 and updated it in 2006. The 7.5 minute DEM corresponds to the USGS 1:24,000- and 1:25,000-scale topographic quadrangle maps. The DEM provides elevation data with consistent elevation units and projection.

Scanned Digital USGS 7.5' Topographic Map (DRG)

Source: United States Geologic Survey

A digital raster graphic (DRG) is a scanned image of a U.S. Geological Survey topographic map. The map images are made by scanning published paper maps on high-resolution scanners. The raster image is georeferenced and fit to the Universal Transverse Mercator (UTM) projection.

HYDROLOGIC INFORMATION

Flood Zone Data: This data, available in select counties across the country, was obtained by EDR in 2003 & 2011 from the Federal Emergency Management Agency (FEMA). Data depicts 100-year and 500-year flood zones as defined by FEMA.

NWI: National Wetlands Inventory. This data, available in select counties across the country, was obtained by EDR in 2002, 2005 and 2010 from the U.S. Fish and Wildlife Service.

HYDROGEOLOGIC INFORMATION

AQUIFLOW^R Information System

Source: EDR proprietary database of groundwater flow information

EDR has developed the AQUIFLOW Information System (AIS) to provide data on the general direction of groundwater flow at specific points. EDR has reviewed reports submitted to regulatory authorities at select sites and has extracted the date of the report, hydrogeologically determined groundwater flow direction and depth to water table information.

GEOLOGIC INFORMATION

Geologic Age and Rock Stratigraphic Unit

Source: P.G. Schruben, R.E. Arndt and W.J. Bawiec, Geology of the Conterminous U.S. at 1:2,500,000 Scale - A digital representation of the 1974 P.B. King and H.M. Beikman Map. USGS Digital Data Series DDS - 11 (1994).

STATSGO: State Soil Geographic Database

Source: Department of Agriculture, Natural Resources Conservation Services

The U.S. Department of Agriculture's (USDA) Natural Resources Conservation Service (NRCS) leads the national Conservation Soil Survey (NCSS) and is responsible for collecting, storing, maintaining and distributing soil survey information for privately owned lands in the United States. A soil map in a soil survey is a representation of soil patterns in a landscape. Soil maps for STATSGO are compiled by generalizing more detailed (SSURGO) soil survey maps.

SSURGO: Soil Survey Geographic Database

Source: Department of Agriculture, Natural Resources Conservation Services (NRCS)

Telephone: 800-672-5559

SSURGO is the most detailed level of mapping done by the Natural Resources Conservation Services, mapping scales generally range from 1:12,000 to 1:63,360. Field mapping methods using national standards are used to construct the soil maps in the Soil Survey Geographic (SSURGO) database. SSURGO digitizing duplicates the original soil survey maps. This level of mapping is designed for use by landowners, townships and county natural resource planning and management.

PHYSICAL SETTING SOURCE RECORDS SEARCHED

LOCAL / REGIONAL WATER AGENCY RECORDS

FEDERAL WATER WELLS

PWS: Public Water Systems

Source: EPA/Office of Drinking Water

Telephone: 202-564-3750

Public Water System data from the Federal Reporting Data System. A PWS is any water system which provides water to at least 25 people for at least 60 days annually. PWSs provide water from wells, rivers and other sources.

PWS ENF: Public Water Systems Violation and Enforcement Data

Source: EPA/Office of Drinking Water

Telephone: 202-564-3750

Violation and Enforcement data for Public Water Systems from the Safe Drinking Water Information System (SDWIS) after August 1995. Prior to August 1995, the data came from the Federal Reporting Data System (FRDS).

USGS Water Wells: USGS National Water Inventory System (NWIS)

This database contains descriptive information on sites where the USGS collects or has collected data on surface water and/or groundwater. The groundwater data includes information on wells, springs, and other sources of groundwater.

STATE RECORDS

Georgia Public Supply Wells

Source: Georgia Department of Community Affairs

Telephone: 404-894-0127

USGS Georgia Water Wells

Source: USGS, Georgia District Office

Telephone: 770-903-9100

DNR Managed Lands

Source: Department of Natural Resources

Telephone: 706-557-3032

This dataset provides 1:24,000-scale data depicting boundaries of land parcels making up the public lands managed by the Georgia Department of Natural Resources (GDNR). It includes polygon representations of State Parks, State Historic Parks, State Conservation Parks, State Historic Sites, Wildlife Management Areas, Public Fishing Areas, Fish Hatcheries, Natural Areas and other specially-designated areas. The data were collected and located by the Georgia Department of Natural Resources. Boundaries were digitized from survey plats or other information.

OTHER STATE DATABASE INFORMATION

RADON

Area Radon Information Source: USGS

Telephone: 703-356-4020

The National Radon Database has been developed by the U.S. Environmental Protection Agency

(USEPA) and is a compilation of the EPA/State Residential Radon Survey and the National Residential Radon Survey. The study covers the years 1986 - 1992. Where necessary data has been supplemented by information collected at private sources such as universities and research institutions.

EPA Radon Zones

Source: EPA

Telephone: 703-356-4020

Sections 307 & 309 of IRAA directed EPA to list and identify areas of U.S. with the potential for elevated indoor

radon levels.

OTHER

Airport Landing Facilities: Private and public use landing facilities

Source: Federal Aviation Administration, 800-457-6656

Epicenters: World earthquake epicenters, Richter 5 or greater

Source: Department of Commerce, National Oceanic and Atmospheric Administration

Earthquake Fault Lines: The fault lines displayed on EDR's Topographic map are digitized quaternary faultlines, prepared in 1975 by the United State Geological Survey

TC4357877.34s

Page PSGR-2

PHYSICAL SETTING SOURCE RECORDS SEARCHED

STREET AND ADDRESS INFORMATION

© 2010 Tele Atlas North America, Inc. All rights reserved. This material is proprietary and the subject of copyright protection and other intellectual property rights owned by or licensed to Tele Atlas North America, Inc. The use of this material is subject to the terms of a license agreement. You will be held liable for any unauthorized copying or disclosure of this material.